Prepared for:



FDOT District One 801 N. Broadway Ave. Bartow, Florida 33830-3809

US 41 at Bonita Beach Road PD&E Study

Financial Project Number: 444321-1-22-01

Utility Assessment Package

January 2024

PRELIMINARY

Prepared By:

Inwood Consulting Engineers 3000 Dovera Drive, Suite 200 Oviedo, Florida 32765 Phone: (407) 971-8850 Fax: (407) 971-8955 The environmental review, consultation, and other actions required by applicable federal environmental laws for this project are being, or have been, carried out by the Florida Department of Transportation (FDOT) pursuant to 23 U.S.C. §327 and a Memorandum of Understanding dated May 26, 2022, and executed by Federal Highway Administration and FDOT.

TABLE OF CONTENTS

PAGE

1.0	INTF	RODUCTION	3
	1.1	PURPOSE OF UTILITIES ASSESSMENT PACKAGE	3
	1.2	EXISTING ROADWAY FACILITIES	3
	1.3	PROPOSED ROADWAY IMPROVEMENTS	6
2.0	EXIS	TING UTILITIES	10
	2.1	UTILITY OWNERS/PROVIDERS AND LOCATIONS	11
3.0	UTIL	ITY MITIGATION AND COST	13

FIGURES

Figure 1 Project Location	. 4
Figure 2 Study Area	. 5
Figure 3 Partial Displaced Left Turn Alternative	. 7
Figure 4 US 41 Roadway Features	. 8

TABLES

Table 1 Summary of Utility Contact Information	10
Table 2 Existing Utilities and Estimated Relocation Cost	11

APPENDICES

Appendix 1	Utility Contact Letters
Appendix 2	Utility Responses
Appendix 3	PD&E Project Recommended Alternative Plan Sheets

1.0 INTRODUCTION

The US 41 at Bonita Beach Road Project Development and Environment (PD&E) Study evaluated capacity, safety, and multi-modal improvements at the US 41 and Bonita Beach Road intersection, in the City of Bonita Springs, Florida. The study area limits extend along US 41 from Foley Road to just south of the Imperial River bridge, a distance of approximately 0.9 miles. Additionally, the study area extends along Bonita Beach Road from Windsor Road to Spanish Wells Boulevard, a distance of approximately 0.8 miles. US 41 is a north-south principal arterial roadway running parallel to Interstate 75 (I-75) and facilitates movement of regional and local traffic (including truck traffic) along Florida's west coast. Bonita Beach Road is an east-west minor arterial roadway providing a connection to I-75 and is one of two east-west connections between the Lee County mainland and coastal communities and barrier island tourist destinations and beaches to the west. US 41 is a state roadway maintained by the Florida Department of Transportation (FDOT) District 1, while Bonita Beach Road is maintained by the Lee County. Both US 41 and Bonita Beach Road are designated as emergency evacuation routes. US 41 within the project limits is a six-lane divided roadway with 5' on-street bicycle lanes and 5' sidewalks on both sides of the roadway. Bonita Beach Road is a four lane divided roadway with 5' sidewalks on both sides but no on-street bicycle facilities. The location and limits of the area of study are shown in Figure 1 and Figure 2.

1.1 Purpose of Utilities Assessment Package

This utility assessment package has been assembled to provide information on existing and planned utilities on US 41 from Foley Road to just south of the Imperial River Bridge, and Bonita Beach Road from Windsor Road to Spanish Wells Boulevard. This package contains information on the names of utility companies, aerials denoting the location of major existing and proposed facilities, the description of each utility identified, project coordination efforts, and information on the cost of relocation.

1.2 Existing Roadway Facilities

The US 41 at Bonita Beach Road intersection of is currently a signalized intersection with two exclusive left turn lanes and an exclusive right turn lane in each approach. Aside from the main intersection, there is currently one other signalized intersection along US 41 at the Center of Bonita Springs (Tuffy Auto/Advanced Auto Parts). There are three additional signalized intersections along Bonita Beach Road at the Center of Bonita Springs, Arroyal Road, and Spanish Wells Boulevard. The existing US 41 and Bonita Beach Road intersection has two high volume left turn movements, those being eastbound to northbound and southbound to eastbound. To partially address these heavy movements, the City of Bonita Springs conducted the "Network Enhancement Alignment Study – Quadrant Plan" in May 2017. From this, the City will be designing and building a two-lane quadrant roadway connecting Bonita Beach Road at Windsor Road to US 41 at the Center of Bonita Springs. This Northwest Quadrant Roadway is currently in design by the City and anticipated to be built ahead of the US 41 and Bonita Beach Road intersection improvements.

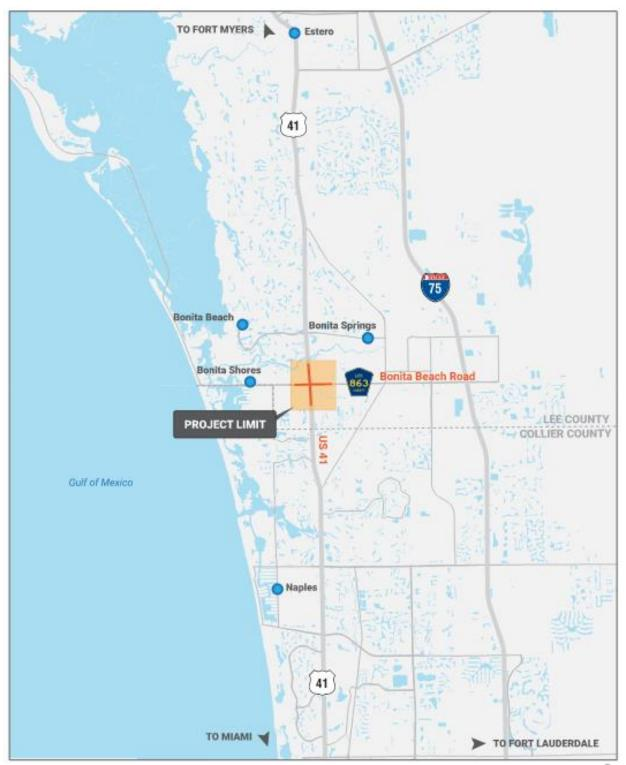


Figure 1: Project Location Map

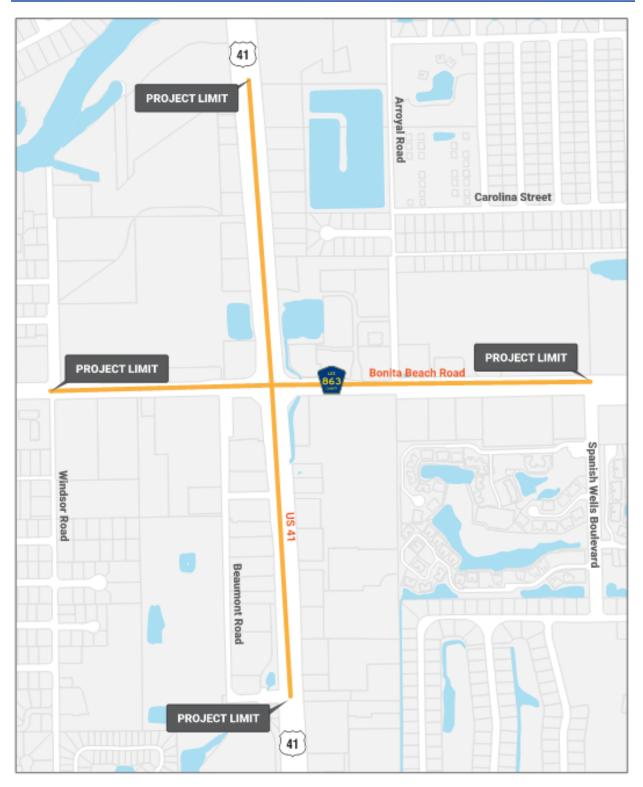


Figure 2: Study Area

1.3 Proposed Roadway Improvements

The recommended build alternative will be the Partial Displaced Left Turn Alternative shown in **Figure 3**.

- Northbound and southbound left turn movements are relocated to the outside of the opposing flow of traffic, allowing the northbound and southbound left turning movements to operate in the same signal phase as the northbound and southbound through movements.
- Two new signalized "crossover" intersections are proposed along US 41 approximately 675' south and 460' north of Bonita Beach Road to allow left turning vehicles to cross to the other side of the opposing flow.
- The southbound and eastbound left turn movements are proposed to have three lanes each.
- The eastbound and westbound right turn movements are proposed to have two lanes each.
- Between Foley Road (Sta. 222+75) and southern "crossover" intersection (Sta. 239+00):
 - \circ Three 11' northbound and southbound through lanes.
- Between southern "crossover" intersection (Sta. 239+00) and US 41 and Bonita Beach Road intersection (Sta. 246+00) described from right side to left side across US 41 and shown in **Figure 4**:
 - Exclusive 11' northbound right turn lane.
 - Three 11' northbound and southbound through lanes.
 - $\circ~$ Dual 11' northbound exclusive left turn lanes positioned outside of the southbound through lanes.
 - Dual 11' eastbound to southbound exclusive right turn lanes positioned outside of the northbound left turn lanes.
- Between US 41/Bonita Beach Road intersection (Sta. 246+00) and northern "crossover" intersection (Sta. 251+00) and (described from right side to left side across US 41):
 - Dual 11' westbound to northbound exclusive right turn lanes positioned outside of the southbound left turn lanes.
 - Triple 11' southbound exclusive left turn lanes positioned outside of the northbound through lanes.
 - \circ $\,$ Three 11' northbound and southbound through lanes.
 - Exclusive 11' southbound right turn lane.
- Between the northern "crossover" intersection (Sta. 251+00) and US 41/Center of Bonita Springs intersection (Sta. 260+00):
 - Four 11' northbound through lanes.



Figure 3: Partial Displaced Left Turn Alternative

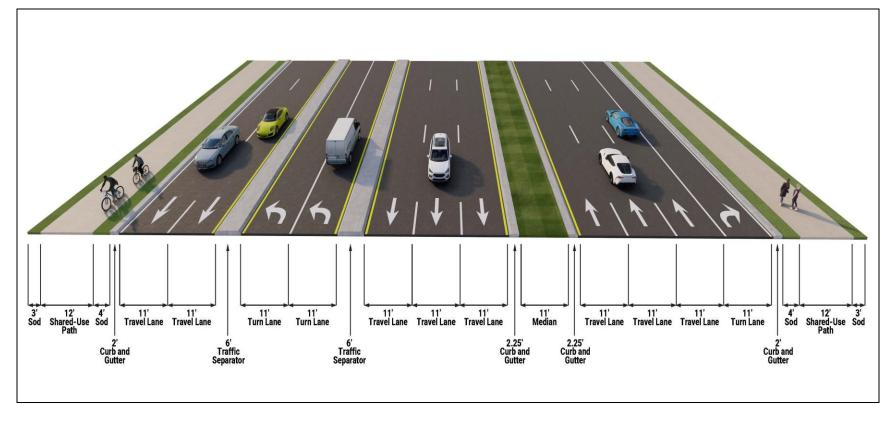


Figure 4: US 41 Roadway Feature

- \circ Three 11' southbound through lanes.
- Between US 41 and Center of Bonita Springs intersection (Sta. 260+00) and the Imperial River Boat Ramp (Sta. 266+50):
 - Four 11' northbound through lanes (outside lane drops at the Imperial River Boat Ramp).
 - Three 11' southbound through lanes (a fourth "auxiliary" lane begins at Sta. 265+00 that drops into the triple southbound left turn lanes).
- A 12' shared-use path is proposed on both sides of US 41 in lieu of the on-street bicycle facilities:
 - In the northbound direction from Springs Plaza (Sta. 232+50) to just north of the Imperial River Boat Ramp (Sta. 271+00).
 - In the southbound direction from just north of the Imperial River Boat Ramp (Sta. 271+00) to just south of Access Road (Sta. 237+00).
- A 7' on-street buffered bicycle lane is proposed on the south end of the corridor:
 - In the northbound direction from Foley Road (Sta. 222+75) to just north of Springs Plaza (Sta. 234+50).
 - In the southbound direction from just south of Access Road (Sta. 237+00) to Foley Road (Sta. 222+75).
- A 6' sidewalk is proposed on the south end of the corridor:
 - In the northbound direction from Foley Road (Sta. 222+75) to Springs Plaza (Sta. 232+50).
 - In the southbound direction from just south of Access Road (Sta. 237+00) to Foley Road (Sta. 222+75).

2.0 EXISTING UTILITIES

The Utility Agency/Owners (UAOs) in the study area were determined using a variety of sources. First, a Sunshine 811 Design Ticket was made to identify the utility providers and operators registered with the locate service. All utilities were verified with the utility providers and operators during the coordination process for the project. A list of the UAOs identified on the project are summarized in **Table 1**.

Company	Contact	Email Address	Phone #	Utilities in Corridor
Bonita Springs Utilities	Peter Rim	prim@bsu.us	239-390- 4973	Yes
CenturyLink / Lumen - Local	Zach Miller	zach.x.miller@lumen.com relocations@lumen.com	239-281- 5128	Yes
CenturyLink / Lumen - National	Francisco Azuri Leslie Dingman	francisco.azuri@lumen.com leslie.dingman@lumen.com relocations@lumen.com	786-266- 1713	No
City of Bonita Springs	Joel Langaney	joel.langaney@cityofbonitasprings.org	239-949- 6242	Yes
Comcast	Xavier Medina	xavier_medina@comcast.com	239-671- 5713	Yes (Surveyed Facilities)
Crown Castle Fiber	Danny Haskett	danny.haskett@crowncastle.com	786-246- 7827	Yes
Florida Power & Light - Lee	Michael Martinez	michael.martinez@fpl.com	239-353- 6047	Yes
Hotwire	Junior Adams	junior.adams@hotwirecommunication.com	239-784- 6821	No
Lee County — Utility Dept	Darrin Wood	dwood@leegov.com	239-533- 8179	No
Lee County – Traffic	James Fencil	jfencil@leegov.com	239-707- 4870	Yes

Table 1 Summa	ry of Utility	Contact Information

Company	Contact	Email Address	Phone #	Utilities in Corridor
Summit Broadband	James Yeakey	james.yeakey@summitbb.com	239-571- 5910	Yes
TECO Peoples	Alex McFarlane	amcfarlane@tecoenergy.com	813-275- 3783	Yes

2.1 Utility Owners/Providers and Locations

All of the utility providers and operators were contacted on March 31, 2020, and were provided aerial maps of the project for review. Copies of these coordination letters can be found in **Appendix 1**. Based on the aerial maps, UAOs were asked to assist in locating and identifying their existing and planned facilities within the area of study. Through mark-ups and/or verbal descriptions, most utility providers or operators provided information on the location and type of existing facilities and information on the planned facilities anticipated in the future. At the time of utility contact efforts, none of the UAOs indicated any future planned facilities or upgrades to existing facilities within the project limits. The responses from the utility providers are found in **Appendix 2**. A description of the existing facilities and associated relocation costs are outlined in **Table 2**.

Company	Description	Relocation Cost
Bonita Springs Utilities, Inc.	 Existing 12" water line along the north side of Bonita Beach Road Existing 12" sewer force main crossing Bonita Beach Road at Beaumont Road, and Meadowlark Lane Existing 12" water Line going north along the east side of US 41 Two out-of-service mains on the south side of Bonita Beach Road 	\$1,400,250.00
CenturyLink / Lumen	 BFO on the east and west sides of US 41 and the north side of Bonita Beach Road. BT on the east side of US 41 and the south side of Bonita Beach Road. 	

Table 2 Existing Utilities And Estimated Relocation Cost

Company	Description	Relocation Cost
City of Bonita Springs	 Decorative Street Lighting on both sides of Bonita Beach Road Irrigation along the median Note: Coordination for lighting and irrigation facilities with the City of Bonita Springs will occur through the Roadway Design Coordination, not through Utility Coordination. 	\$1,118,000.00
Comcast	 Existing COAX-BTV, FOC-BTV North and South of Bonita Beach Road Existing OTV north of Bonita Beach Road Existing aerial and underground facilities at Windsor Road 	\$800,000.00
Crown Castle Fiber	 Existing 1.5" HDPE Conduits and handholes south of Bonita Beach Road Existing 1.5" HDPE Conduits and handholes west of US 41 	\$1,600,000.00
Florida Power and Light	 Existing 23 kV OE on west side of US 41 Existing 23 kV BE on north and south side of Bonita Beach Road Existing 23 kV OE on north side of Bonita Beach Road 	\$1,533,000.00
Lee County – Traffic	 Existing FDOT BFOC on the north side of Bonita Beach Road Existing FDOT BFOC on the south side of US 41 Existing Traffic Signals at the intersection of Bonita Beach Rd and Arroyal Rd, Bonita Beach Rd and US 41, and Bonita Beach Rd and 620 LF E of Windsor Rd <i>Note: Coordination for ITS and Traffic facilities with Lee County – Traffic will occur through the Traffic Design Coordination, not through Utility Coordination.</i> 	\$1,235,000.00
Summit Broadband Inc.	 Existing buried FOC on the north and south side of Bonita Beach Road 	\$2,800,000.00
TECO Peoples Gas	 Existing 8" gas main on the east side of US 41 Existing 4" PE Gas Main North of Bonita Beach Road Existing 2" PE Gas Main at Windsor Rd 	\$1,200,000.00

3.0 UTILITY MITIGATION AND COST

Due to the nature of the existing conditions throughout the project corridor, it is anticipated that the widening of US 41 and Bonita Beach Road intersection improvements will impact a large number of the existing utility facilities on the project. The extent of the widening, anticipated right-of-way acquisition, and related improvements are shown on the recommended alternative conceptual plans included in **Appendix 3** (currently being finalized). Mitigation measures would be taken during the design phase of the project to minimize impacts to the existing utilities to the fullest extent possible. If impacts are unavoidable, design alternatives would be reviewed to allow for relocation of impacted facilities in a manner that minimizes cost to the UAO and disruption to their customers.

Appendix 1 Utility Contact Letters

To: <u>daryl.walk@cityofbonitasprings.com</u>, Matt Feeney <<u>matt.feeney@cityofbonitasprings.org</u>>, <u>khoskins@bsu.us</u>, Mark Cook <<u>mark_cook@cable.comcast.com</u>>, <u>Danny.Haskett@crowncastle.com</u>, <u>Michael.Martinez@fpl.com</u>, <u>dhuddlestun@summit-broadband.com</u>, <u>AFBaublitz@tecoenergy.com</u>, <u>Anthony.h.zawacky@centurylink.com</u> Subject: 444321-1 US 41 at Bonita Beach Rd PD&E Study - Utility Submittal

This contact is being done completely electronically, but if you need anything in a hard copy format or an electronic copy of the plans, please let me know.

FP ID: 444321-1-22-01 SR: US 41 County: Lee Description: US 41 at Bonita Beach Rd Intersection Improvements Study

Inwood Consulting Engineers has been selected to represent the Florida Department of Transportation in utility coordination between the Department and your agency on the above referenced project. Please address all correspondence, verbal and written to Inwood.

In an effort to better coordinate the selection of intersection alternatives and their impact on utilities, I am providing (attached) for your review the project base maps to be used to identify your existing facilities on the project.

I am requesting you to provide/prepare a rough cost estimate for relocation of your facilities (per mile basis is acceptable), indicating the impact you anticipate with your facilities. Also, please mark-up and return one (1) set of maps indicating the location, size and type, etc., of your existing and proposed facilities. The mark-up should also identify all known **EASEMENTS** or other lands of ownership rights. If your company does not have any facilities within the project limits, you may respond to this email stating this fact.

In your correspondence to my office, please make reference to the FPID, county road number, and description as listed above. This information will need to be returned by **Friday May 1, 2020**.

Thank you for your cooperation. The Department will make sure the information, which you have furnished, will be considered prior to establishing future corridor(s). Please feel free to contact me should you have any questions regarding the project or need any additional information.

Thank you.

David Ledgerwood, PE UTILITY COORDINATOR *INWOOD CONSULTING ENGINEERS* 3000 Dovera Dr., Suite 200, Oviedo, Fl 32765 Office: 407-971-8850 Fax: 407-971-8955 Cell: 407-625-9808 dledgerwood@inwoodinc.com

Jessica Cruz

From:	Jessica Cruz
Sent:	Wednesday, September 27, 2023 10:39 AM
То:	francisco.azuri@lumen.com; relocations@lumen.com; matt.feeney@cityofbonitasprings.org; daryl.walk@cityofbonitasprings.com; connic dibrung@cityofbonitasprings.org; yaying moding@compact.com; CENELP
	connie.dibruno@cityofbonitasprings.org; xavier_medina@comcast.com; CENFLR- NFL_Construction@comcast.com; Michael.Martinez@fpl.com; Mcjunkin, Chris; craig.ledbetter@flp.com; Junior.adams@Hotwirecommunication.com; Wood, Darrin; MPadgett@leegov.com; JFencil@leegov.com; KESmith@tecoenergy.com
Cc:	Melonie Schwartz
Subject: Attachments:	FPID: 444321-1 US 41 at Bonita Beach Rd PD&E Study - UTILITY RESPONSE REQUIRED 444321-1 US 41 at Bonita Beach Rd PDE Base Maps.pdf

Good morning everyone,

This contact is being done completely electronically, but if you need anything in a hard copy format or an electronic copy of the plans, please let me know.

FP ID: 444321-1-22-01 SR: US 41 County: Lee Description: US 41 at Bonita Beach Rd Intersection Improvements Study

Inwood Consulting Engineers has been selected to represent the Florida Department of Transportation in utility coordination between the Department and your agency on the above referenced project. Please address all correspondence, verbal and written to Inwood.

In an effort to better coordinate the selection of intersection alternatives and their impact on utilities, I am providing (attached) for your review the project base maps to be used to identify your existing facilities on the project.

I am requesting you to provide/prepare a rough cost estimate for relocation of your facilities (per mile basis is acceptable), indicating the impact you anticipate with your facilities. Also, please mark up and return one (1) set of maps indicating the location, size and type, etc., of your existing and proposed facilities. The mark-up should also identify all known **EASEMENTS** or other lands of ownership rights. If your company does not have any facilities within the project limits, you may respond to this email stating this fact.

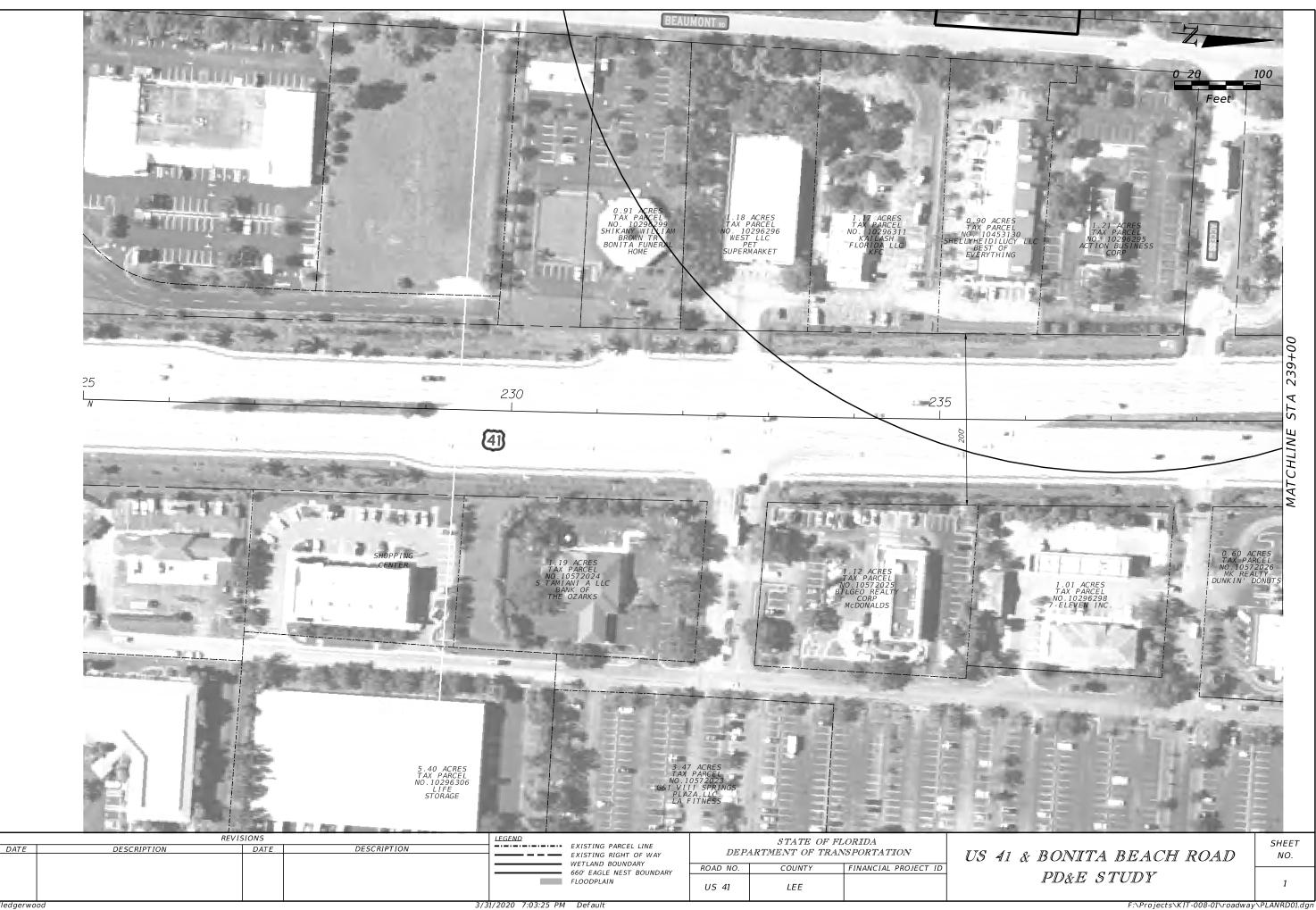
In your correspondence to my office, please make reference to the FPID, county road number, and description as listed above. This information will need to be returned by **Friday, October 6, 2023**.

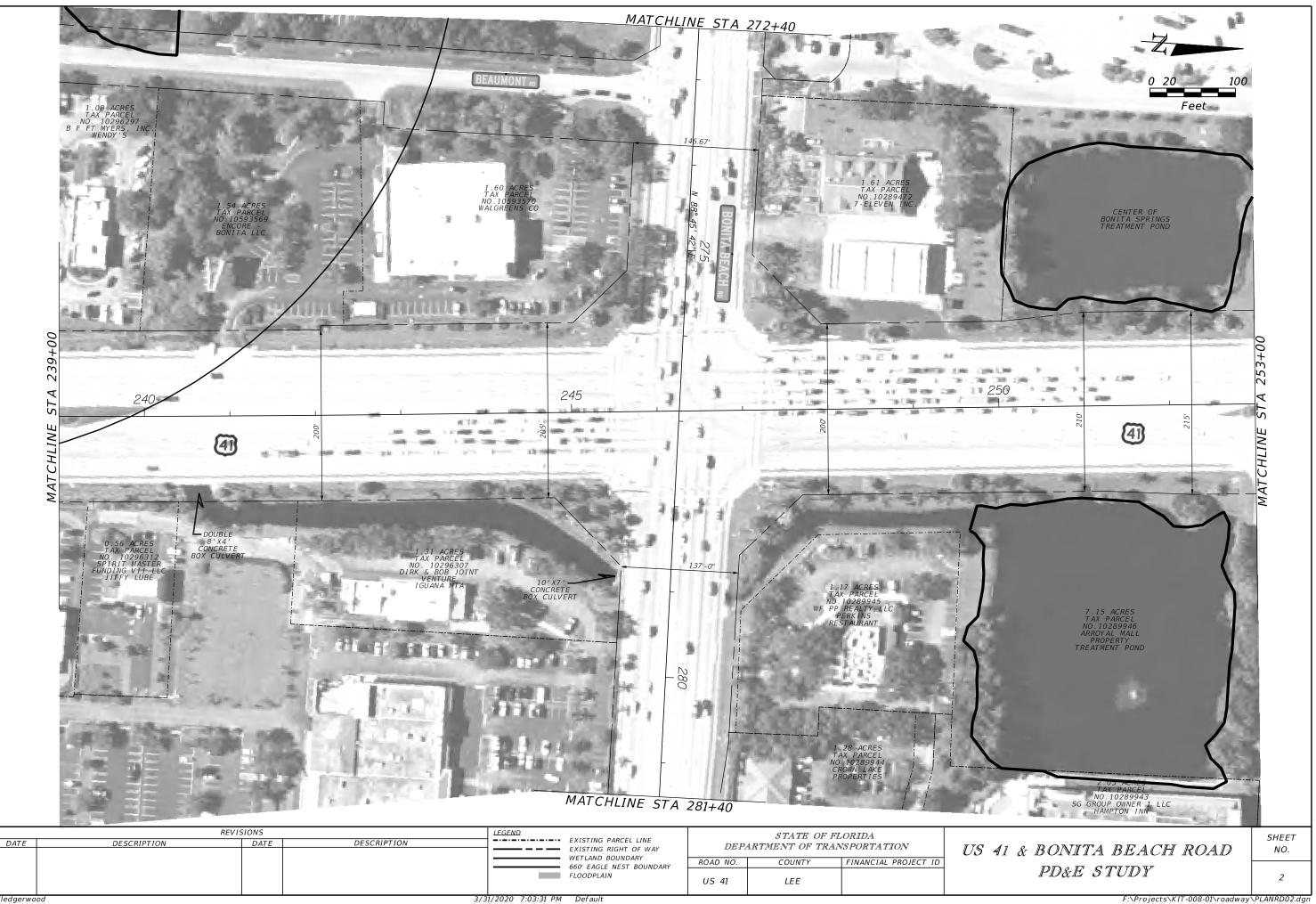
Thank you for your cooperation. The Department will make sure the information, which you have furnished, will be considered prior to establishing future corridor(s). Please feel free to contact me or Mrs. Melonie Schwartz (407-242-4981 | <u>mschwartz@inwoodinc.com</u>) should you have any questions regarding the project or need any additional information.

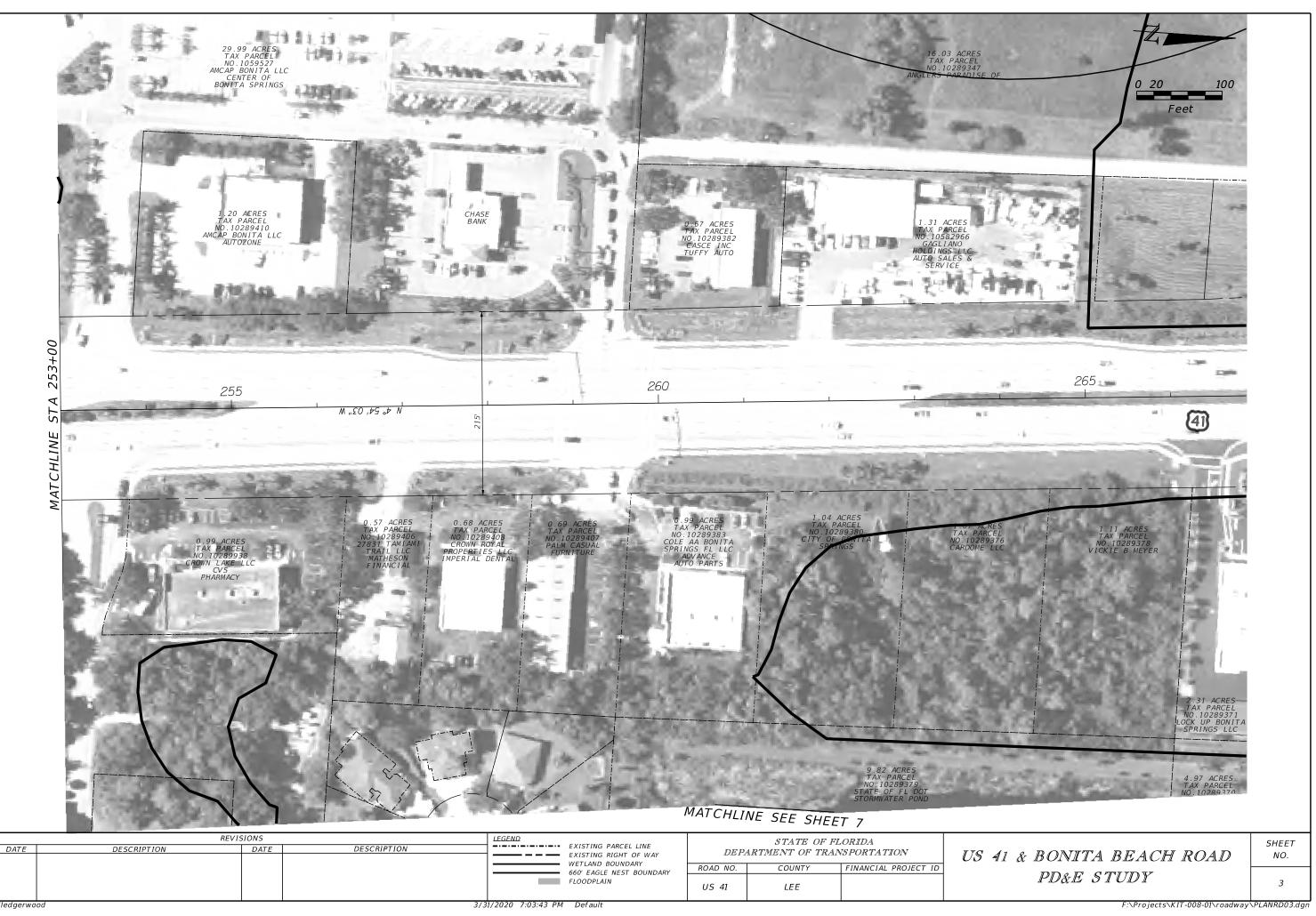
Thank you.

Jessica Cruz UTILITY COORDINATOR

INWOOD CONSULTING ENGINEERS 3000 Dovera Dr., Suite 200, Oviedo, FL 32765








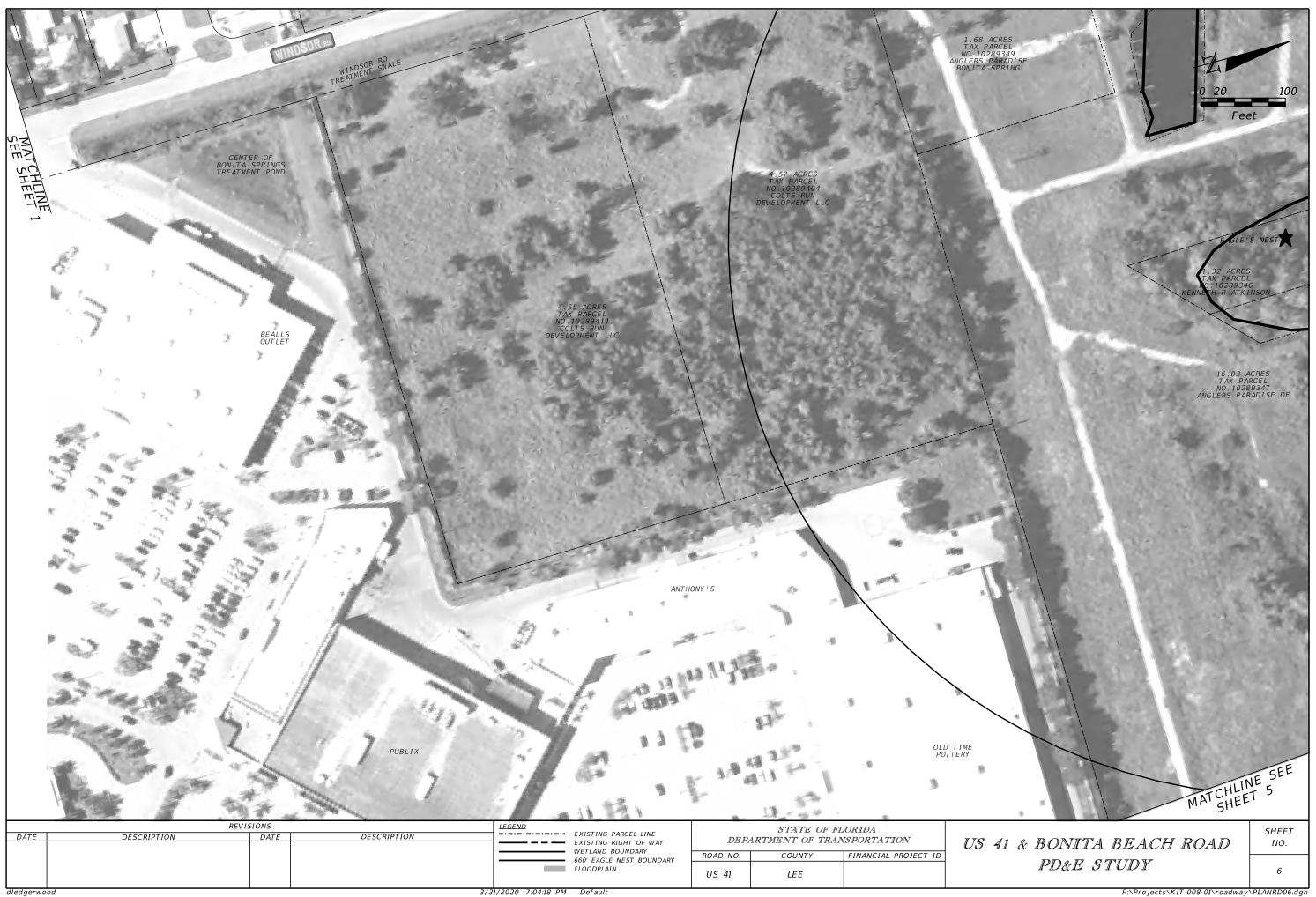
dledgerwood


	29.99 ACRES TAX PARCEL MO: 1039527 AMCAP BONITA SPRINGS		Elder Barrison Company	DR EDA MUNITY ANK
DATE DESCRIPTION	SIONS	LEGEND EXISTING PARCEL LINE EXISTING PARCEL LINE 	LLOWING COLOR CODE: MOVED MAIN OSED STATE OF FLORIDA DEPARTMENT OF TRANSPORT	
dledgerwood	3/	500 EAGLE NEST BOONDANT FLOODPLAIN (31/2020 7:03:55 PM Default	US 41 LEE	





F:\Projects\KIT-008-01\roadway\PLANRD05.dgn





Appendix 2 Utility Responses

Bonita Springs Utilities

Kate Guevara

From: Sent: To: Cc: Subject: Attachments:	David Liccardi <david.liccardi@cityofbonitasprings.org> Thursday, May 7, 2020 11:34 AM David Ledgerwood Matt Feeney FW: 444321-1 US 41 at Bonita Beach Rd PD&E Study - Utility Submittal 444321-1 US 41 at Bonita Beach Rd PDE Base Maps.pdf; US 41 Segment A Lighting.pdf; US41-Bonita Beach Rd Decorative Street Lighting.pdf; US_41_Landscape-As builds-@- BBR_n_Imp_R.pdf</david.liccardi@cityofbonitasprings.org>
Follow Up Flag:	Follow up
Flag Status:	Flagged

Greetings,

David please accept my apology for sending this information late.

Please see the pdf attachments with the plan set for the US41 Street Lighting that is owned and maintained by the City of Bonita Springs. Also attached is an aerial of the Bonita Beach Rd US41 Intersection...this aerial shows the location for the decorative street lighting on Bonita Beach Rd just to the east and west of US41...unfortunately I was not able to locate the plan set for these lights.

In addition I have attached a pdf of the "as built" for existing irrigation along the center medians and east /west right-ofways.

Please review and let us know if you have any questions.

Regards

From: Matt Feeney <matt.feeney@cityofbonitasprings.org>
Sent: Tuesday, March 31, 2020 9:59 PM
To: David Liccardi <david.liccardi@cityofbonitasprings.org>; Courtney Gordon
<courtney.gordon@cityofbonitasprings.org>
Subject: FW: 444321-1 US 41 at Bonita Beach Rd PD&E Study - Utility Submittal

Dave,

We will have to show them our street lights on us 41 and bbr plus irrigation. Perhaps we could have Courtney digitize our asbuilts and overlay on these plans. Let me know what you think.

Sent from my Verizon, Samsung Galaxy smartphone

------ Original message ------From: David Ledgerwood <<u>dledgerwood@inwoodinc.com</u>> Date: 3/31/20 9:14 PM (GMT-05:00) To: <u>daryl.walk@cityofbonitasprings.com</u>, Matt Feeney <<u>matt.feeney@cityofbonitasprings.org</u>>, <u>khoskins@bsu.us</u>, Mark Cook <<u>mark_cook@cable.comcast.com</u>>, <u>Danny.Haskett@crowncastle.com</u>, <u>Michael.Martinez@fpl.com</u>, <u>dhuddlestun@summit-broadband.com</u>, <u>AFBaublitz@tecoenergy.com</u>, <u>Anthony.h.zawacky@centurylink.com</u> Subject: 444321-1 US 41 at Bonita Beach Rd PD&E Study - Utility Submittal

This contact is being done completely electronically, but if you need anything in a hard copy format or an electronic copy of the plans, please let me know.

FP ID: 444321-1-22-01 SR: US 41 County: Lee Description: US 41 at Bonita Beach Rd Intersection Improvements Study

Inwood Consulting Engineers has been selected to represent the Florida Department of Transportation in utility coordination between the Department and your agency on the above referenced project. Please address all correspondence, verbal and written to Inwood.

In an effort to better coordinate the selection of intersection alternatives and their impact on utilities, I am providing (attached) for your review the project base maps to be used to identify your existing facilities on the project.

I am requesting you to provide/prepare a rough cost estimate for relocation of your facilities (per mile basis is acceptable), indicating the impact you anticipate with your facilities. Also, please mark-up and return one (1) set of maps indicating the location, size and type, etc., of your existing and proposed facilities. The mark-up should also identify all known **EASEMENTS** or other lands of ownership rights. If your company does not have any facilities within the project limits, you may respond to this email stating this fact.

In your correspondence to my office, please make reference to the FPID, county road number, and description as listed above. This information will need to be returned by **Friday May 1, 2020**.

Thank you for your cooperation. The Department will make sure the information, which you have furnished, will be considered prior to establishing future corridor(s). Please feel free to contact me should you have any questions regarding the project or need any additional information.

Thank you.

David Ledgerwood, PE UTILITY COORDINATOR INWOOD CONSULTING ENGINEERS 3000 Dovera Dr., Suite 200, Oviedo, Fl 32765 Office: 407-971-8850 Fax: 407-971-8955 Cell: 407-625-9808 dledgerwood@inwoodinc.com

Jessica Cruz

From:	Doug Kossert <dkossert@bsu.us></dkossert@bsu.us>
Sent:	Monday, November 27, 2023 2:42 PM
То:	Jessica Cruz
Cc:	Melonie Schwartz; David Ledgerwood; Kevin Hofmann
Subject:	RE: FPID: 444321-1 US 41 at Bonita Beach Rd PD&E Study - UTILITY RESPONSE REQUIRED

Jessica,

Please find at the following dropbox link the data you requested. Let me know if you have any questions or need anything else.

https://www.dropbox.com/scl/fi/rhkg7nbib15834ir0soa6/41-Beach-Rd.zip?rlkey=hi4fxtm9d8jovb0ikp089bd5p&dl=0

Doug Kossert GIS Specialist Main: 239-390-4990 Cell: 239-671-6581



From: Jessica Cruz <jcruz@inwoodinc.com>
Sent: Wednesday, November 15, 2023 8:55 AM
To: GIS Mail <GISMail@bsu.us>; Carol Bonham <CBonham@bsu.us>; Doug Kossert <DKossert@bsu.us>; Peter Rim
<Prim@bsu.us>; Kevin Hofmann <KHofmann@bsu.us>
Cc: Melonie Schwartz <mschwartz@inwoodinc.com>; David Ledgerwood <dledgerwood@inwoodinc.com>
Subject: FW: FPID: 444321-1 US 41 at Bonita Beach Rd PD&E Study - UTILITY RESPONSE REQUIRED

Good morning,

I have filled out the data request form you provided in the previous email for the US 41 / Bonita Beach Road PD&E Project. Let me know if you need anything else.

I understand that the request won't be completed by Friday, but we do need the information from BSU as soon as possible.

Thanks,

Jessica Cruz UTILITY COORDINATOR

INWOOD CONSULTING ENGINEERS 3000 Dovera Dr., Suite 200, Oviedo, FL 32765 P: 407-971-8850 inwoodinc.com From: Carol Bonham <<u>CBonham@bsu.us</u>>
Sent: Tuesday, November 14, 2023 10:09 AM
To: Doug Kossert <<u>DKossert@bsu.us</u>>; Jessica Cruz <<u>jcruz@inwoodinc.com</u>>
Cc: Peter Rim <<u>Prim@bsu.us</u>>; Kevin Hofmann <<u>KHofmann@bsu.us</u>>
Subject: FW: FPID: 444321-1 US 41 at Bonita Beach Rd PD&E Study - UTILITY RESPONSE REQUIRED

Jessica, Before we can release information, you'll need to fill out the data request form (attached). Also, I am not sure we can provide it to you by Friday. Hank you.

Carol Bonham Bonita Springs Utilities, Inc. 11900 E. Terry St. Bonita Springs, FL 34135 (239) 390-4804

From: Peter Rim <Prim@bsu.us>
Sent: Tuesday, November 14, 2023 10:01 AM
To: Carol Bonham <<u>CBonham@bsu.us</u>>; Kevin Hofmann <<u>KHofmann@bsu.us</u>>
Cc: Kim Hoskins <<u>KHoskins@bsu.us</u>>
Subject: FW: FPID: 444321-1 US 41 at Bonita Beach Rd PD&E Study - UTILITY RESPONSE REQUIRED

Carol, Kevin

Inwood has requested information regarding any utilities which may have been changed at Bonita Beach Rd and US 41. Their locates are dated for 2020. The attachments show the BSU.GIS map they received in 2020 and the extent of their project study limits.

I am not sure if they need to resubmit something. Carol, please confirm.

Kevin, they are asking for a response from BSU by Friday, could you please have a look at this to confirm that BSU assets in the area remained unchanged since 2020?

Thanks,

From: Jessica Cruz <<u>icruz@inwoodinc.com</u>>
Sent: Tuesday, November 14, 2023 9:32 AM
To: Peter Rim <<u>Prim@bsu.us</u>>
Subject: FW: FPID: 444321-1 US 41 at Bonita Beach Rd PD&E Study - UTILITY RESPONSE REQUIRED

Peter, please see email below. Thanks,

Jessica Cruz UTILITY COORDINATOR

INWOOD CONSULTING ENGINEERS 3000 Dovera Dr., Suite 200, Oviedo, FL 32765 P: 407-971-8850 <u>inwoodinc.com</u>

From: Jessica Cruz Sent: Tuesday, November 14, 2023 8:59 AM To: dstrollo@bsu.us; jgower@bsu.us; pjennings@bsu.us; vaugustine@bsu.us
 Cc: Melonie Schwartz <<u>mschwartz@inwoodinc.com</u>>; David Ledgerwood <<u>dledgerwood@inwoodinc.com</u>>;
 Subject: FW: FPID: 444321-1 US 41 at Bonita Beach Rd PD&E Study - UTILITY RESPONSE REQUIRED

Good morning everyone,

We reached out to you in March 2020 regarding the US 41 / Bonita Beach Road PD&E project. We want to follow up with you to confirm that no changes have been made to Bonita Springs Utilities facilities during the past 3 years within the project limits. Please note that this project is a PD&E project and is not a design-level utility contact nor are we asking you for relocation plans. I have attached the project Base Map PDF with the project location, as well as the markups you provided in 2020. This is a high-priority project and a response is needed <u>as soon as possible</u>. If you have any questions, please feel free to contact me.

Thanks,

Jessica Cruz UTILITY COORDINATOR

INWOOD CONSULTING ENGINEERS 3000 Dovera Dr., Suite 200, Oviedo, FL 32765

P: 407-971-8850 inwoodinc.com

From: Jessica Cruz
Sent: Monday, October 2, 2023 11:45 AM
To: francisco.azuri@lumen.com; relocations@lumen.com; daryl.walk@cityofbonitasprings.com;
connie.dibruno@cityofbonitasprings.org; Martinez, Michael <<u>Michael.Martinez@fpl.com</u>>; Mcjunkin, Chris
<Chris.Mcjunkin@fpl.com>; craig.ledbetter@flp.com; Junior.adams@Hotwirecommunication.com
Cc: Melonie Schwartz <<u>mschwartz@inwoodinc.com</u>>
Subject: FW: FPID: 444321-1 US 41 at Bonita Beach Rd PD&E Study - UTILITY RESPONSE REQUIRED

Good morning,

This is a reminder that a set of marked plans and an estimate for relocation costs are due this Friday, October 6th, 2023. More information is available in the email below. Please, let me know if you have any questions.

Thanks,

Jessica Cruz UTILITY COORDINATOR

INWOOD CONSULTING ENGINEERS 3000 Dovera Dr., Suite 200, Oviedo, FL 32765 P: 407-971-8850 <u>inwoodinc.com</u>

From: Jessica Cruz Sent: Wednesday, September 27, 2023 10:39 AM

To: francisco.azuri@lumen.com; relocations@lumen.com; matt.feeney@cityofbonitasprings.org; daryl.walk@cityofbonitasprings.com; connie.dibruno@cityofbonitasprings.org; xavier_medina@comcast.com; CENFLR-NFL_Construction@comcast.com; Michael.Martinez@fpl.com; Mcjunkin, Chris <<u>Chris.Mcjunkin@fpl.com</u>>; craig.ledbetter@flp.com; Junior.adams@Hotwirecommunication.com; Wood, Darrin <<u>DWood@leegov.com</u>>; MPadgett@leegov.com; JFencil@leegov.com; KESmith@tecoenergy.com Cc: Melonie Schwartz <<u>mschwartz@inwoodinc.com</u>> Subject: FPID: 444321-1 US 41 at Bonita Beach Rd PD&E Study - UTILITY RESPONSE REQUIRED

Good morning everyone,

This contact is being done completely electronically, but if you need anything in a hard copy format or an electronic copy of the plans, please let me know.

FP ID: 444321-1-22-01 SR: US 41 County: Lee Description: US 41 at Bonita Beach Rd Intersection Improvements Study

Inwood Consulting Engineers has been selected to represent the Florida Department of Transportation in utility coordination between the Department and your agency on the above referenced project. Please address all correspondence, verbal and written to Inwood.

In an effort to better coordinate the selection of intersection alternatives and their impact on utilities, I am providing (attached) for your review the project base maps to be used to identify your existing facilities on the project.

I am requesting you to provide/prepare a rough cost estimate for relocation of your facilities (per mile basis is acceptable), indicating the impact you anticipate with your facilities. Also, please mark up and return one (1) set of maps indicating the location, size and type, etc., of your existing and proposed facilities. The mark-up should also identify all known **EASEMENTS** or other lands of ownership rights. If your company does not have any facilities within the project limits, you may respond to this email stating this fact.

In your correspondence to my office, please make reference to the FPID, county road number, and description as listed above. This information will need to be returned by **Friday, October 6, 2023**.

Thank you for your cooperation. The Department will make sure the information, which you have furnished, will be considered prior to establishing future corridor(s). Please feel free to contact me or Mrs. Melonie Schwartz (407-242-4981 | mschwartz@inwoodinc.com) should you have any questions regarding the project or need any additional information.

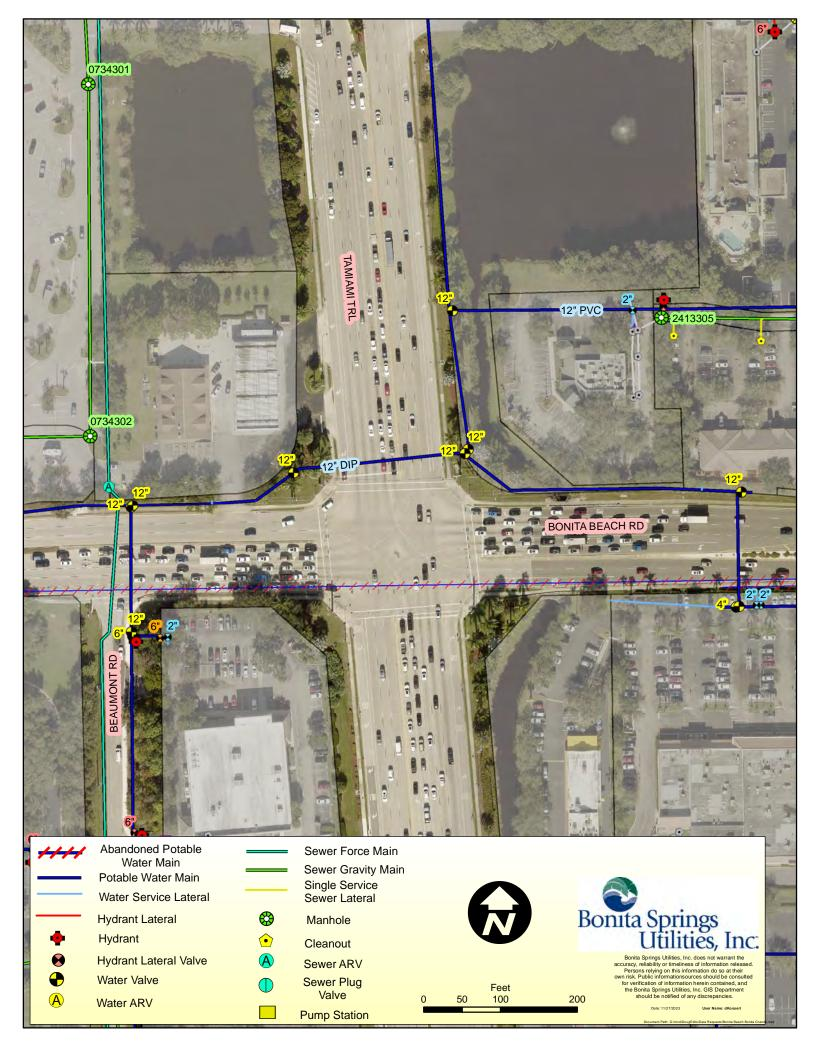
Thank you.

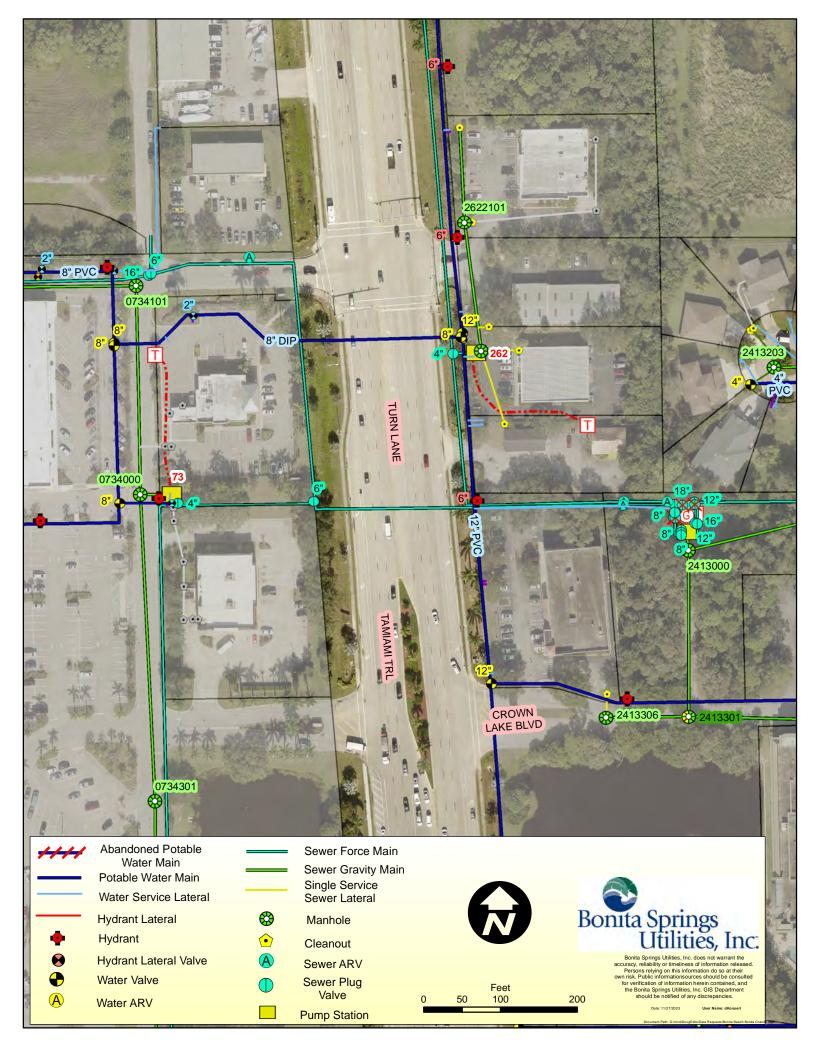
Jessica Cruz UTILITY COORDINATOR

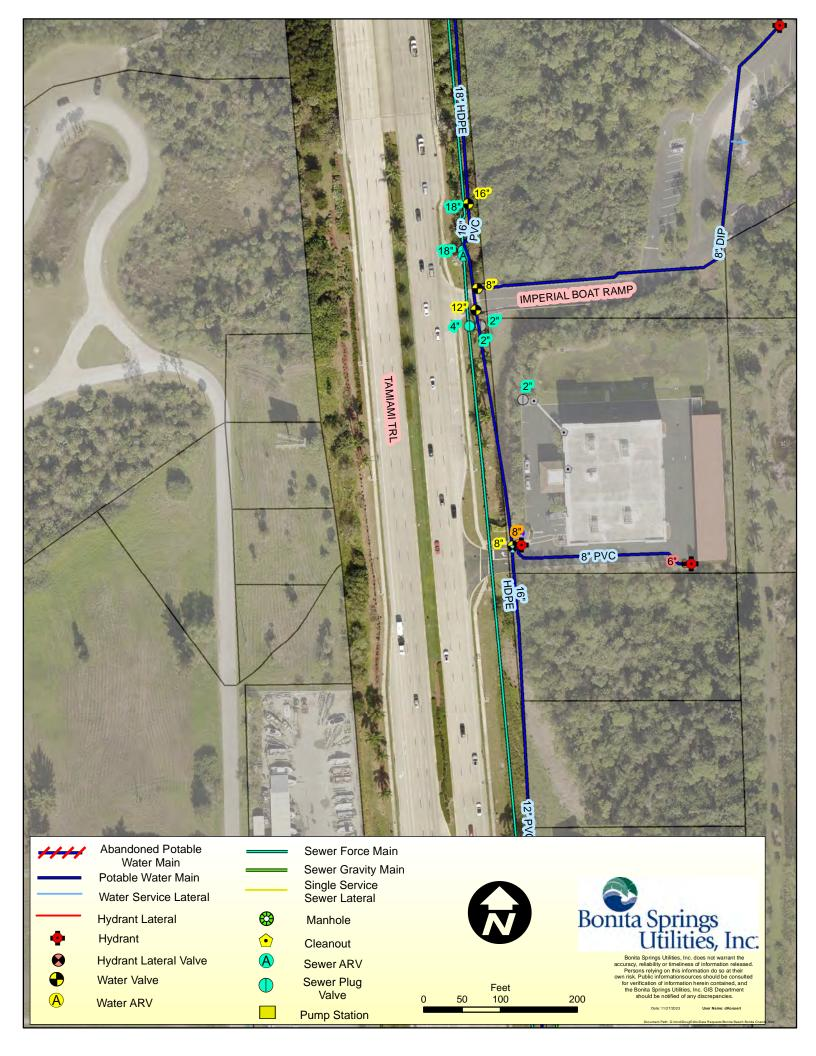
INWOOD CONSULTING ENGINEERS 3000 Dovera Dr., Suite 200, Oviedo, FL 32765 P: 407-971-8850 inwoodinc.com

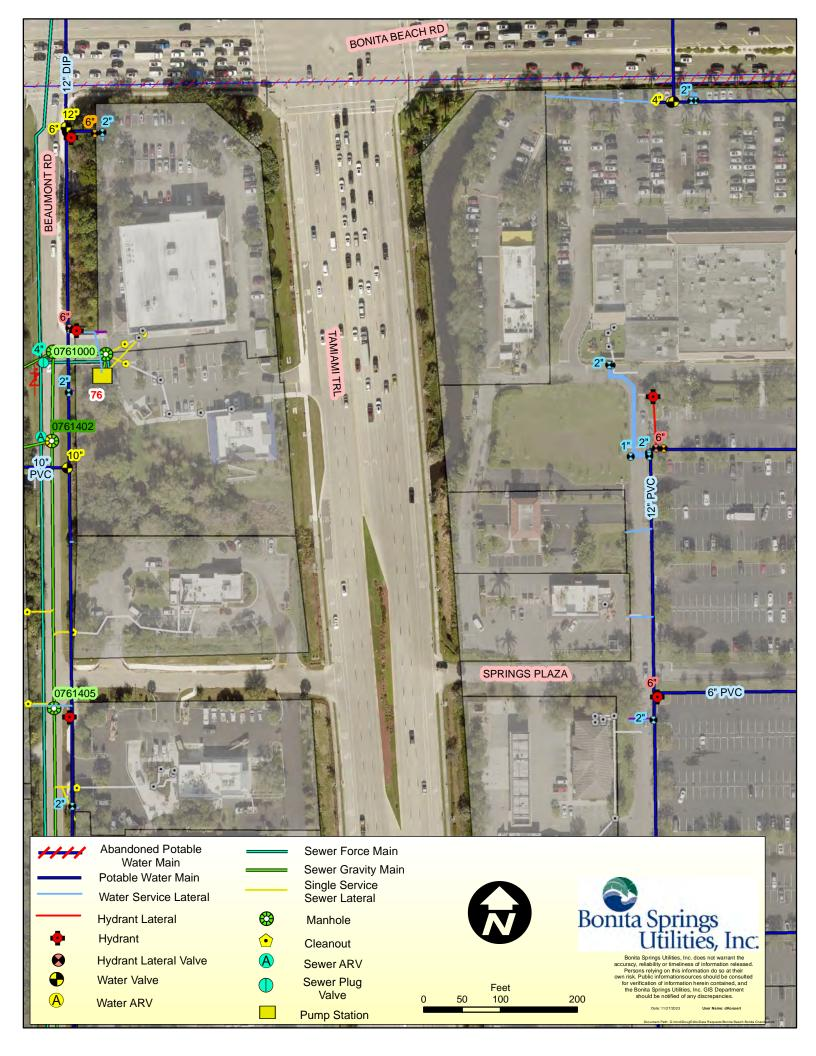
Links contained in this email have been replaced. If you click on a link in the email above, the link will be analyzed for known threats. If a known threat is found, you will not be able to proceed to the destination. If suspicious content is detected, you will see a warning. Please send an email to <u>HelpDesk@bsu.us</u> if you would like to report this or need assistance. Thank you.

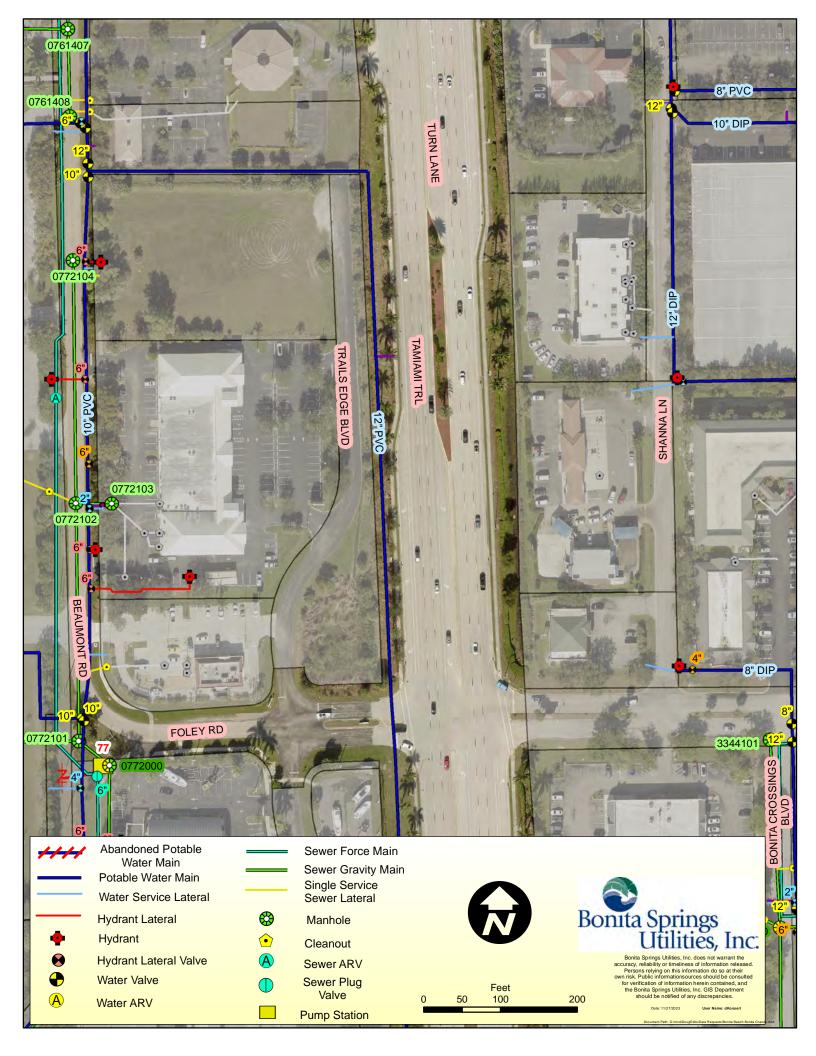
Links contained in this email have been replaced. If you click on a link in the email above, the link will be analyzed for known threats. If a known threat is found, you will not be able to proceed to the destination. If suspicious content is

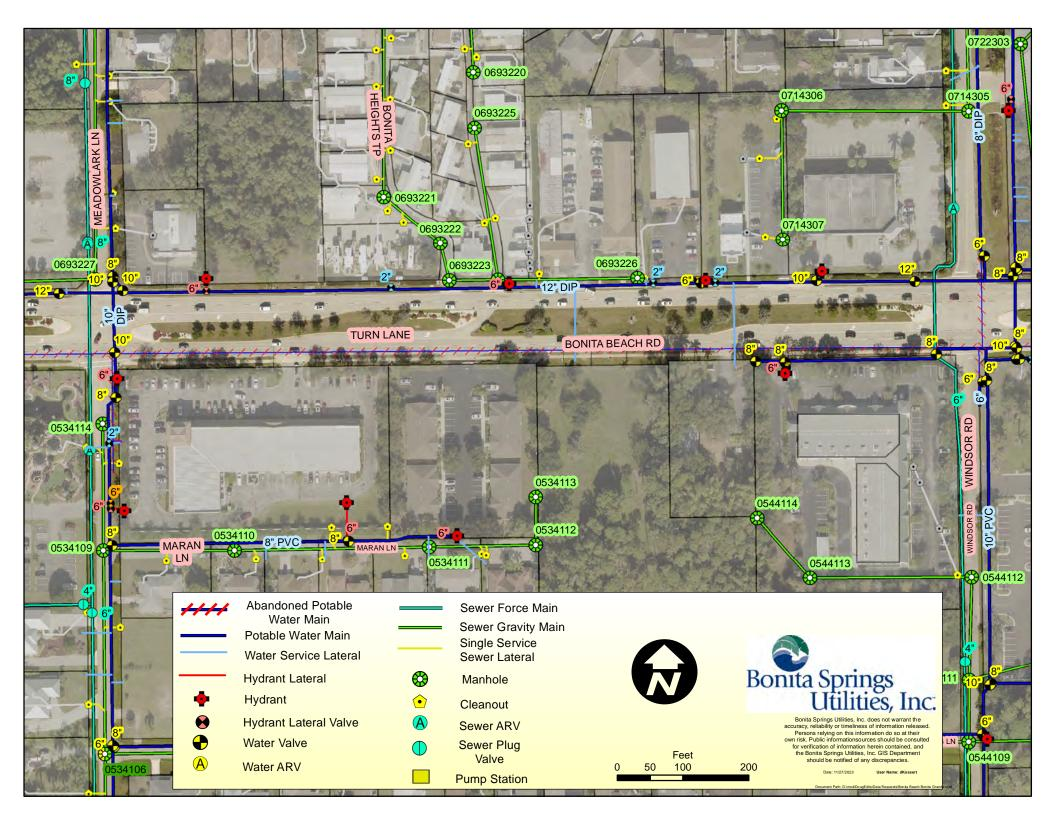




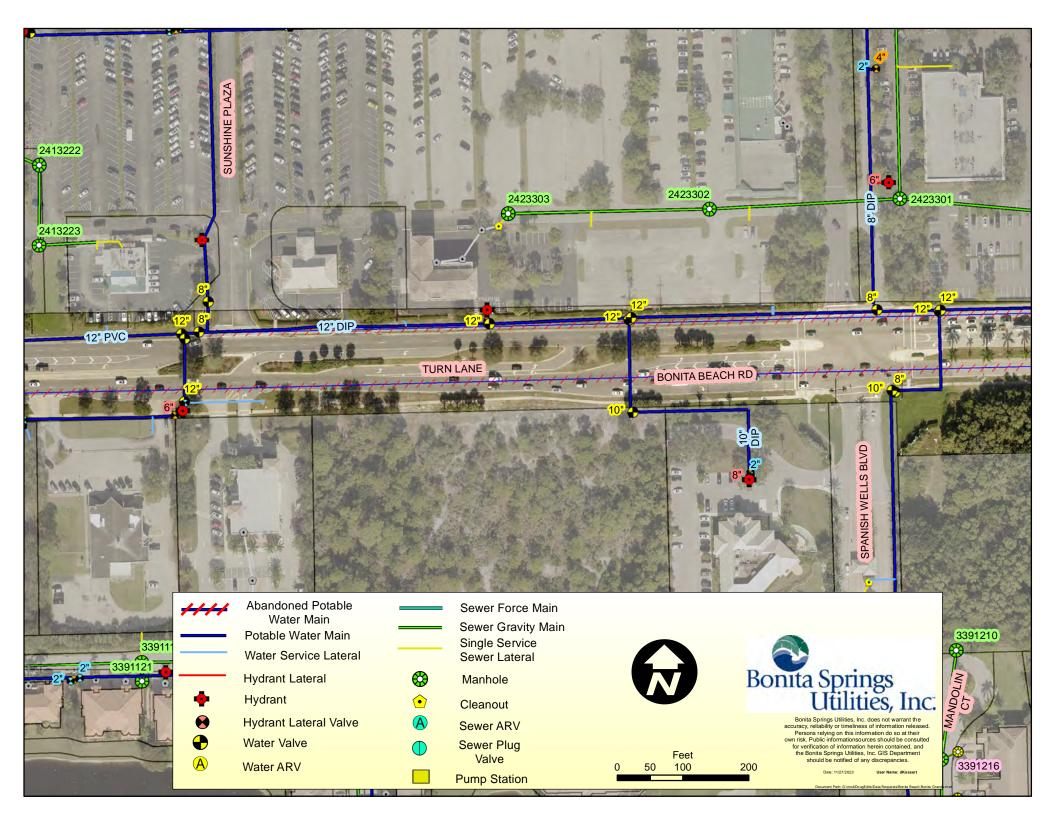


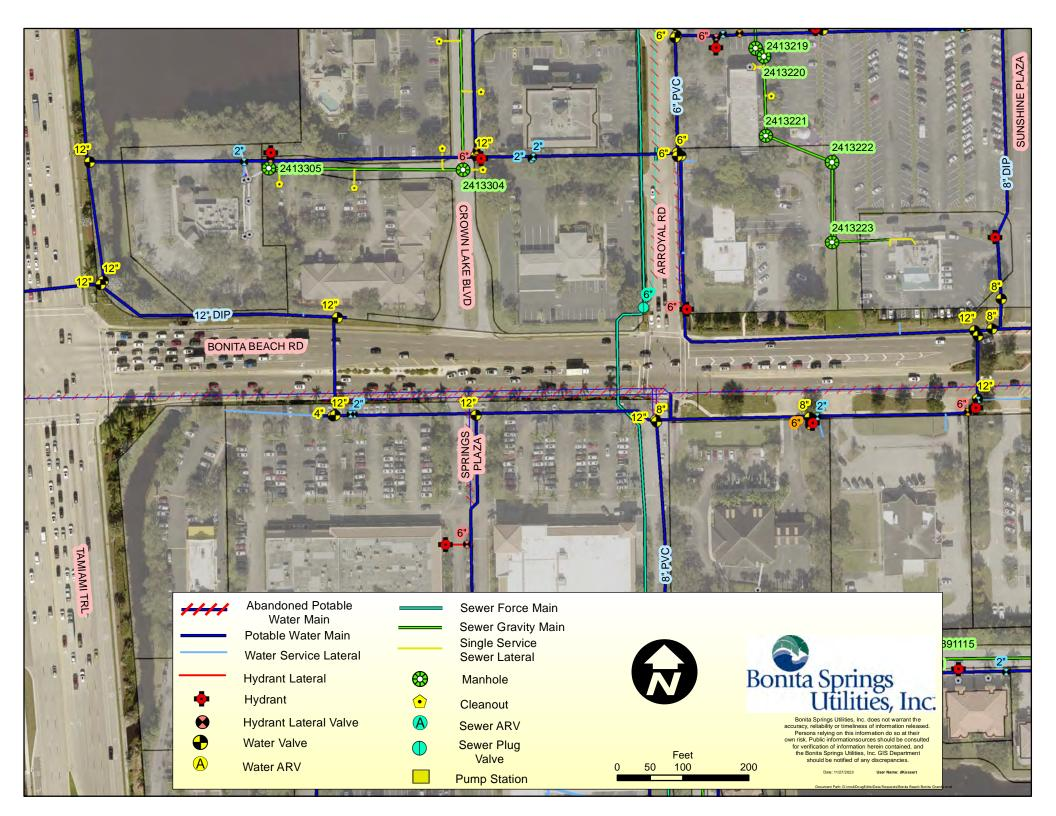












CenturyLink – Local

Jessica Cruz

From:	Dingman, Leslie <leslie.dingman@lumen.com></leslie.dingman@lumen.com>
Sent:	Thursday, October 5, 2023 5:31 PM
То:	Jessica Cruz
Cc:	Melonie Schwartz
Subject:	BNSPFLXA Under Review: FPID: 444321-1 US 41 at Bonita Beach Rd PD&E Study - UTILITY RESPONSE REQUIRED
Attachments:	Utility Map.pdf; 444321-1 US 41 at Bonita Beach Rd PDE Base Maps.pdf

Date: 10/05/2023 Attn: Jessica Cruz

Important Notice – Centurylink Communications, LLC and Level 3 Communications, LLC have rebranded and are now Lumen.

Thank you for your project notification. We have reviewed your utility notice dated 09/27/2023 regarding the P-488366 SW FL | LOCAL - BNSPFLXA - US 41 at Bonita Beach Rd ("Project"). In response to your inquiry please see below.

Centurylink/Level 3 does not have facilities within your proposed construction area.

Centurylink/Level 3 has facilities within your proposed construction area. Please find the enclosed drawings indicating the location of the facilities. Once you have completed your review, please respond back if facilities appear to be in conflict. An engineer will be assigned when engineering plans are ready for review.

Centurylink facilities are under review by our Field Engineer(s). For questions concerning the details of this review, please email <u>relocations@lumen.com</u>. Currently, the estimated completion date of review is 10/19/2023.

Centurylink/Level 3 is leasing facilities within your proposed construction Zone, which may have potential conflicts. Please verify that you have contacted all communications providers listed on your One Call Ticket.

Centurylink/Level 3 has facilities within your proposed construction zone, but it has been determined that no conflict exists.

The information provided in your initial request is insufficient to determine if the location of your proposed construction will conflict with our facilities. Please provide additional detailed location maps, drawings (PDF preferred), and description for further conflict review.

Please contact your <u>State One Call</u> prior to construction service (click link for state specific requirements).

Any changes or additions to the project plans or parameters should be submitted to <u>relocations@lumen.com</u>. Note: the location(s) of facilities shown on drawings you receive from us, are only approximate. We hereby disclaim any responsibility for the accuracy of this information. Please reference the file number **P-488366 SW FL** with any future communications.

Thank you for your cooperation!

Leslie Dingman

Business Analyst Network Relocations

We have combined!! To better serve everyone, there is now a single email inbox. Please add <u>relocations@lumen.com</u> to your contacts list for inquiries, updates, and use it for all future notifications.

From: Jessica Cruz <jcruz@inwoodinc.com>
Sent: Wednesday, September 27, 2023 9:39 AM
To: Azuri, Francisco <francisco.azuri@lumen.com>; relocations@centurylink.com>;
matt.feeney@cityofbonitasprings.org; daryl.walk@cityofbonitasprings.com; connie.dibruno@cityofbonitasprings.org;
xavier_medina@comcast.com; CENFLR-NFL_Construction@comcast.com; Michael.Martinez@fpl.com; Mcjunkin, Chris
<Chris.Mcjunkin@fpl.com>; craig.ledbetter@flp.com; Junior.adams@Hotwirecommunication.com; Wood, Darrin
<DWood@leegov.com>; MPadgett@leegov.com; JFencil@leegov.com; KESmith@tecoenergy.com
Cc: Melonie Schwartz <mschwartz@inwoodinc.com>
Subject: FPID: 444321-1 US 41 at Bonita Beach Rd PD&E Study - UTILITY RESPONSE REQUIRED

CAUTION: This email originated outside of Lumen Technologies. Do not click links or open attachments unless you recognize the sender and know the content is safe.

Good morning everyone,

This contact is being done completely electronically, but if you need anything in a hard copy format or an electronic copy of the plans, please let me know.

FP ID: 444321-1-22-01 SR: US 41 County: Lee Description: US 41 at Bonita Beach Rd Intersection Improvements Study

Inwood Consulting Engineers has been selected to represent the Florida Department of Transportation in utility coordination between the Department and your agency on the above referenced project. Please address all correspondence, verbal and written to Inwood.

In an effort to better coordinate the selection of intersection alternatives and their impact on utilities, I am providing (attached) for your review the project base maps to be used to identify your existing facilities on the project.

I am requesting you to provide/prepare a rough cost estimate for relocation of your facilities (per mile basis is acceptable), indicating the impact you anticipate with your facilities. Also, please mark up and return one (1) set of maps indicating the location, size and type, etc., of your existing and proposed facilities. The mark-up should also identify all known **EASEMENTS** or other lands of ownership rights. If your company does not have any facilities within the project limits, you may respond to this email stating this fact.

In your correspondence to my office, please make reference to the FPID, county road number, and description as listed above. This information will need to be returned by **Friday, October 6, 2023**.

Thank you for your cooperation. The Department will make sure the information, which you have furnished, will be considered prior to establishing future corridor(s). Please feel free to contact me or Mrs. Melonie Schwartz (407-242-4981 | <u>mschwartz@inwoodinc.com</u>) should you have any questions regarding the project or need any additional information.

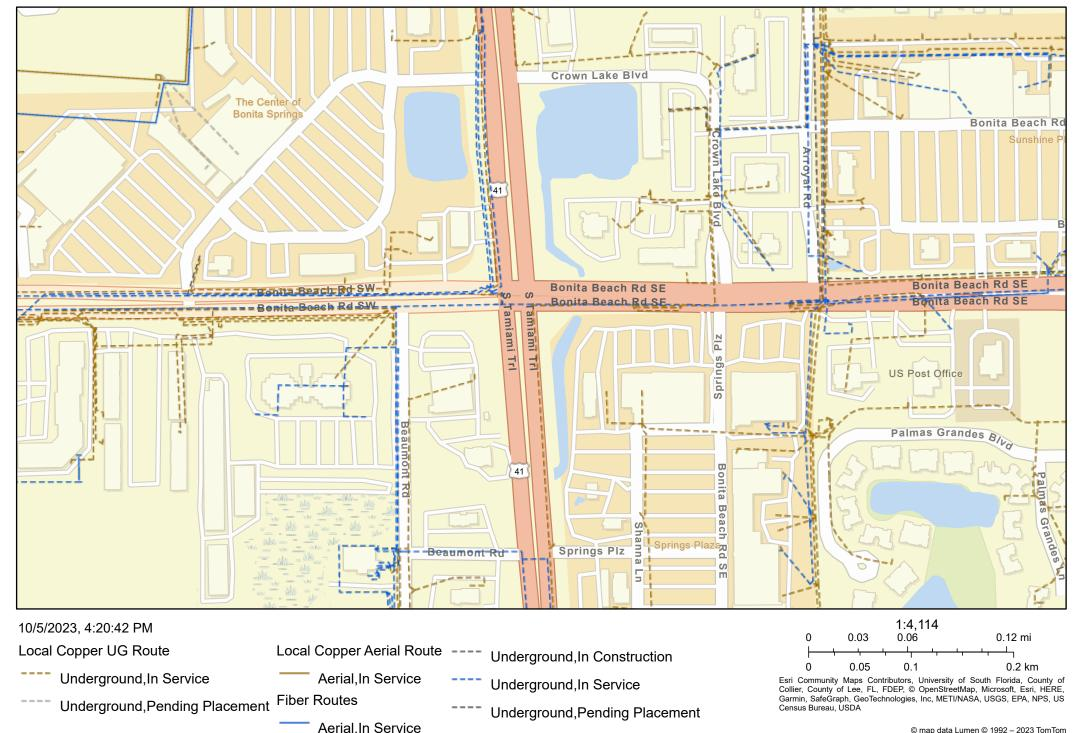
Thank you.

Jessica Cruz UTILITY COORDINATOR

INWOOD CONSULTING ENGINEERS 3000 Dovera Dr., Suite 200, Oviedo, FL 32765 P: 407-971-8850 inwoodinc.com

This communication is the property of Lumen Technologies and may contain confidential or privileged information. Unauthorized use of this communication is strictly prohibited and may be unlawful. If you have received this communication in error, please immediately notify the sender by reply e-mail and destroy all copies of the communication and any attachments.

LUMEN Relocate Utility Map



© map data Lumen © 1992 - 2023 TomTom

INTERNAL USE ONLY: This map data is for internal LUMEN use only and is NOT to be disseminated outside of LUMEN without authorization from RISK MANAGEMENT. Dissemination of this data outside of LUMEN without authorization of company policy

CenturyLink – National (L3)

Jessica Cruz

From:	Dingman, Leslie <leslie.dingman@lumen.com></leslie.dingman@lumen.com>
Sent:	Thursday, October 5, 2023 5:32 PM
То:	Jessica Cruz
Cc:	Melonie Schwartz
Subject:	NO LEVEL 3 FACILITIES: FPID: 444321-1 US 41 at Bonita Beach Rd PD&E Study - UTILITY
	RESPONSE REQUIRED

Date: 10/5/2023 Attn: Jessica Cruz

Important Notice – Centurylink Communications, LLC and Level 3 Communications, LLC have rebranded and are now Lumen.

Thank you for your project notification. We have reviewed your utility notice dated 09/27/2023 regarding the US 41 at Bonita Beach Rd ("Project"). In response to your inquiry please see below.

Level 3 does not have facilities within your proposed construction area.

Please contact your <u>State One Call</u> prior to construction service (click link for state specific requirements).

Any changes or additions to the project plans or parameters should be submitted to <u>relocations@lumen.com</u>. Note: the location(s) of facilities shown on drawings you receive from us, are only approximate. We hereby disclaim any responsibility for the accuracy of this information. Please reference the file number **P-488366 SW FL** with any future communications.

Thank you for your cooperation!

Leslie Dingman Business Analyst Network Relocations

We have combined!! To better serve everyone, there is now a single email inbox. Please add <u>relocations@lumen.com</u> to your contacts list for inquiries, updates, and use it for all future notifications.

From: Jessica Cruz <jcruz@inwoodinc.com>

Sent: Wednesday, September 27, 2023 9:39 AM

To: Azuri, Francisco <francisco.azuri@lumen.com>; relocations <relocations@centurylink.com>;

matt.feeney@cityofbonitasprings.org; daryl.walk@cityofbonitasprings.com; connie.dibruno@cityofbonitasprings.org; xavier_medina@comcast.com; CENFLR-NFL_Construction@comcast.com; Michael.Martinez@fpl.com; Mcjunkin, Chris <Chris.Mcjunkin@fpl.com>; craig.ledbetter@flp.com; Junior.adams@Hotwirecommunication.com; Wood, Darrin <DWood@leegov.com>; MPadgett@leegov.com; JFencil@leegov.com; KESmith@tecoenergy.com Cc: Melonie Schwartz <mschwartz@inwoodinc.com>

Subject: FPID: 444321-1 US 41 at Bonita Beach Rd PD&E Study - UTILITY RESPONSE REQUIRED

CAUTION: This email originated outside of Lumen Technologies. Do not click links or open attachments unless you recognize the sender and know the content is safe.

Good morning everyone,

This contact is being done completely electronically, but if you need anything in a hard copy format or an electronic copy of the plans, please let me know.

FP ID: 444321-1-22-01 SR: US 41 County: Lee Description: US 41 at Bonita Beach Rd Intersection Improvements Study

Inwood Consulting Engineers has been selected to represent the Florida Department of Transportation in utility coordination between the Department and your agency on the above referenced project. Please address all correspondence, verbal and written to Inwood.

In an effort to better coordinate the selection of intersection alternatives and their impact on utilities, I am providing (attached) for your review the project base maps to be used to identify your existing facilities on the project.

I am requesting you to provide/prepare a rough cost estimate for relocation of your facilities (per mile basis is acceptable), indicating the impact you anticipate with your facilities. Also, please mark up and return one (1) set of maps indicating the location, size and type, etc., of your existing and proposed facilities. The mark-up should also identify all known **EASEMENTS** or other lands of ownership rights. If your company does not have any facilities within the project limits, you may respond to this email stating this fact.

In your correspondence to my office, please make reference to the FPID, county road number, and description as listed above. This information will need to be returned by **Friday, October 6, 2023**.

Thank you for your cooperation. The Department will make sure the information, which you have furnished, will be considered prior to establishing future corridor(s). Please feel free to contact me or Mrs. Melonie Schwartz (407-242-4981 | mschwartz@inwoodinc.com) should you have any questions regarding the project or need any additional information.

Thank you.

Jessica Cruz UTILITY COORDINATOR

INWOOD CONSULTING ENGINEERS 3000 Dovera Dr., Suite 200, Oviedo, FL 32765 P: 407-971-8850 inwoodinc.com

This communication is the property of Lumen Technologies and may contain confidential or privileged information. Unauthorized use of this communication is strictly prohibited and may be unlawful. If you have received this communication in error, please immediately notify the sender by reply e-mail and destroy all copies of the communication and any attachments.

City of Bonita Springs

Jessica Cruz

From:	Joel Langaney <joel.langaney@cityofbonitasprings.org></joel.langaney@cityofbonitasprings.org>
Sent:	Thursday, October 5, 2023 3:29 PM
То:	Jessica Cruz
Cc:	Kimberly Walters
Subject:	RE: FPID: 444321-1 US 41 at Bonita Beach Rd PD&E Study - UTILITY RESPONSE REQUIRED
Attachments:	444321-1 US 41 at Bonita Beach Rd PDE Base Maps-Marked.pdf; US_41_Landscape-As builds-@-BBR_n_Imp_R.pdf

Hi Jessica,

Find attached requested info. The price to replace all infrastructure along US-41 would be roughly \$532,361 per mile. Regards,

Joel Langaney

Project Manager City of Bonita Springs 9101 Bonita Beach Road Bonita Springs Florida 34135 Off: (239) 949-6242 Fax: (239) 949-6245 www.cityofbonitasprings.org

From: Kimberly Walters <Kimberly.Walters@cityofbonitasprings.org>
Sent: Wednesday, September 27, 2023 10:55 AM
To: Joel Langaney <joel.langaney@cityofbonitasprings.org>
Subject: FW: FPID: 444321-1 US 41 at Bonita Beach Rd PD&E Study - UTILITY RESPONSE REQUIRED

Please keep in mind that the deadline is Oct 6.

Thank you,

Kímberly D Walters

Executive Assistant to the Assistant City Manager and Public Works Department City of Bonita Springs 9101 Bonita Beach Road Bonita Springs, FL 34135 (239) 949-6243 www.cityofbonitasprings.org



From: Jessica Cruz <jcruz@inwoodinc.com>

Sent: Wednesday, September 27, 2023 10:39 AM

To: francisco.azuri@lumen.com; relocations@lumen.com; Matt Feeney <<u>matt.feeney@cityofbonitasprings.org</u>>; daryl.walk@cityofbonitasprings.com; Connie DiBruno <<u>connie.dibruno@cityofbonitasprings.org</u>>; <u>xavier_medina@comcast.com; CENFLR-NFL_Construction@comcast.com; Michael.Martinez@fpl.com</u>; Mcjunkin, Chris <<u>Chris.Mcjunkin@fpl.com</u>>; craig.ledbetter@flp.com; Junior.adams@Hotwirecommunication.com; Wood, Darrin <<u>DWood@leegov.com</u>>; MPadgett@leegov.com; JFencil@leegov.com; KESmith@tecoenergy.com Cc: Melonie Schwartz <<u>mschwartz@inwoodinc.com</u>> Subject: FPID: 444321-1 US 41 at Bonita Beach Rd PD&E Study - UTILITY RESPONSE REQUIRED

Good morning everyone,

This contact is being done completely electronically, but if you need anything in a hard copy format or an electronic copy of the plans, please let me know.

FP ID: 444321-1-22-01 SR: US 41 County: Lee Description: US 41 at Bonita Beach Rd Intersection Improvements Study

Inwood Consulting Engineers has been selected to represent the Florida Department of Transportation in utility coordination between the Department and your agency on the above referenced project. Please address all correspondence, verbal and written to Inwood.

In an effort to better coordinate the selection of intersection alternatives and their impact on utilities, I am providing (attached) for your review the project base maps to be used to identify your existing facilities on the project.

I am requesting you to provide/prepare a rough cost estimate for relocation of your facilities (per mile basis is acceptable), indicating the impact you anticipate with your facilities. Also, please mark up and return one (1) set of maps indicating the location, size and type, etc., of your existing and proposed facilities. The mark-up should also identify all known **EASEMENTS** or other lands of ownership rights. If your company does not have any facilities within the project limits, you may respond to this email stating this fact.

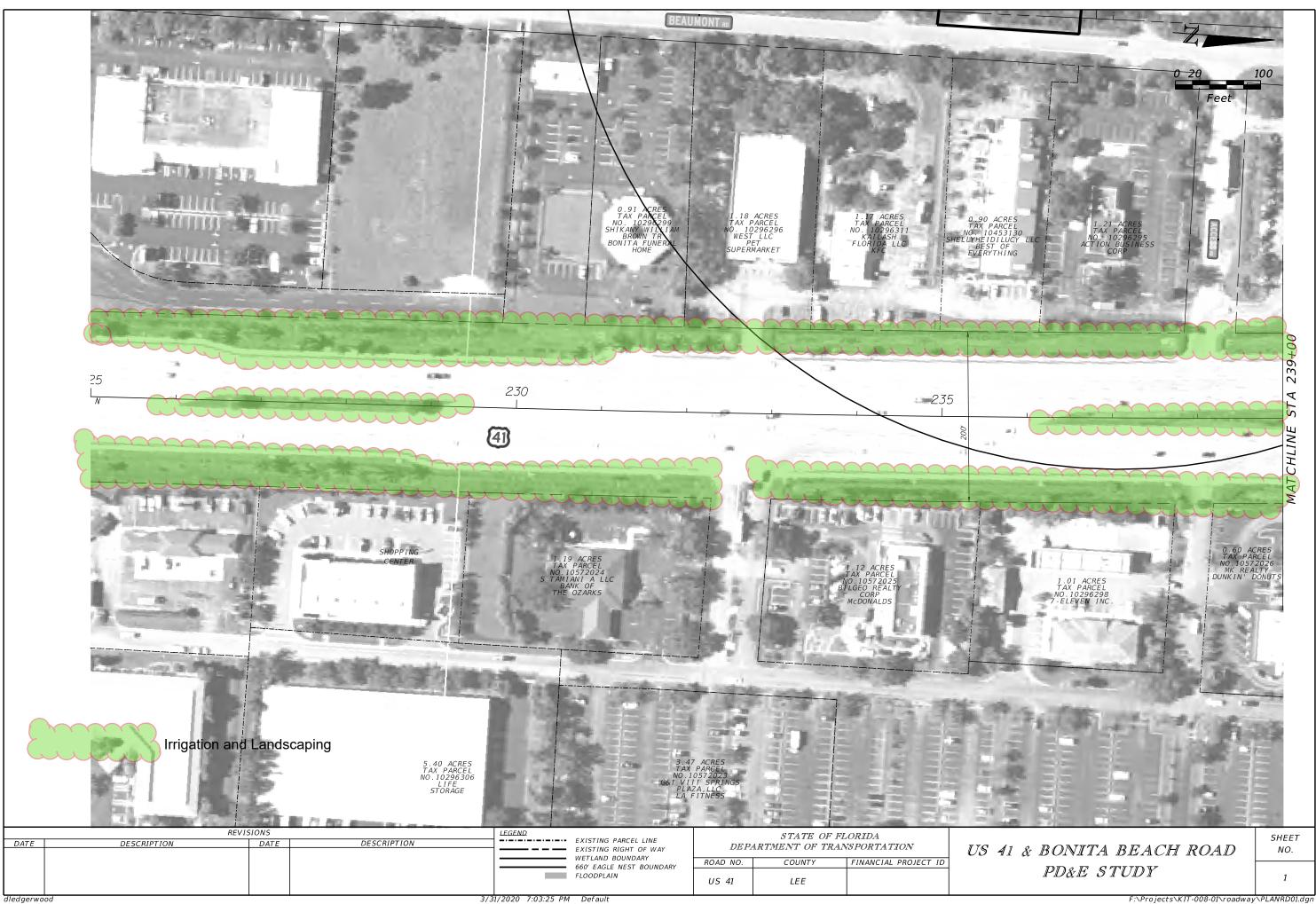
In your correspondence to my office, please make reference to the FPID, county road number, and description as listed above. This information will need to be returned by **Friday, October 6, 2023**.

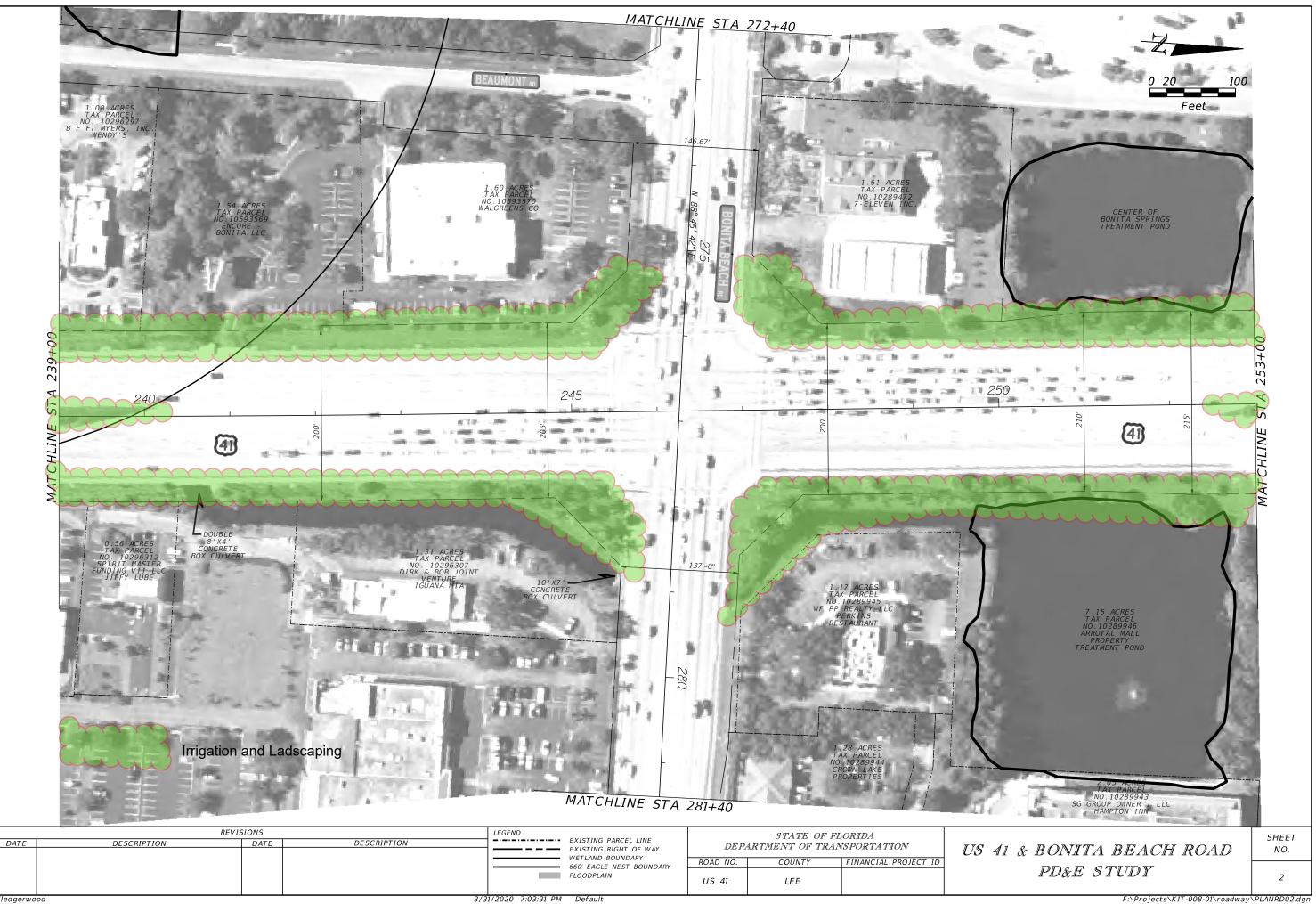
Thank you for your cooperation. The Department will make sure the information, which you have furnished, will be considered prior to establishing future corridor(s). Please feel free to contact me or Mrs. Melonie Schwartz (407-242-4981 | <u>mschwartz@inwoodinc.com</u>) should you have any questions regarding the project or need any additional information.

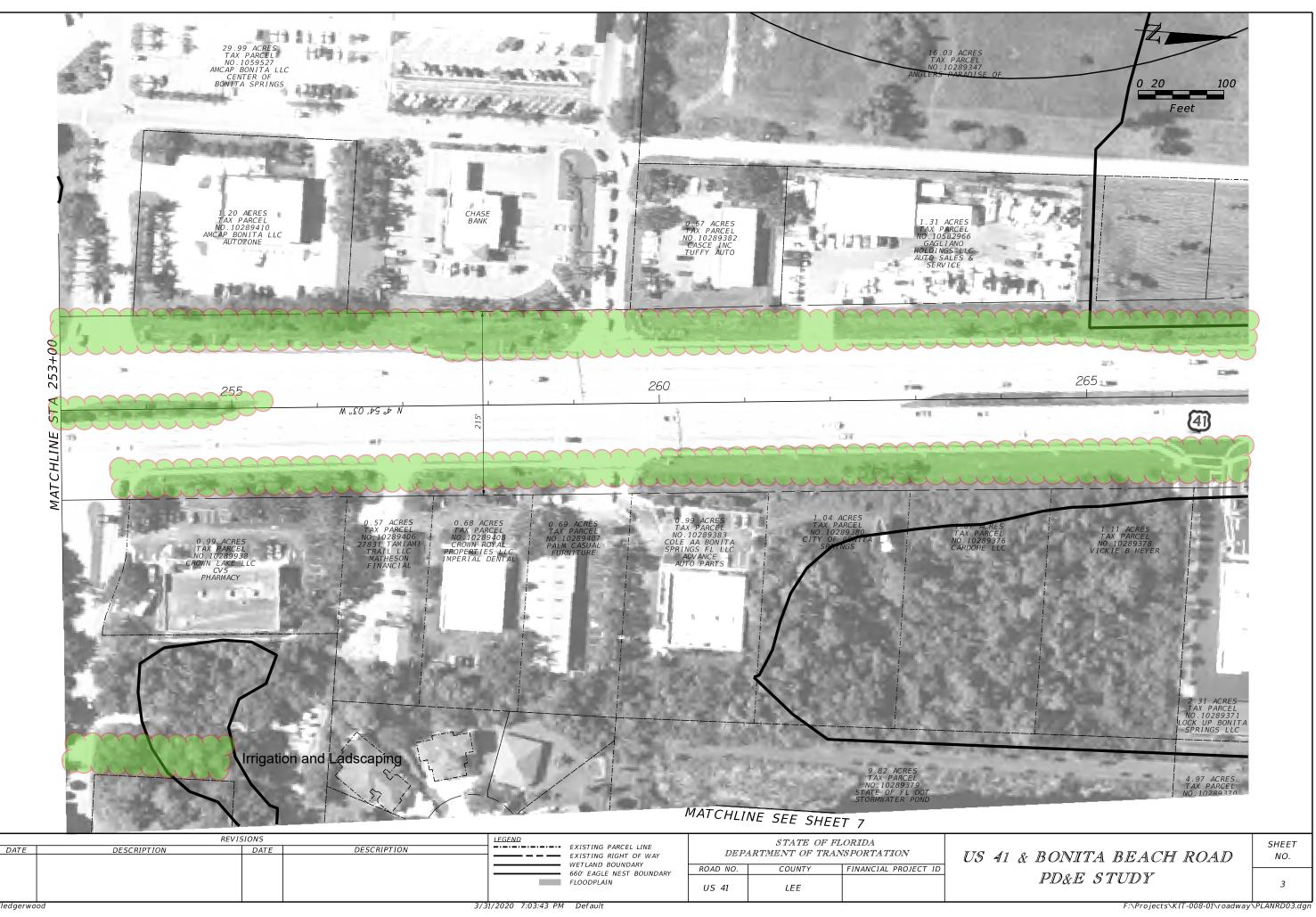
Thank you.

Jessica Cruz UTILITY COORDINATOR


INWOOD CONSULTING ENGINEERS 3000 Dovera Dr., Suite 200, Oviedo, FL 32765 P: 407-971-8850 inwoodinc.com





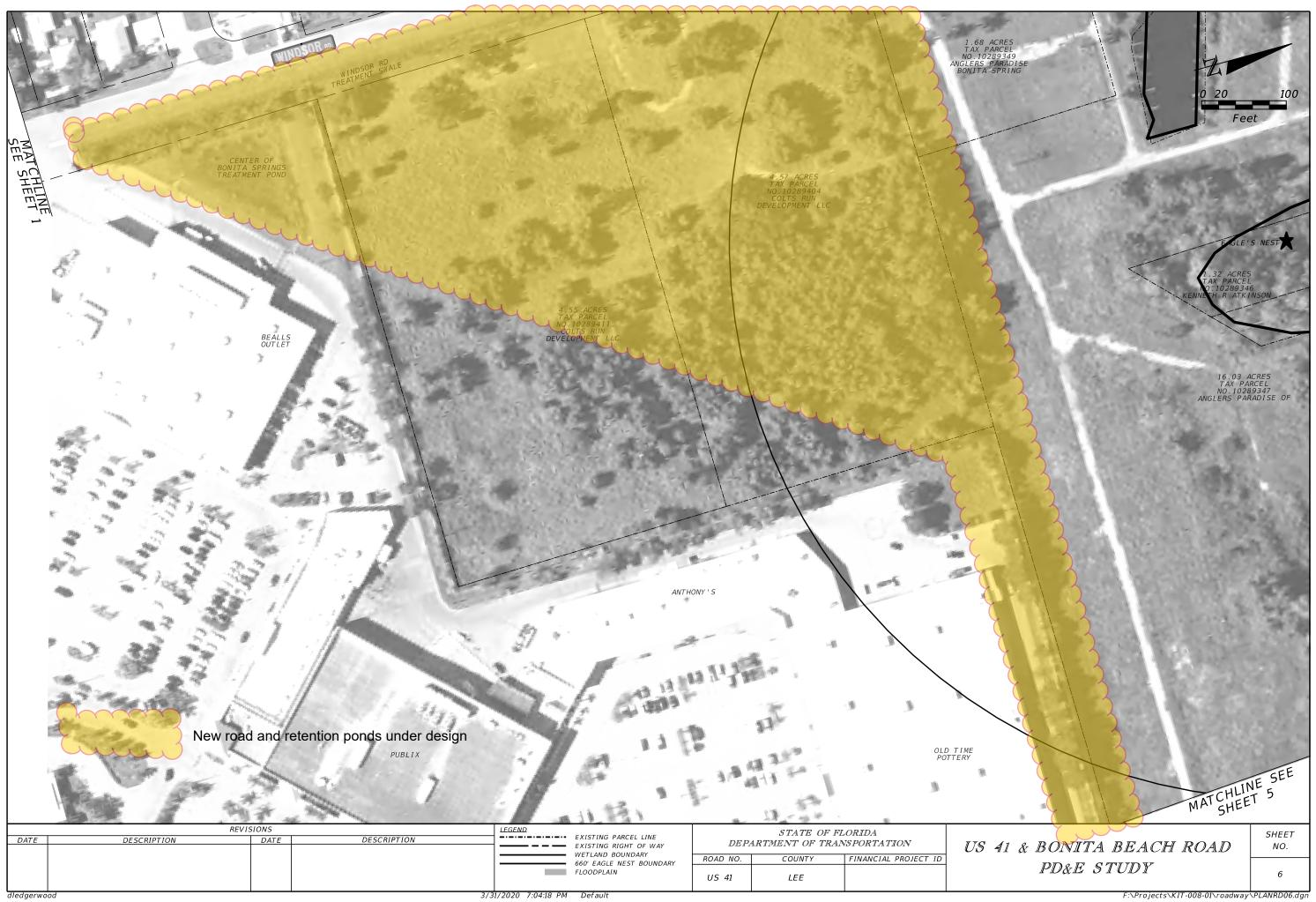


	29.99 ACRES TAX PARCEL MO: 1039527 AMCAP BONITA SPRINGS		Elder Composition of the second	DR EDA MUNITY ANK
DATE DESCRIPTION	SIONS	LEGEND EXISTING PARCEL LINE LEGEND EXISTING PARCEL LINE	LLOWING COLOR CODE: MOVED MAIN OOSED STATE OF FLORIDA DEPARTMENT OF TRANSPORT	
dledgerwood	3/	500 EAGLE NEST BOONDANT FLOODPLAIN (31/2020 7:03:55 PM Default	US 41 LEE	



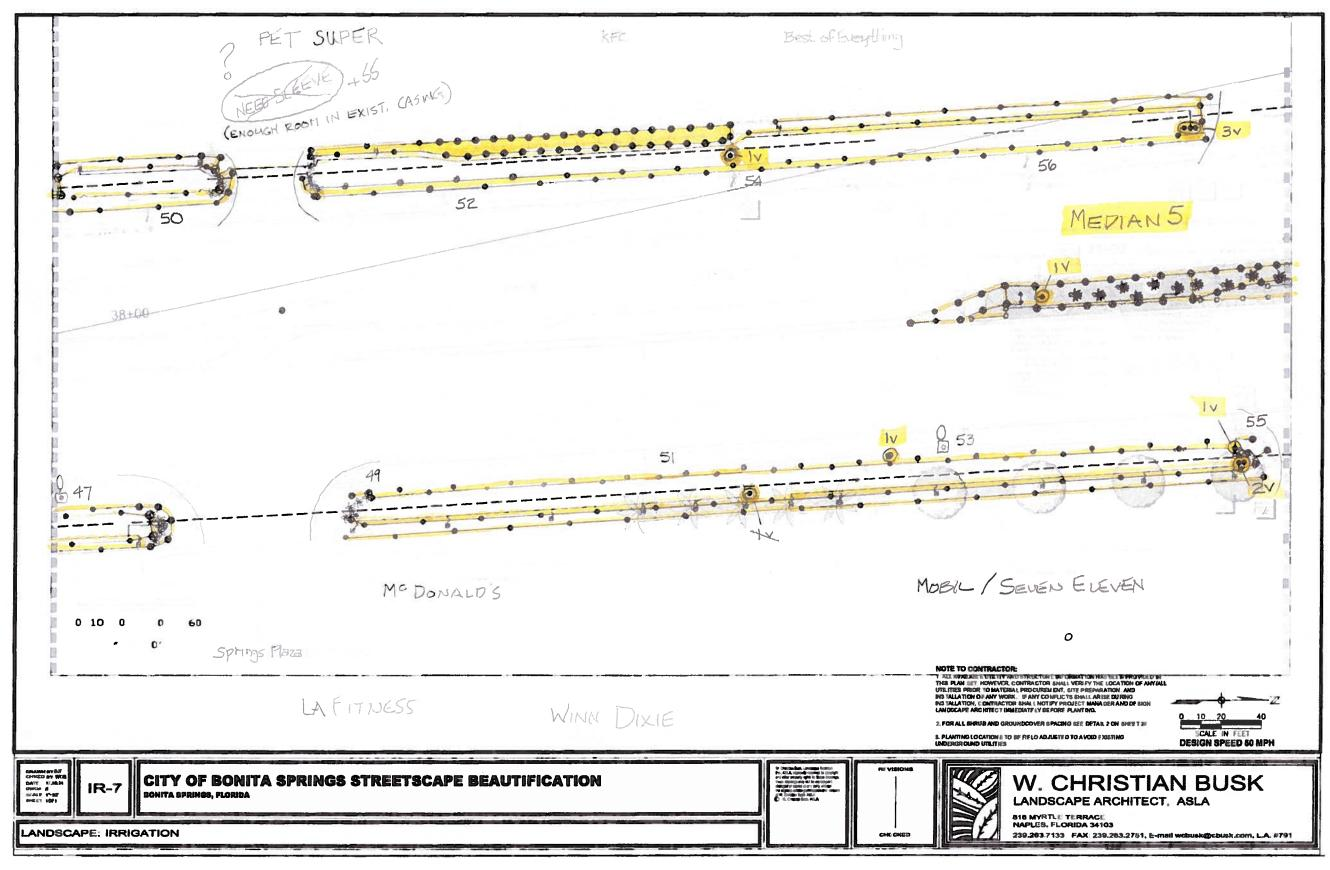


dledgerwood



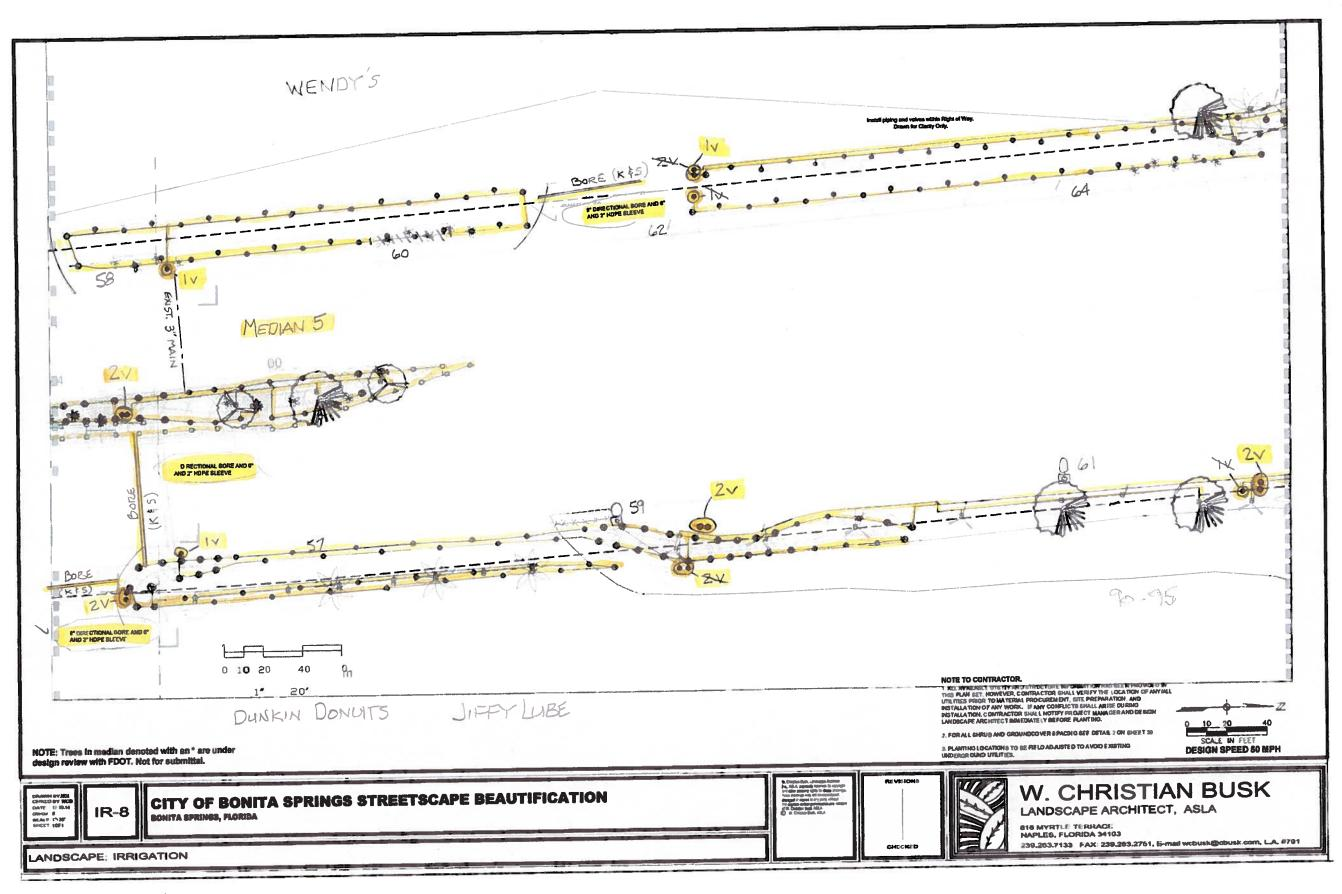


3/31/2020 7:04:26 PM Default



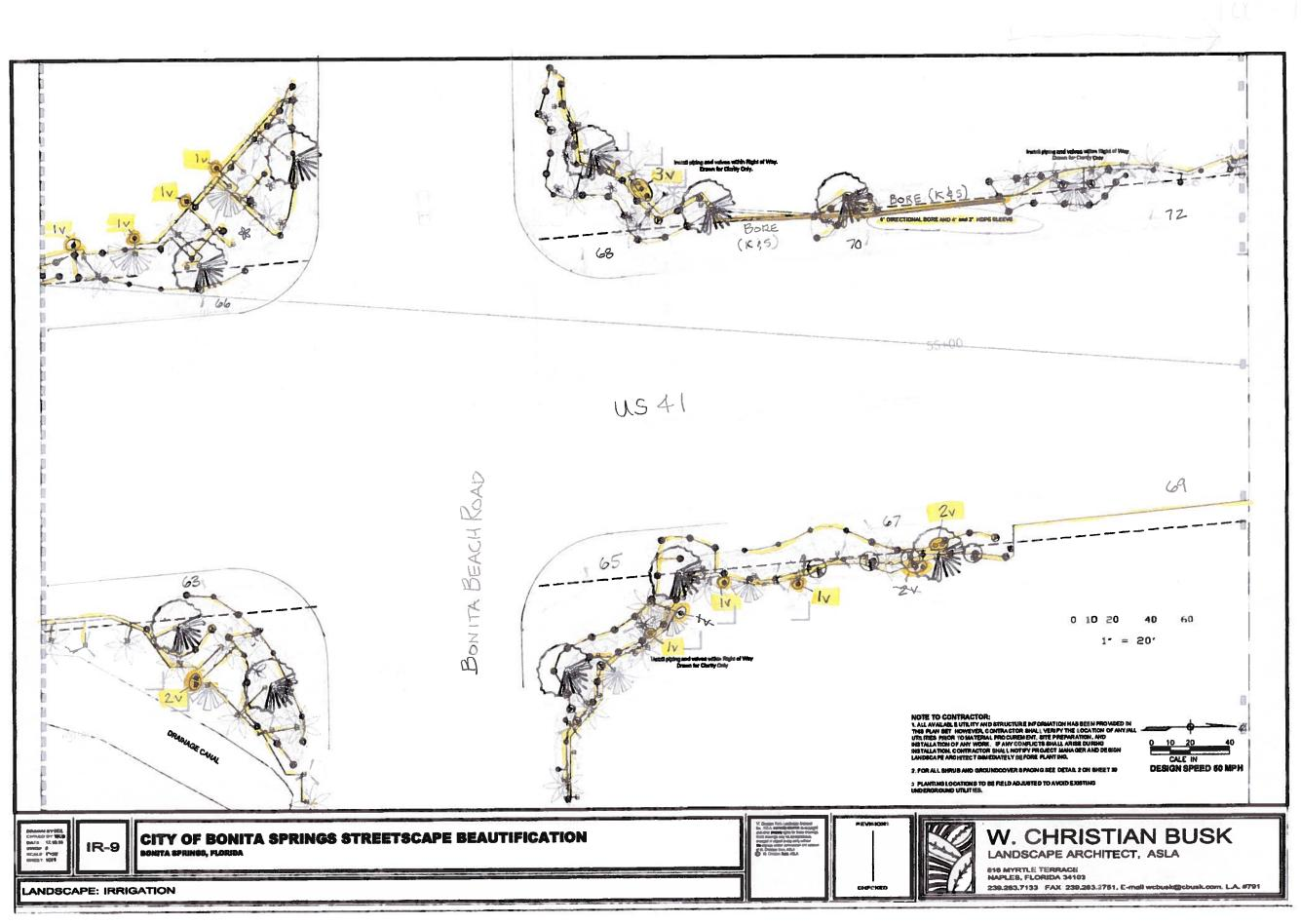
V=9

.



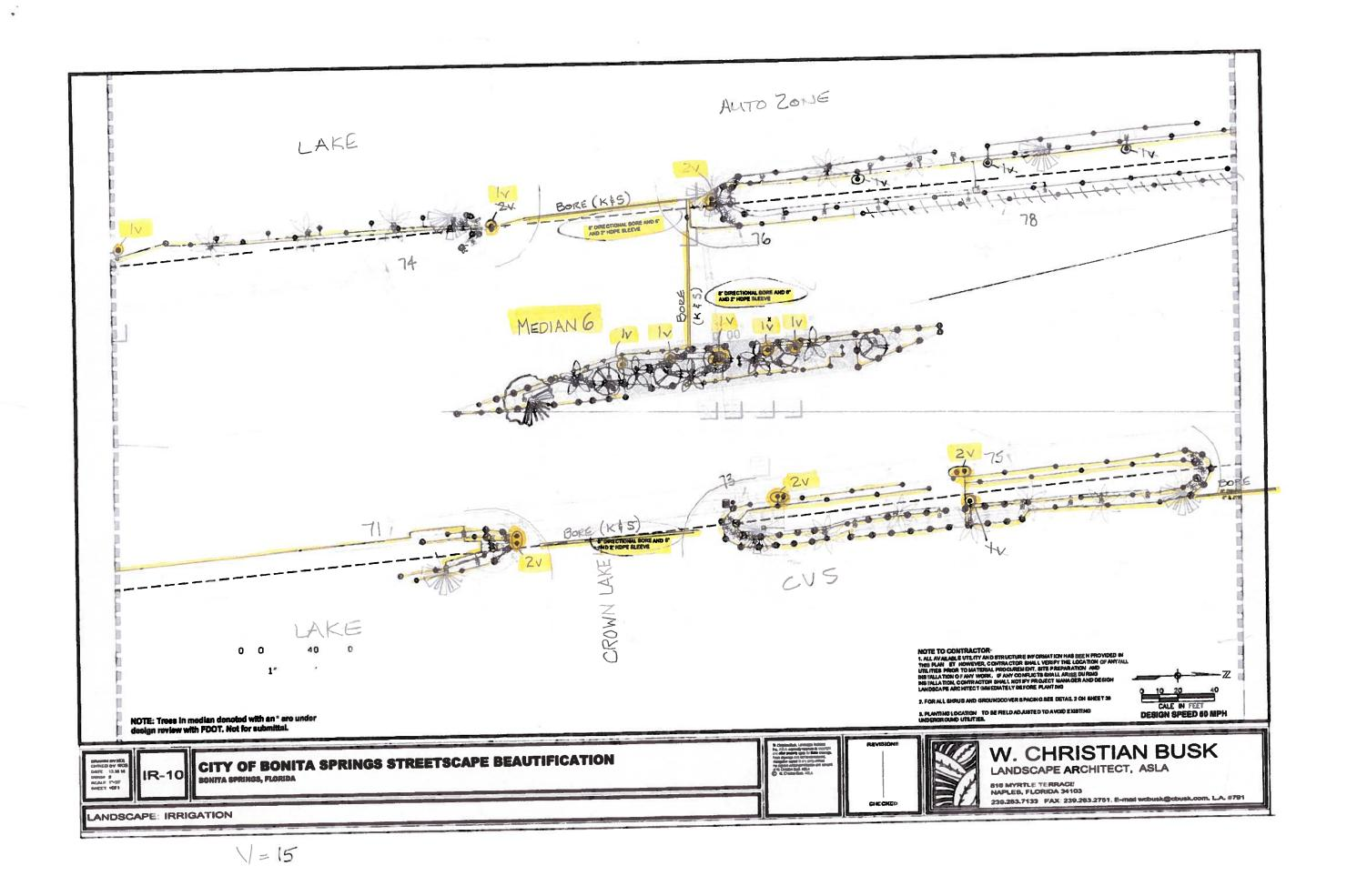
V= []

÷

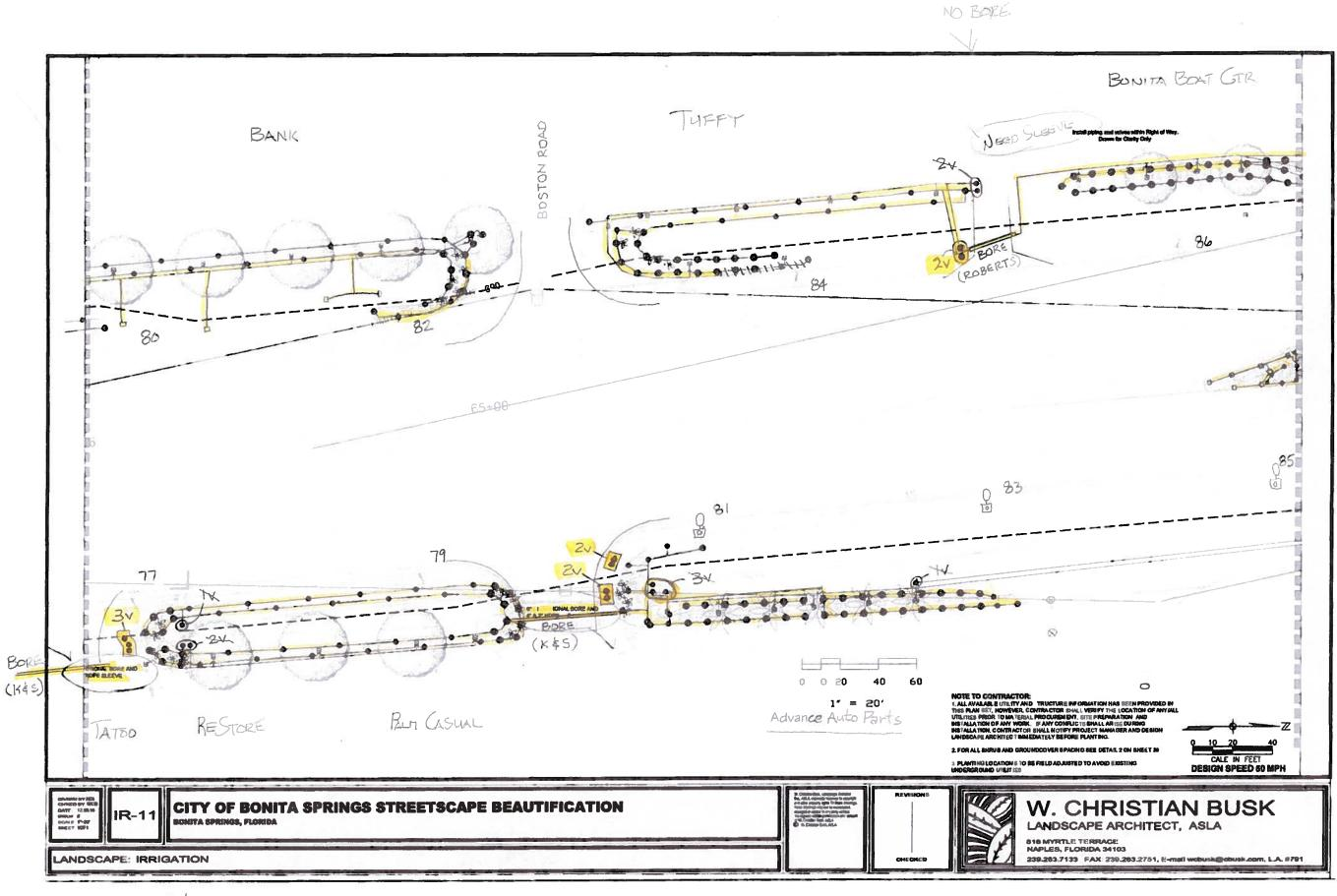


V = |4|

:

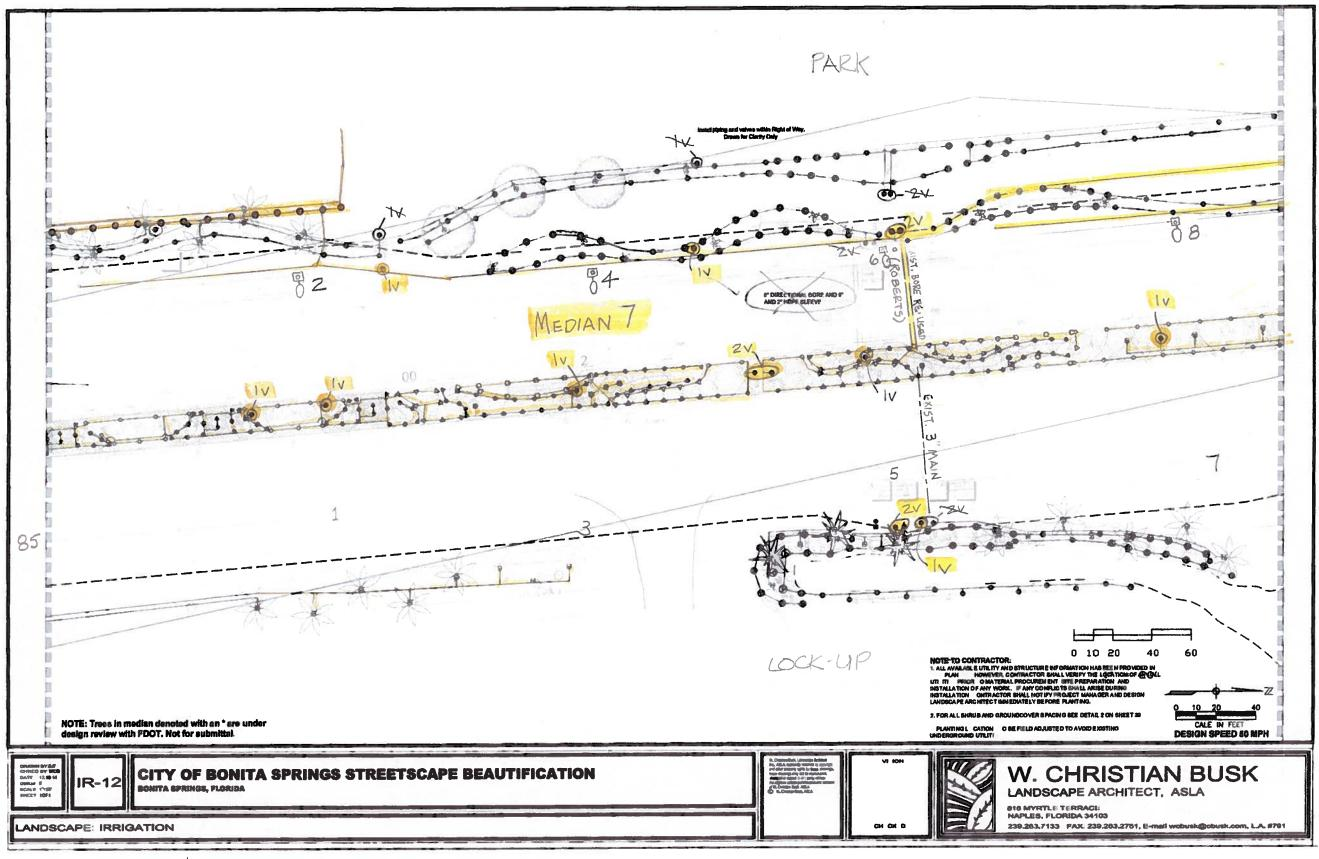


:*

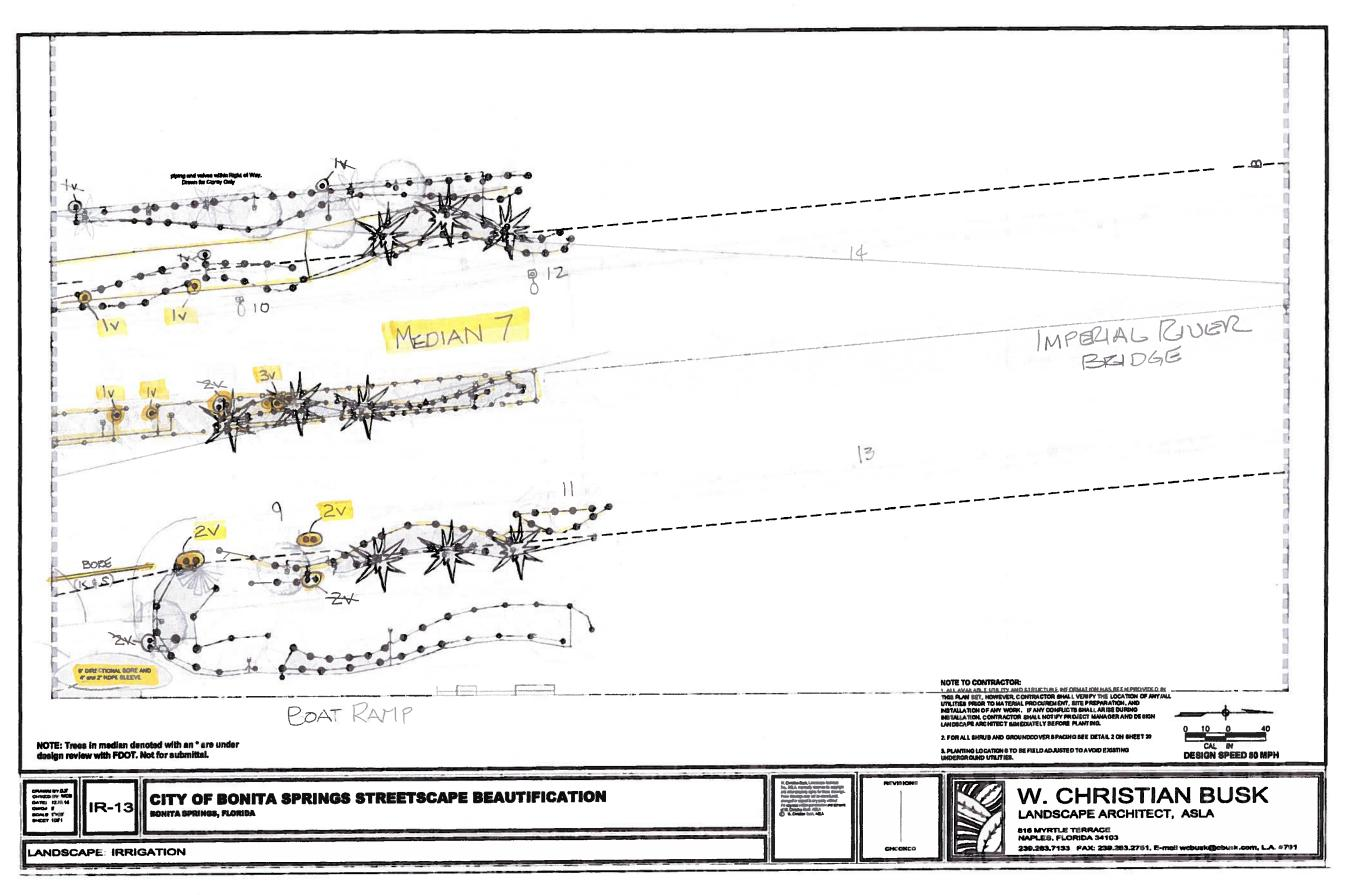


1=9

1



V=13



V= \\

τ."

、、

Comcast Communications

Jessica Cruz

From:	Medina, Xavier <xavier_medina@comcast.com></xavier_medina@comcast.com>
Sent:	Thursday, October 19, 2023 8:21 AM
То:	Jessica Cruz
Cc:	Plank, Christopher; Ziemski, Dallas (Contractor); Melonie Schwartz
Subject:	RE: FPID: 444321-1 US 41 at Bonita Beach Rd PD&E Study - UTILITY RESPONSE REQUIRED
Attachments:	444321-1 US 41 at Bonita Beach Rd PDE Base Maps - Comcast.pdf

Jessica,

Comcast has existing aerial and underground facilities within the project limits. The plans provided are very preliminary and do not show the extent of the proposed construction. The engineer should be able to use the exhibits created to depict your facilities correctly on their future construction plans. At that time we will be able to identify any potential conflicts more accurately.

Please use the attached plans for any future meetings and/or discussions regarding your involvement.

Let me know if you have any questions, concerns, or need additional information as the project moves forward.

Thank You,

Xavier Medina

Specl 2, Construction 12600 Westlinks Drive, #4 FT. Myers, FL 33913 239-205-0469 - M 239-671-5713 - O



From: Jessica Cruz < jcruz@inwoodinc.com> Sent: Monday, October 16, 2023 9:04 AM To: Medina, Xavier <Xavier_Medina@comcast.com>; Dundas, Lynn <LYNN_DUNDAS@comcast.com> Cc: McKenna, Liam <Liam_McKenna@comcast.com>; Plank, Christopher <Christopher_Plank@comcast.com>; Ziemski, Dallas (Contractor) <Dallas_Ziemski@comcast.com>; Melonie Schwartz <mschwartz@inwoodinc.com>; Lescrynski, David <David Lescrynski@comcast.com>

Subject: [EXTERNAL] RE: FPID: 444321-1 US 41 at Bonita Beach Rd PD&E Study - UTILITY RESPONSE REQUIRED

Good morning Xavier,

This is a reminder that the Comcast markups are due this week by October 19th. This is a high-priority project and a response is needed. Please let me know if you have any questions.

Thanks,

Jessica Cruz UTILITY COORDINATOR

INWOOD CONSULTING ENGINEERS 3000 Dovera Dr., Suite 200, Oviedo, FL 32765 P: 407-971-8850 inwoodinc.com

From: Medina, Xavier <<u>Xavier_Medina@comcast.com</u>>
Sent: Monday, October 2, 2023 3:27 PM
To: Jessica Cruz <<u>jcruz@inwoodinc.com</u>>; Dundas, Lynn <<u>LYNN_DUNDAS@comcast.com</u>>
Cc: McKenna, Liam <<u>Liam_McKenna@comcast.com</u>>; Plank, Christopher <<u>Christopher_Plank@comcast.com</u>>; Ziemski, Dallas (Contractor) <<u>Dallas_Ziemski@comcast.com</u>>; Melonie Schwartz <<u>mschwartz@inwoodinc.com</u>>; Lescrynski, David <<u>David_Lescrynski@comcast.com</u>>; Melonie Study - UTILITY RESPONSE REQUIRED

Jessica,

This is currently with our engineering department and usually takes 3 weeks for completion.

It's set to be completed by October 19th.

Regards,

Xavier Medina

Specl 2, Construction 12600 Westlinks Drive, #4 FT. Myers, FL 33913 239-205-0469 – M 239-671-5713 – O



From: Jessica Cruz <<u>jcruz@inwoodinc.com</u>> Sent: Monday, October 2, 2023 11:29 AM To: Dundas, Lynn <<u>LYNN_DUNDAS@comcast.com</u>> Cc: McKenna, Liam <<u>Liam_McKenna@comcast.com</u>>; Plank, Christopher <<u>Christopher_Plank@comcast.com</u>>; Ziemski, Dallas (Contractor) <<u>Dallas_Ziemski@comcast.com</u>>; Melonie Schwartz <<u>mschwartz@inwoodinc.com</u>>; [CHQ --SWFL_Betterments] <<u>SWFL_Betterments@Comcast.com</u>> Subject: [EXTERNAL] RE: FPID: 444321-1 US 41 at Bonita Beach Rd PD&E Study - UTILITY RESPONSE REQUIRED

Good morning Lynn,

This is a reminder that a set of marked plans and an estimate for relocation costs are due this Friday, October 6th, 2023. More information is available in the email below. Please, let me know if you have any questions.

Thanks,

Jessica Cruz UTILITY COORDINATOR

INWOOD CONSULTING ENGINEERS 3000 Dovera Dr., Suite 200, Oviedo, FL 32765 P: 407-971-8850 <u>inwoodinc.com</u>

From: Dundas, Lynn <LYNN_DUNDAS@comcast.com>
Sent: Thursday, September 28, 2023 10:23 AM
To: Jessica Cruz <jcruz@inwoodinc.com>
Cc: McKenna, Liam <Liam McKenna@comcast.com>; Plank, Christopher <<u>Christopher_Plank@comcast.com</u>>; Ziemski,
Dallas (Contractor) <<u>Dallas Ziemski@comcast.com</u>>
Subject: RE: FPID: 444321-1 US 41 at Bonita Beach Rd PD&E Study - UTILITY RESPONSE REQUIRED

Jessica

I have forwarded this over to the Coordinator who handles this area, Dallas and also added him to this email. In the future you can email any requests you to our Distro list @ <u>SWFL_Betterments@comcast.com</u>

Thank you Lynn Dundas Construction Specialist II 3010 Herring Dr sebring fl 33870 www.Lynn Dundas@Comcast.com



From: McKenna, Liam <Liam McKenna@cable.comcast.com>
Sent: Wednesday, September 27, 2023 11:09 AM
To: Jessica Cruz <jcruz@inwoodinc.com>; Plank, Christopher <<u>Christopher Plank@cable.comcast.com</u>>; Dundas, Lynn
<<u>LYNN DUNDAS@comcast.com</u>>
Subject: RE: FPID: 444321-1 US 41 at Bonita Beach Rd PD&E Study - UTILITY RESPONSE REQUIRED

Jessica, Please remove <u>CENFLR-NFL Construction@comcast.com</u> and myself from this email chain as Lee County is not part of the North Florida Market. Chris / Lynn, Please provide the correct email for Inwood to send future plans for your area.

Liam Mc Kenna North Florida Construction Supervisor 8130 CR44 Leg A Leesburg Florida 34788

Office Phone - 904-362-5141

From: Jessica Cruz <<u>jcruz@inwoodinc.com</u>> Sent: Wednesday, September 27, 2023 10:39 AM To: <u>francisco.azuri@lumen.com</u>; <u>relocations@lumen.com</u>; <u>matt.feeney@cityofbonitasprings.org</u>; <u>daryl.walk@cityofbonitasprings.com</u>; <u>connie.dibruno@cityofbonitasprings.org</u>; Medina, Xavier <<u>xavier_medina@comcast.com</u>>; [CENFLR-NFL Construction] <<u>CENFLR-NFL_Construction@comcast.com</u>>; <u>Michael.Martinez@fpl.com</u>; Mcjunkin, Chris <<u>Chris.Mcjunkin@fpl.com</u>>; <u>craig.ledbetter@flp.com</u>; <u>Junior.adams@Hotwirecommunication.com</u>; Wood, Darrin <<u>DWood@leegov.com</u>>; <u>MPadgett@leegov.com</u>; <u>JFencil@leegov.com</u>; <u>KESmith@tecoenergy.com</u> **Cc:** Melonie Schwartz <<u>mschwartz@inwoodinc.com</u>>

Subject: [EXTERNAL] FPID: 444321-1 US 41 at Bonita Beach Rd PD&E Study - UTILITY RESPONSE REQUIRED

Good morning everyone,

This contact is being done completely electronically, but if you need anything in a hard copy format or an electronic copy of the plans, please let me know.

FP ID: 444321-1-22-01 SR: US 41 County: Lee Description: US 41 at Bonita Beach Rd Intersection Improvements Study

Inwood Consulting Engineers has been selected to represent the Florida Department of Transportation in utility coordination between the Department and your agency on the above referenced project. Please address all correspondence, verbal and written to Inwood.

In an effort to better coordinate the selection of intersection alternatives and their impact on utilities, I am providing (attached) for your review the project base maps to be used to identify your existing facilities on the project.

I am requesting you to provide/prepare a rough cost estimate for relocation of your facilities (per mile basis is acceptable), indicating the impact you anticipate with your facilities. Also, please mark up and return one (1) set of maps indicating the location, size and type, etc., of your existing and proposed facilities. The mark-up should also identify all known **EASEMENTS** or other lands of ownership rights. If your company does not have any facilities within the project limits, you may respond to this email stating this fact.

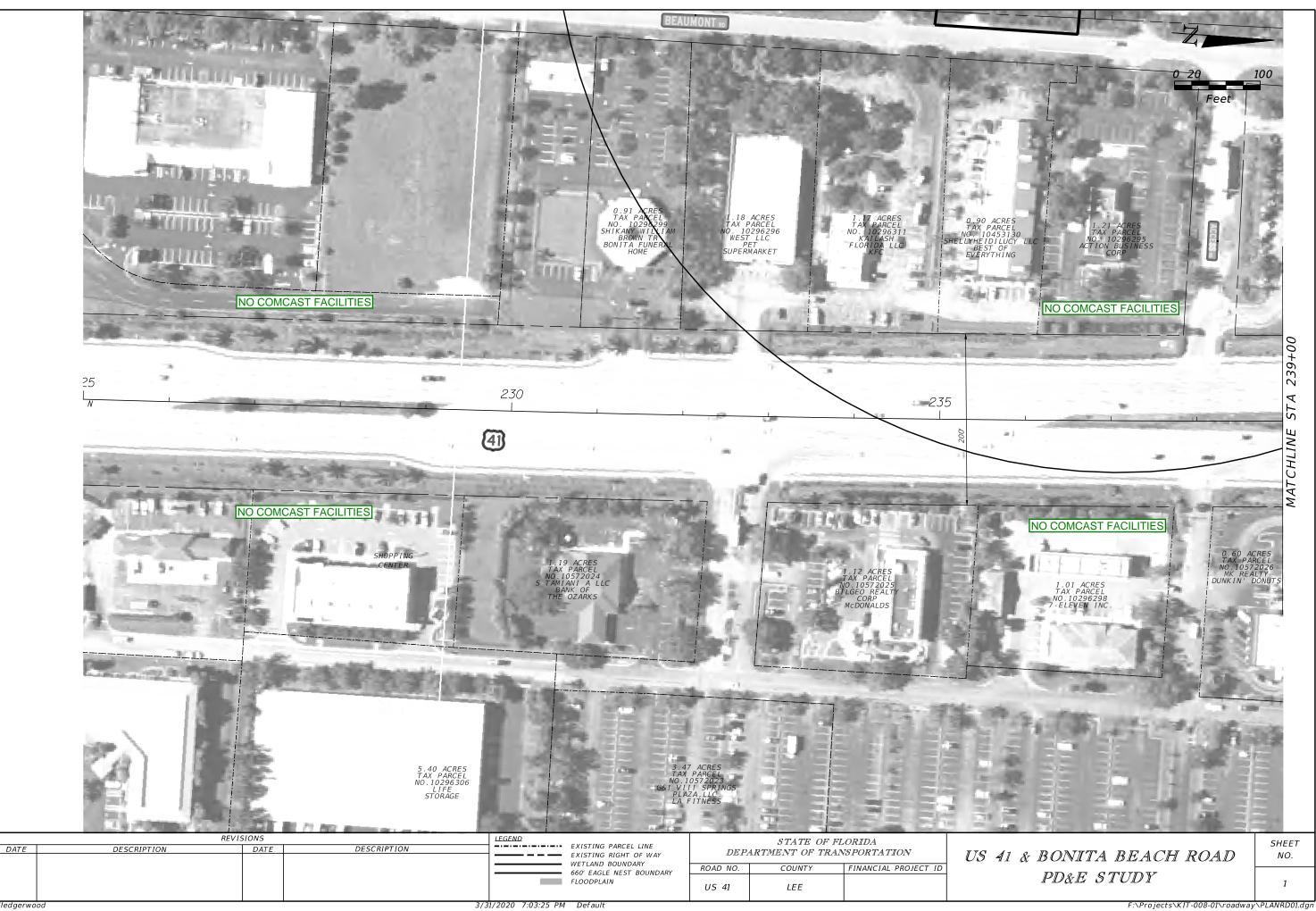
In your correspondence to my office, please make reference to the FPID, county road number, and description as listed above. This information will need to be returned by **Friday, October 6, 2023**.

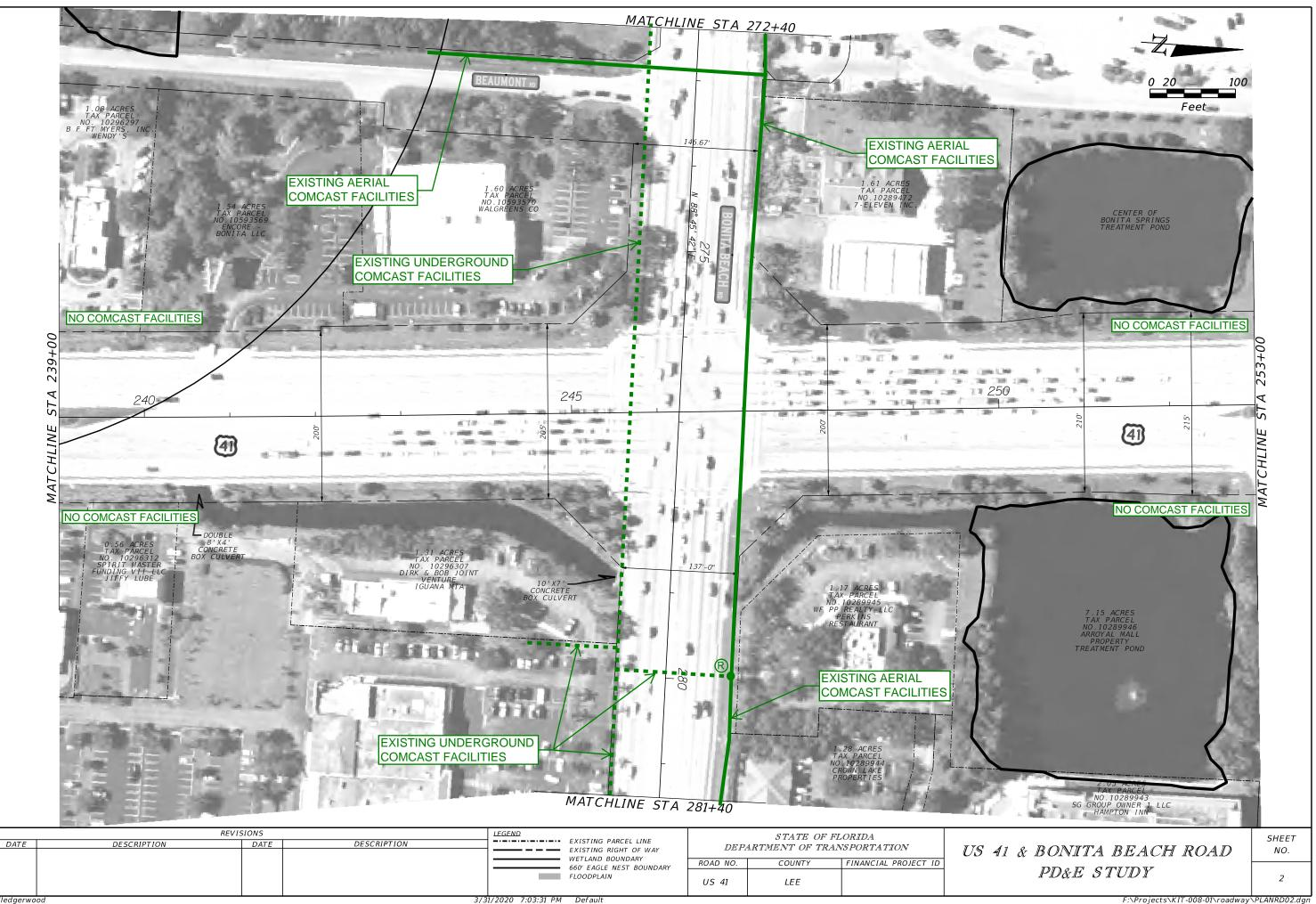
Thank you for your cooperation. The Department will make sure the information, which you have furnished, will be considered prior to establishing future corridor(s). Please feel free to contact me or Mrs. Melonie Schwartz (407-242-4981 | <u>mschwartz@inwoodinc.com</u>) should you have any questions regarding the project or need any additional information.

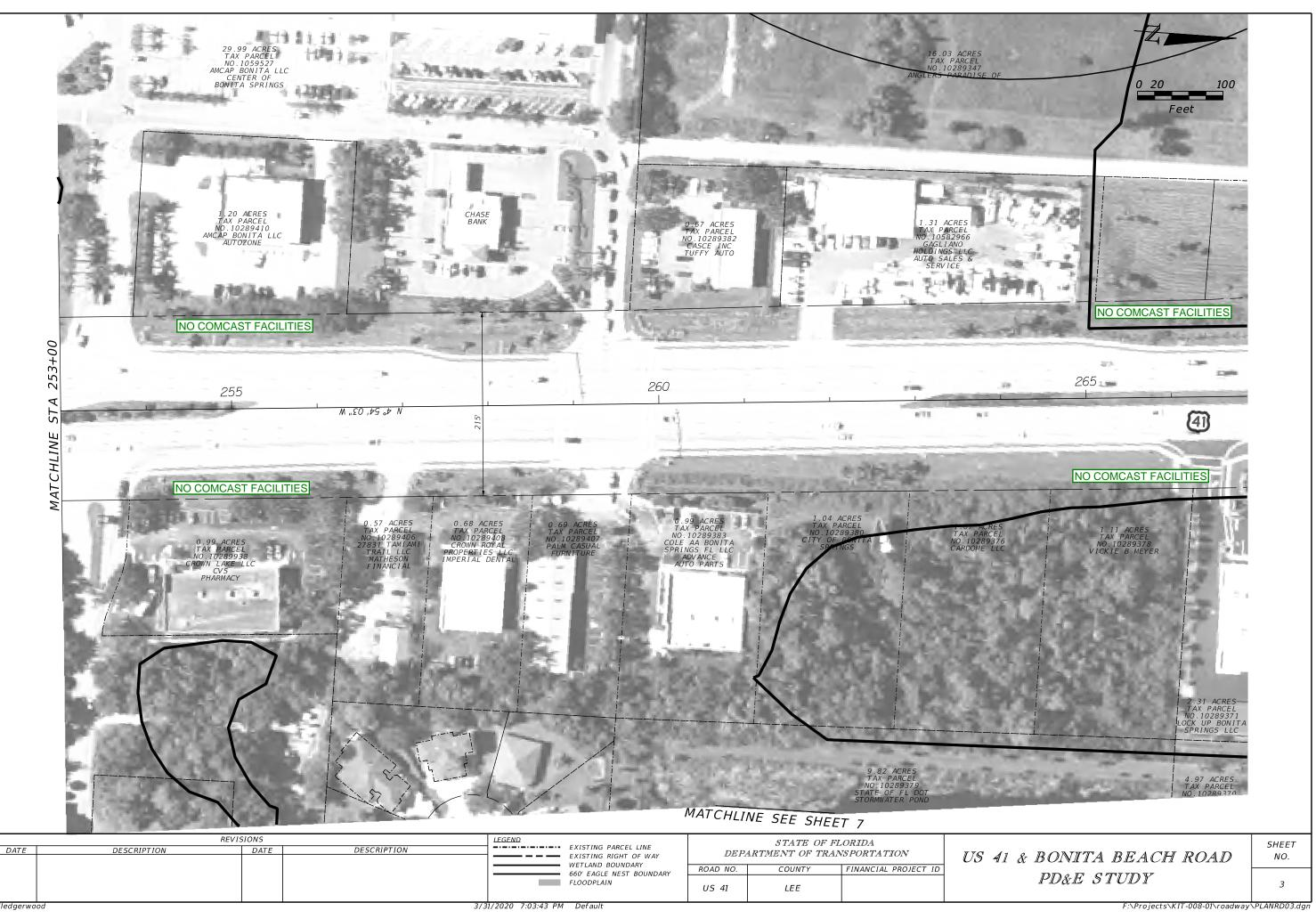
Thank you.

Jessica Cruz UTILITY COORDINATOR

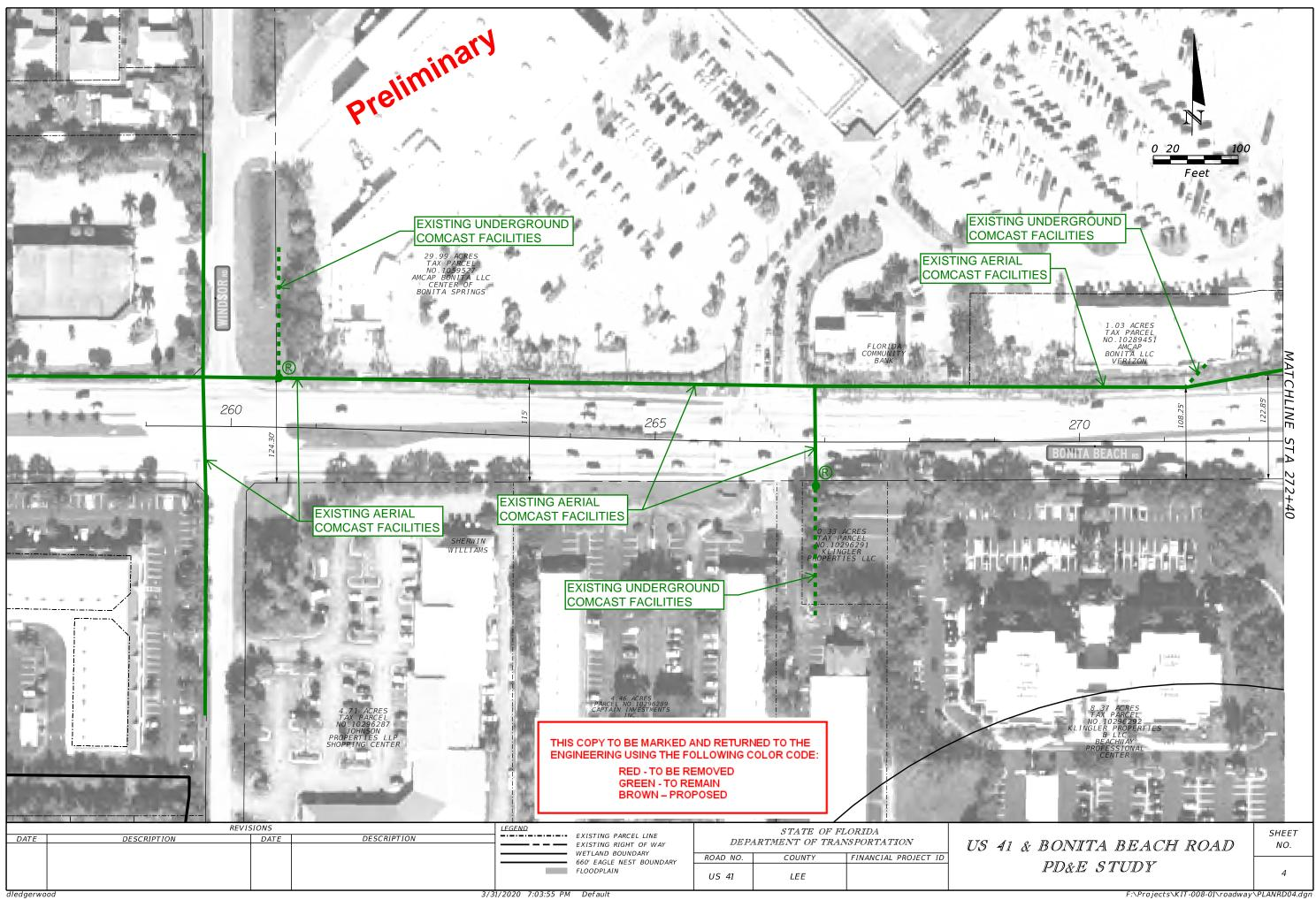
INWOOD CONSULTING ENGINEERS 3000 Dovera Dr., Suite 200, Oviedo, FL 32765 P: 407-971-8850 inwoodinc.com

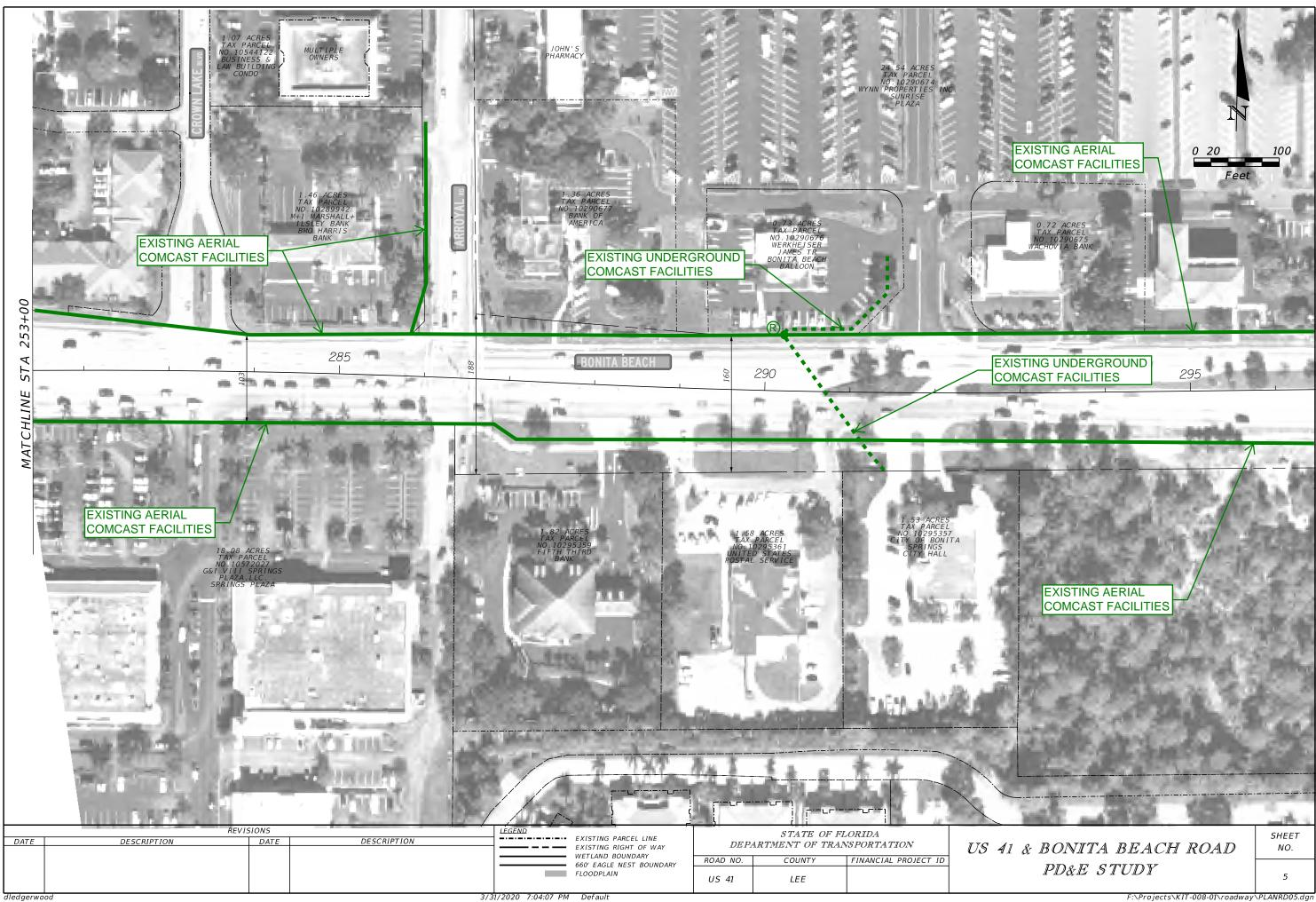


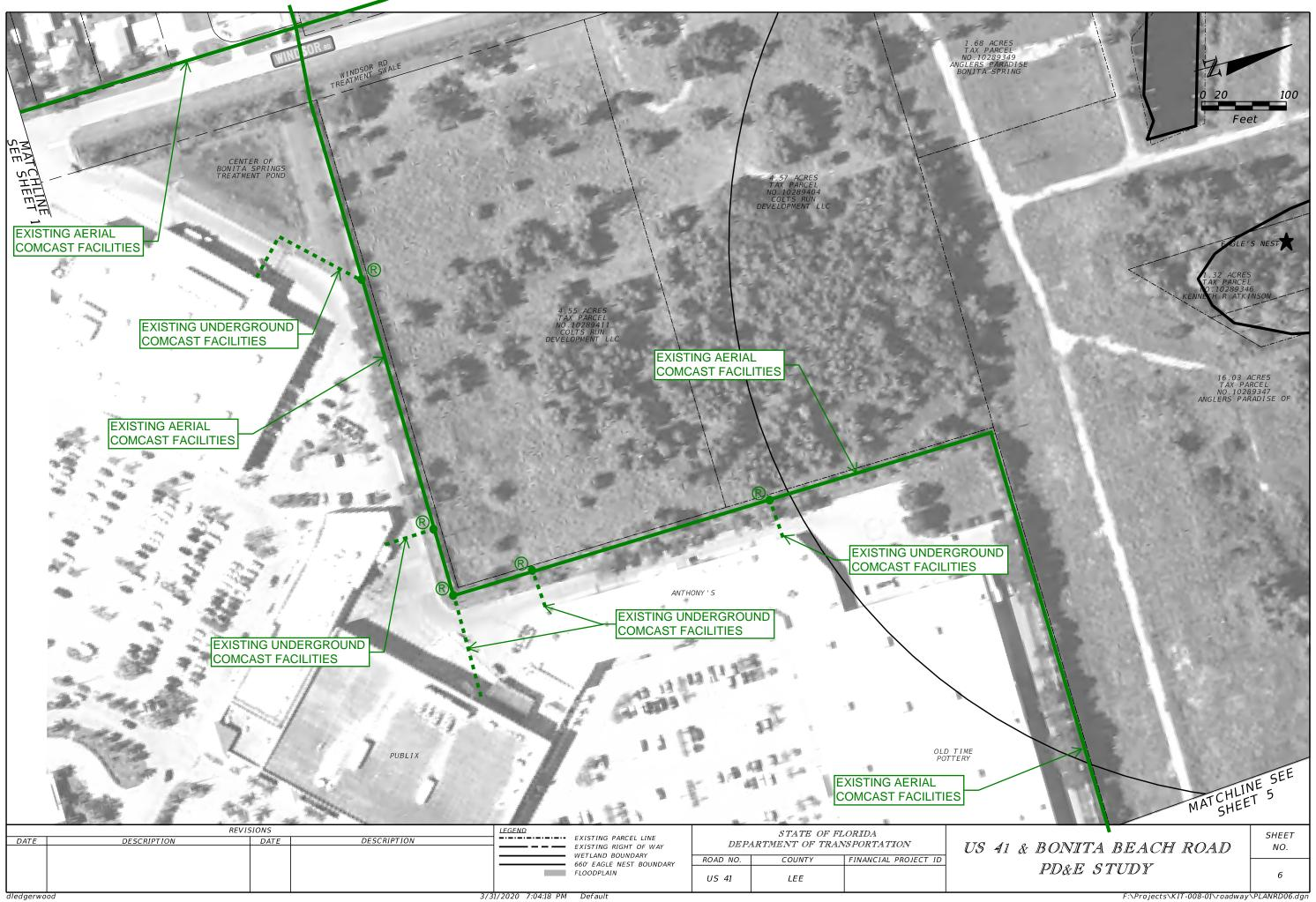




	37









Crown Castle

From: Sent:	Haskett, Danny <danny.haskett@crowncastle.com> Wednesday, June 24, 2020 3:52 PM</danny.haskett@crowncastle.com>
То:	David Ledgerwood
Cc:	Trudel, John; Viera, Eliacim
Subject:	RE: 444321-1 US 41 at Bonita Beach Rd PD&E Study - Utility Submittal
Attachments:	444321-1-22-01-US-41 & Bonita Beach Rd-Bonita Springs-Marked PD&E Plans.pdf
Follow Up Flag: Flag Status:	Follow up Flagged
Tag Status.	Tagged

David,

Crown Castle Fiber LLC, has underground fiber optic facilities within or near the limits of the above-referenced project. Attached are the marked PD&E plans. Kindly review and provide input if you feel necessary.

Please bear in mind that Fibernet Direct, Crown Castle and Sunesys are now part of the "Crown Castle Fiber" organization. With this response, Crown Castle Fiber has satisfied your request for the location of our facilities. Should you need anything more, please feel free to contact me.

Regards, Danny

DANNY HASKETT Operations Manager T: 786-610-7073 | M: 786-246-7827

CROWN CASTLE FIBER 1601 NW 136th Avenue, Suite A-200, Sunrise, FL 33323 Fiber.CrownCastle.com

From: David Ledgerwood <dledgerwood@inwoodinc.com> Sent: Tuesday, March 31, 2020 9:14 PM

To: daryl.walk@cityofbonitasprings.com; matt.feeney@cityofbonitasprings.org; khoskins@bsu.us; Mark Cook <mark_cook@cable.comcast.com>; Haskett, Danny <Danny.Haskett@crowncastle.com>; Michael.Martinez@fpl.com; dhuddlestun@summit-broadband.com; AFBaublitz@tecoenergy.com; Anthony.h.zawacky@centurylink.com Subject: 444321-1 US 41 at Bonita Beach Rd PD&E Study - Utility Submittal

CAUTION: This email originated from outside of the organization. Do not click links or open attachments unless you recognize the sender and know the content is safe.

This contact is being done completely electronically, but if you need anything in a hard copy format or an electronic copy of the plans, please let me know.

FP ID: 444321-1-22-01 SR: US 41 County: Lee

Description: US 41 at Bonita Beach Rd Intersection Improvements Study

Inwood Consulting Engineers has been selected to represent the Florida Department of Transportation in utility coordination between the Department and your agency on the above referenced project. Please address all correspondence, verbal and written to Inwood.

In an effort to better coordinate the selection of intersection alternatives and their impact on utilities, I am providing (attached) for your review the project base maps to be used to identify your existing facilities on the project.

I am requesting you to provide/prepare a rough cost estimate for relocation of your facilities (per mile basis is acceptable), indicating the impact you anticipate with your facilities. Also, please mark-up and return one (1) set of maps indicating the location, size and type, etc., of your existing and proposed facilities. The mark-up should also identify all known **EASEMENTS** or other lands of ownership rights. If your company does not have any facilities within the project limits, you may respond to this email stating this fact.

In your correspondence to my office, please make reference to the FPID, county road number, and description as listed above. This information will need to be returned by **Friday May 1, 2020**.

Thank you for your cooperation. The Department will make sure the information, which you have furnished, will be considered prior to establishing future corridor(s). Please feel free to contact me should you have any questions regarding the project or need any additional information.

Thank you.

David Ledgerwood, PE UTILITY COORDINATOR *INWOOD CONSULTING ENGINEERS* 3000 Dovera Dr., Suite 200, Oviedo, Fl 32765 Office: 407-971-8850 Fax: 407-971-8955 Cell: 407-625-9808 dledgerwood@inwoodinc.com

This email may contain confidential or privileged material. Use or disclosure of it by anyone other than the recipient is unauthorized. If you are not an intended recipient, please delete this email.

From:	Perkins, Christopher < Christopher.Perkins@crowncastle.com>
Sent:	Tuesday, November 21, 2023 11:13 AM
То:	Jessica Cruz
Cc:	Melonie Schwartz; Haskett, Danny
Subject:	Crown Castle Green Lines - 444321-1 US 41 at Bonita Beach
Attachments:	_444321-1 US 41 at Bonita Beach Rd PDE Base Maps_Short(CROWN CASTLE GL).pdf

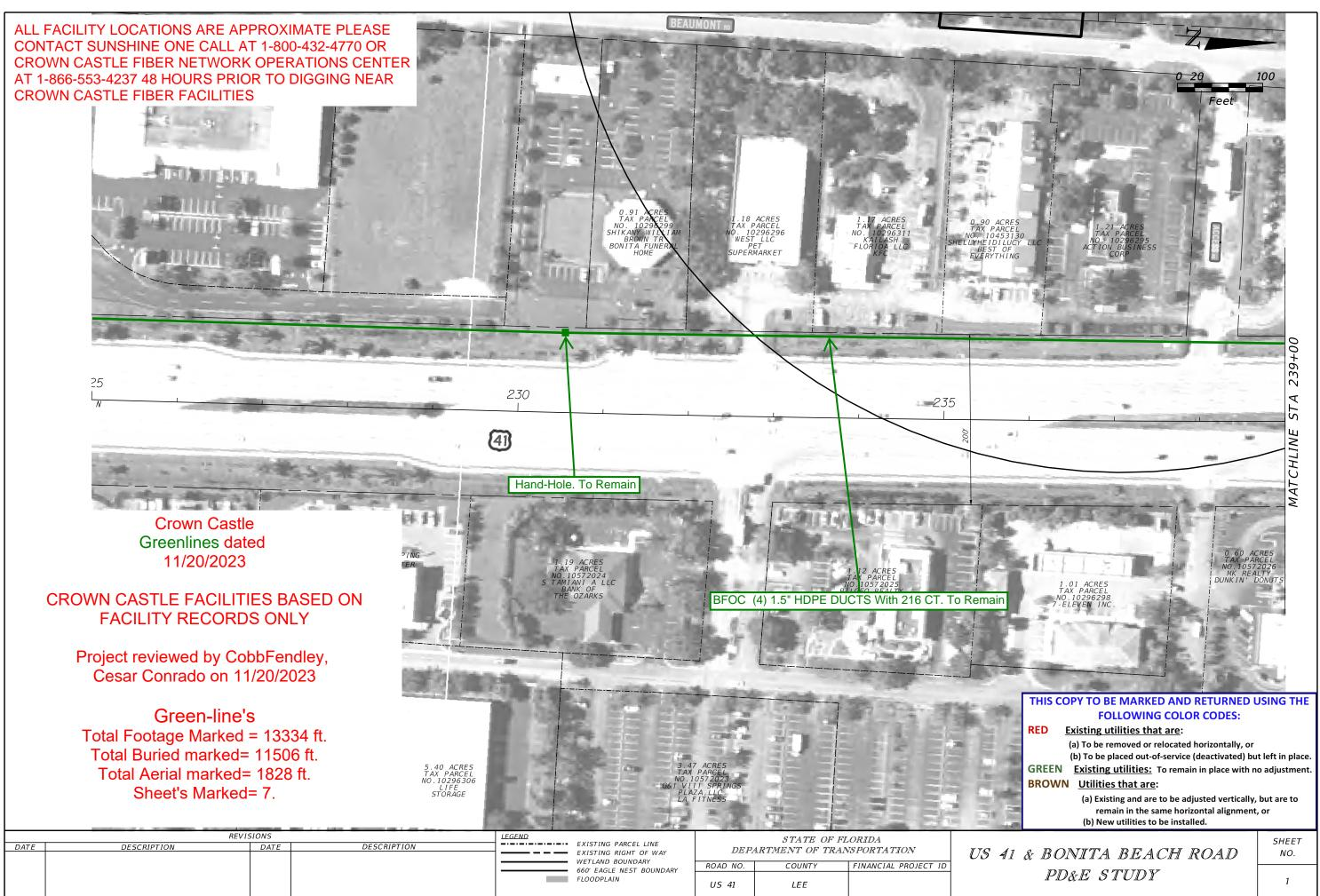
Good Morning Jessica,

I am trying to get deliverables sent out for Danny while hes on PTO. Attached is Crown Castles markups for the above referenced project. Please let me know if you have any questions or concerns, thank you and hope you have a great Thanksgiving.

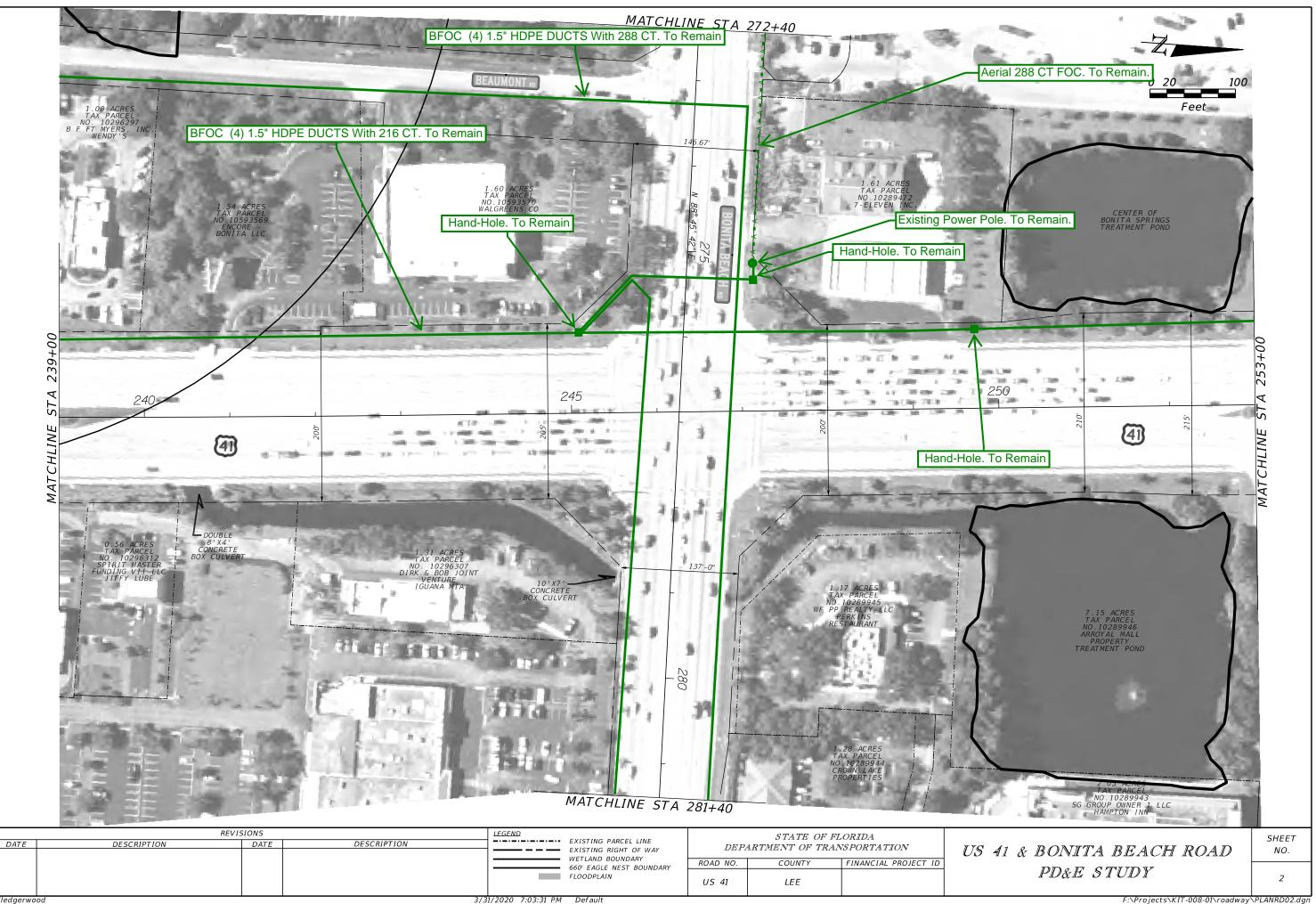
CHRIS PERKINS Supervisor Network Construction T: (813) 947-6009 M: (717) 856-6486

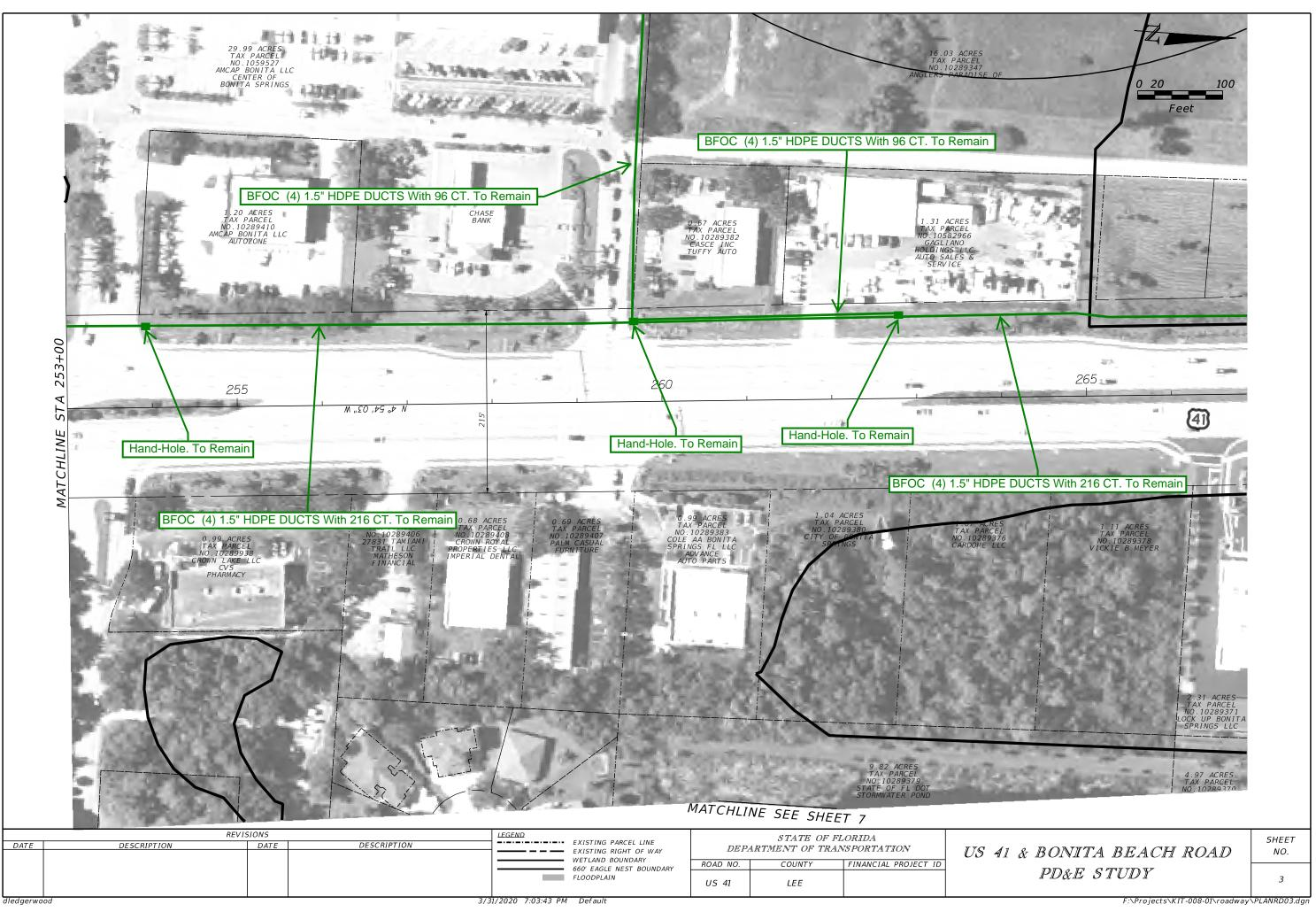
CROWN CASTLE FIBER 4511 North Himes Ave. Suite 210 Tampa, FL 33614 www.Fiber.CrownCastle.com

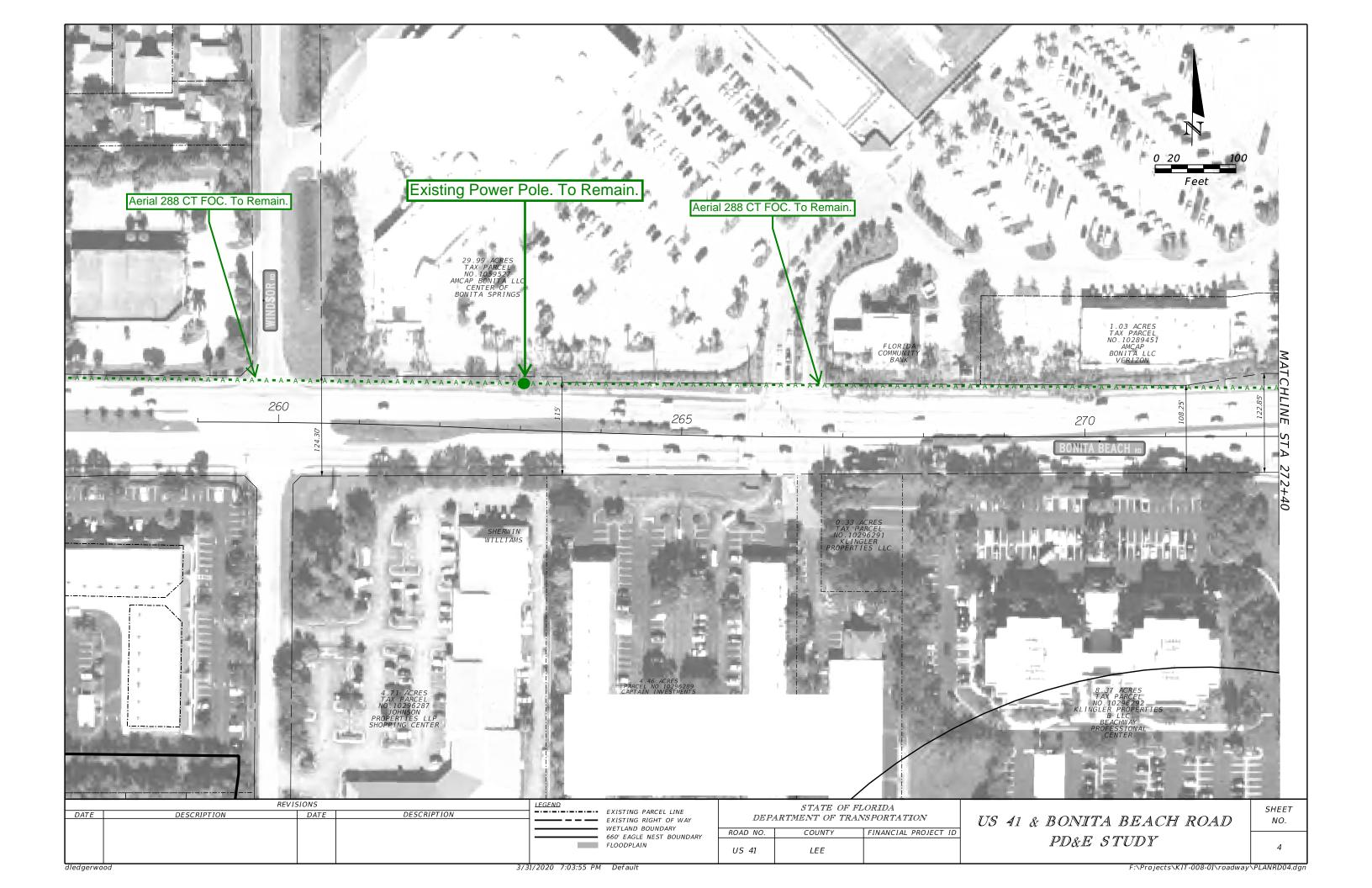
This email may contain confidential or privileged material. Use or disclosure of it by anyone other than the recipient is unauthorized. If you are not an intended recipient, please delete this email.

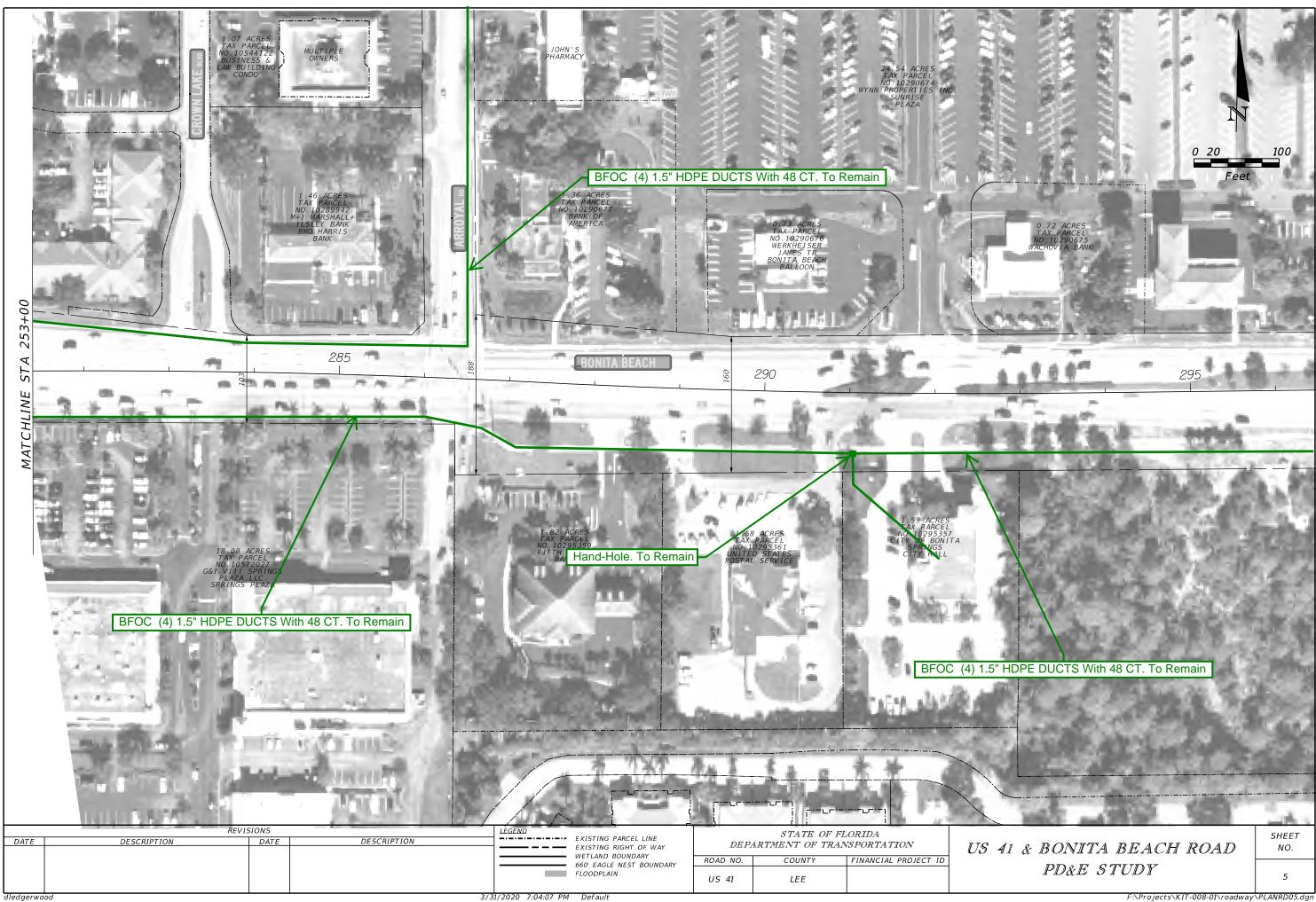


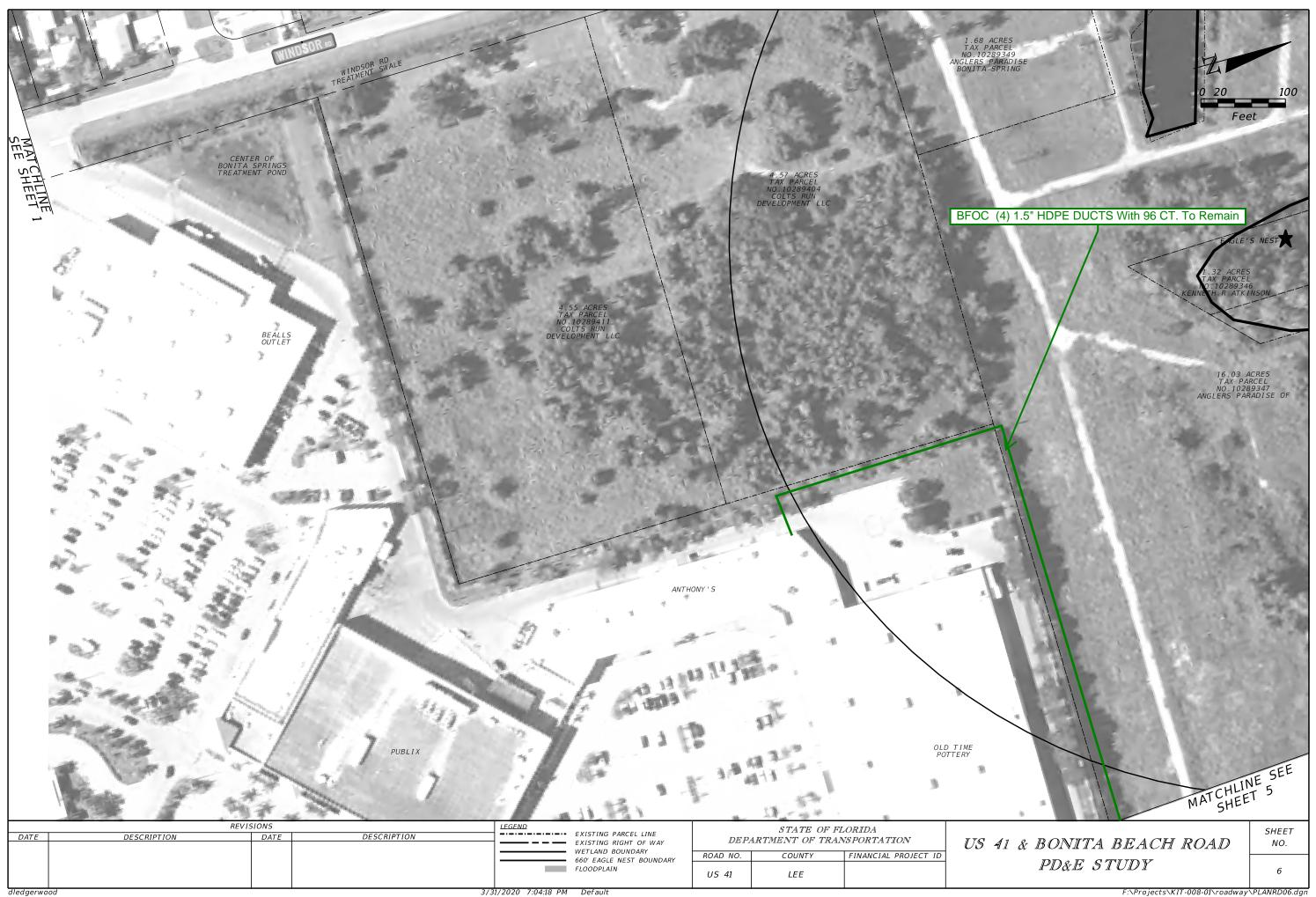
F:\Projects\KIT-008-01\roadway\PLANRD01.dgn













Florida Power & Light

From:	Martinez, Michael <michael.martinez@fpl.com></michael.martinez@fpl.com>
Sent:	Wednesday, January 17, 2024 9:31 AM
То:	Jessica Cruz
Cc:	Melonie Schwartz
Subject:	RE: FPID: 444321-1 US 41 at Bonita Beach Rd PD&E Study - UTILITY RESPONSE REQUIRED

Jessica,

I do not know if FPL has any easements within the project limits. Usually, the ROW Acquisition team submits a subordination agreement to FPL if there are any easements that we need to subordinate. Thanks

Thank you, Michael Martinez Golden Gate Service Center 4105 15^{°°} Ave SW, Naples, FL 34116 Relocation Coordinator I Phone: (239)-353-6047



Visit the **FPL Project Portal** by visiting the link below to manage your FPL Residential and Commercial construction projects. Get information on construction services and project types, apply for your construction project, track project milestones, manage your project team and more.



From: Jessica Cruz <jcruz@inwoodinc.com>
Sent: Wednesday, January 17, 2024 9:20 AM
To: Martinez, Michael <Michael.Martinez@fpl.com>
Cc: Melonie Schwartz <mschwartz@inwoodinc.com>
Subject: RE: FPID: 444321-1 US 41 at Bonita Beach Rd PD&E Study - UTILITY RESPONSE REQUIRED

Michael,

We are reviewing any utility impacts for FPL - Distribution based on the proposed alternative for the PD&E study. Do you know if FPL has any utility easements within the project limits? I've attached the greenlines you provided, as well as the proposed alternative "DSGNRD01_DLT_2024-01-09.pdf". Please let me know as soon as possible.

Thank you,



Utility Coordinator O: 407-971-8850 3000 Dovera Drive, Suite 200, Oviedo, FL 32765 jcruz@inwoodinc.com | www.ardurra.com



From: Martinez, Michael <<u>Michael.Martinez@fpl.com</u>>
Sent: Tuesday, October 3, 2023 8:07 AM
To: Melonie Schwartz <<u>mschwartz@inwoodinc.com</u>>; Jessica Cruz <<u>icruz@inwoodinc.com</u>>
Subject: RE: FPID: 444321-1 US 41 at Bonita Beach Rd PD&E Study - UTILITY RESPONSE REQUIRED

Melonie, See attached as requested. Thanks.

Thank you, Michael Martinez Golden Gate Service Center 4105 15^{°°} Ave SW, Naples, FL 34116 Relocation Coordinator I Phone: (239)-353-6047



Please contact me with any questions or concerns. Visit the new FPL Project Portal at <u>FPL.com/construction</u> to manage your FPL residential and commercial construction projects including milestones.

From: Melonie Schwartz <<u>mschwartz@inwoodinc.com</u>>
Sent: Monday, October 2, 2023 12:19 PM
To: Martinez, Michael <<u>Michael.Martinez@fpl.com</u>>; Jessica Cruz <<u>jcruz@inwoodinc.com</u>>
Subject: RE: FPID: 444321-1 US 41 at Bonita Beach Rd PD&E Study - UTILITY RESPONSE REQUIRED

Michael,

This project is a PD&E project and it is not atypical for these to be aerial based maps. This <u>is a not</u> a design level utility contact nor are we asking you for relocations plans. PD&E are high level / order of magnitude contacts to better understand what utilities are present in the project corridor for purposes of alignment planning and compensability costs. The level of information provided by FPL can be a mark-up with a line on the correct side of the road in approximate position with a callout indicating type/size/kv of facility. If you have GIS or as-built data that you can provide that will be accepted as well. The goal of a PD&E from a utilities perspective is to understand if there is critical infrastructure or facilities that will impact the alternatives that are proposed for the roadway and if there are easements / compensable rights and determine a level of impact to the utilities.

I would be glad to speak with you further about what is needed if that would be helpful. Let me know and I can send you a team meeting invite.

Sincerely, Melonie Schwartz UTILITY COORDINATION MANAGER

INWOOD CONSULTING ENGINEERS

3000 Dovera Dr., Suite 200, Oviedo, FL 32765 C: 407-242-4981 P: 407-971-8850 inwoodinc.com mschwartz@inwoodinc.com

From: Martinez, Michael <<u>Michael.Martinez@fpl.com</u>>
Sent: Monday, October 2, 2023 12:09 PM
To: Jessica Cruz <<u>icruz@inwoodinc.com</u>>
Cc: Melonie Schwartz <<u>mschwartz@inwoodinc.com</u>>
Subject: RE: FPID: 444321-1 US 41 at Bonita Beach Rd PD&E Study - UTILITY RESPONSE REQUIRED

Jessica,

The Base Map plans do not show the existing FPL facilities within the project area. FPL cannot provide the information requested at this time.

Thank you, Michael Martinez Golden Gate Service Center 4105 15^{°°} Ave SW, Naples, FL 34116 Relocation Coordinator I Phone: (239)-353-6047



Please contact me with any questions or concerns. Visit the new FPL Project Portal at <u>FPL.com/construction</u> to manage your FPL residential and commercial construction projects including milestones.

From: Jessica Cruz <<u>jcruz@inwoodinc.com</u>>
Sent: Monday, October 2, 2023 11:45 AM
To: <u>francisco.azuri@lumen.com</u>; <u>relocations@lumen.com</u>; <u>daryl.walk@cityofbonitasprings.com</u>;
<u>connie.dibruno@cityofbonitasprings.org</u>; Martinez, Michael <<u>Michael.Martinez@fpl.com</u>>; Mcjunkin, Chris
<<u>Chris.Mcjunkin@fpl.com</u>>; <u>craig.ledbetter@flp.com</u>; <u>Junior.adams@Hotwirecommunication.com</u>
Cc: Melonie Schwartz <<u>mschwartz@inwoodinc.com</u>>
Subject: FW: FPID: 444321-1 US 41 at Bonita Beach Rd PD&E Study - UTILITY RESPONSE REQUIRED

Good morning,

This is a reminder that a set of marked plans and an estimate for relocation costs are due this Friday, October 6th, 2023. More information is available in the email below. Please, let me know if you have any questions.

Thanks,

Jessica Cruz UTILITY COORDINATOR

INWOOD CONSULTING ENGINEERS 3000 Dovera Dr., Suite 200, Oviedo, FL 32765 P: 407-971-8850 inwoodinc.com

From: Jessica Cruz Sent: Wednesday, September 27, 2023 10:39 AM To: francisco.azuri@lumen.com; relocations@lumen.com; matt.feeney@cityofbonitasprings.org; daryl.walk@cityofbonitasprings.com; connie.dibruno@cityofbonitasprings.org; xavier_medina@comcast.com; CENFLR-NFL_Construction@comcast.com; Michael.Martinez@fpl.com; Mcjunkin, Chris <<u>Chris.Mcjunkin@fpl.com</u>>; craig.ledbetter@flp.com; JEencil@leegov.com; KESmith@tecoenergy.com Cc: Melonie Schwartz <<u>mschwartz@inwoodinc.com</u>> Subject: FPID: 444321-1 US 41 at Bonita Beach Rd PD&E Study - UTILITY RESPONSE REQUIRED

Good morning everyone,

This contact is being done completely electronically, but if you need anything in a hard copy format or an electronic copy of the plans, please let me know.

FP ID: 444321-1-22-01 SR: US 41 County: Lee Description: US 41 at Bonita Beach Rd Intersection Improvements Study

Inwood Consulting Engineers has been selected to represent the Florida Department of Transportation in utility coordination between the Department and your agency on the above referenced project. Please address all correspondence, verbal and written to Inwood.

In an effort to better coordinate the selection of intersection alternatives and their impact on utilities, I am providing (attached) for your review the project base maps to be used to identify your existing facilities on the project.

I am requesting you to provide/prepare a rough cost estimate for relocation of your facilities (per mile basis is acceptable), indicating the impact you anticipate with your facilities. Also, please mark up and return one (1) set of maps indicating the location, size and type, etc., of your existing and proposed facilities. The mark-up should also identify all known **EASEMENTS** or other lands of ownership rights. If your company does not have any facilities within the project limits, you may respond to this email stating this fact.

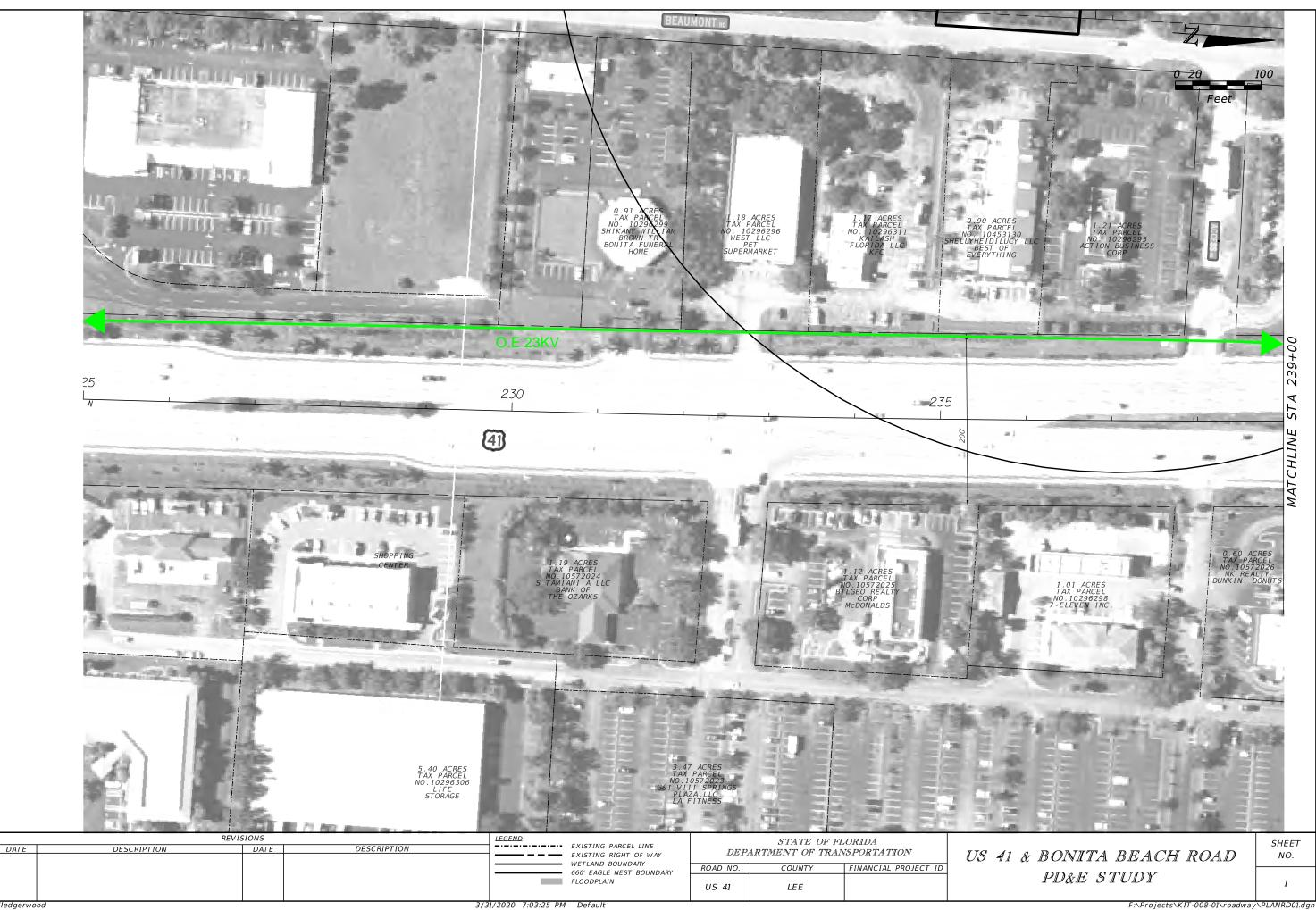
In your correspondence to my office, please make reference to the FPID, county road number, and description as listed above. This information will need to be returned by **Friday, October 6, 2023**.

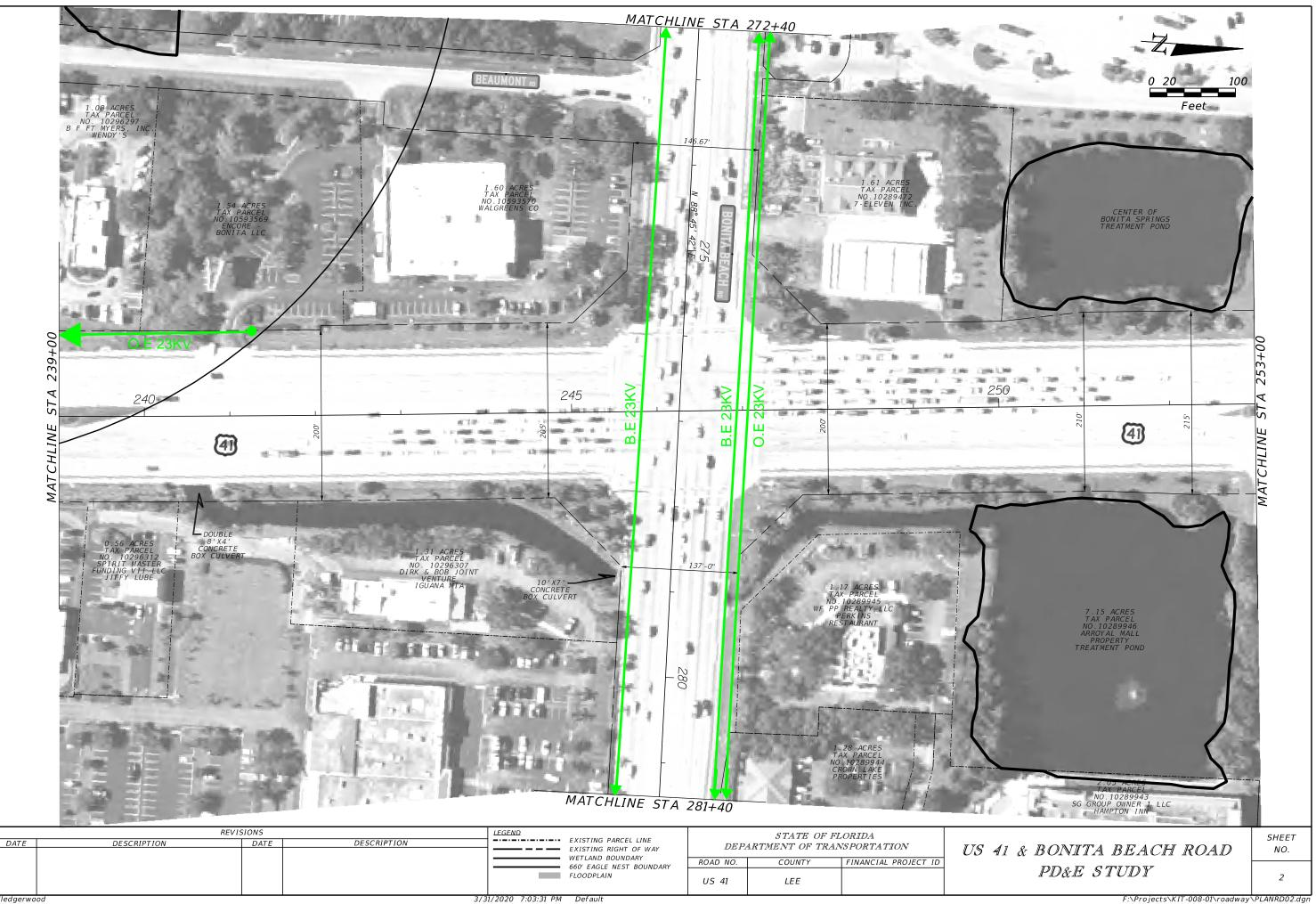
Thank you for your cooperation. The Department will make sure the information, which you have furnished, will be considered prior to establishing future corridor(s). Please feel free to contact me or Mrs. Melonie Schwartz (407-242-4981 | <u>mschwartz@inwoodinc.com</u>) should you have any questions regarding the project or need any additional information.


Thank you.

Jessica Cruz UTILITY COORDINATOR

INWOOD CONSULTING ENGINEERS 3000 Dovera Dr., Suite 200, Oviedo, FL 32765 P: 407-971-8850 inwoodinc.com

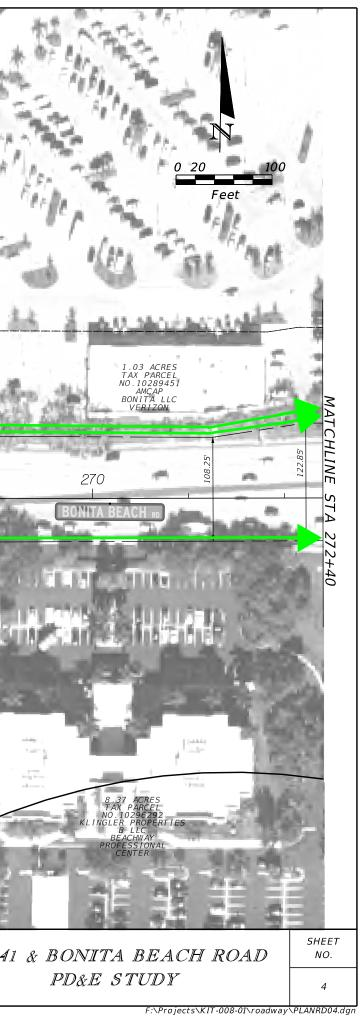






dledgerwood

	260		
Ŭ O		B.E 23KV	
	SHERWIN WILLIAMS		0.33 ACRES TAX.PARCEL NO.10296291 KLINGLER PROPERTIES LLC
	4.71 ACRES TAX PARCEL NO.10296287 JOHNSON PROPERTIES LLP SHOPPING CENTER	THIS COPY TO BE MARKED AND RETURNED ENGINEERING USING THE FOLLOWING COLO RED - TO BE REMOVED GREEN - TO REMAIN BROWN – PROPOSED	
DATE DESCRIPTION	REVISIONS DATE DESCRIPTION		STATE OF FLORIDA MENT OF TRANSPORTATION COUNTY FINANCIAL PROJECT ID LEE US 4





F:\Projects\KIT-008-01\roadway\PLANRD05.dgn





Hotwire

From:	Junior Adams <junior.adams@hotwirecommunication.com></junior.adams@hotwirecommunication.com>
Sent:	Thursday, November 2, 2023 8:58 AM
То:	Jessica Cruz
Cc:	Melonie Schwartz
Subject:	Re: [External]FW: FPID: 444321-1 US 41 at Bonita Beach Rd PD&E Study - UTILITY RESPONSE REQUIRED

Good morning, this is to inform you that Hotwire don't have any utilities within the limits of this project and is not in conflict. Thanks.

From: Jessica Cruz <jcruz@inwoodinc.com>
Sent: Monday, October 30, 2023 4:54 PM
To: Junior Adams <junior.adams@hotwirecommunication.com>
Cc: Melonie Schwartz <mschwartz@inwoodinc.com>
Subject: [External]FW: FPID: 444321-1 US 41 at Bonita Beach Rd PD&E Study - UTILITY RESPONSE REQUIRED

You don't often get email from jcruz@inwoodinc.com. Learn why this is important

CAUTION: This email originated outside of Hotwire Communications. Do not click links or open attachments unless you recognize the sender and know the content is safe. If you are unsure of the contents of this message please contact our IT Security team via: email-phishing@hotwirecommunication.com

Good afternoon,

This is a reminder that a set of marked plans and an estimate for relocation costs are due <u>as soon as possible</u>. More information is available in the email below.

Thanks,

Jessica Cruz UTILITY COORDINATOR

INWOOD CONSULTING ENGINEERS 3000 Dovera Dr., Suite 200, Oviedo, FL 32765 P: 407-971-8850 inwoodinc.com

From: Jessica Cruz Sent: Monday, October 2, 2023 11:45 AM

To: francisco.azuri@lumen.com; relocations@lumen.com; daryl.walk@cityofbonitasprings.com; connie.dibruno@cityofbonitasprings.org; Martinez, Michael <Michael.Martinez@fpl.com>; Mcjunkin, Chris <Chris.Mcjunkin@fpl.com>; craig.ledbetter@flp.com; Junior.adams@Hotwirecommunication.com
 Cc: Melonie Schwartz <mschwartz@inwoodinc.com>
 Subject: FW: FPID: 444321-1 US 41 at Bonita Beach Rd PD&E Study - UTILITY RESPONSE REQUIRED

Good morning,

This is a reminder that a set of marked plans and an estimate for relocation costs are due this Friday, October 6th, 2023. More information is available in the email below. Please, let me know if you have any questions.

Thanks,

Jessica Cruz UTILITY COORDINATOR

INWOOD CONSULTING ENGINEERS 3000 Dovera Dr., Suite 200, Oviedo, FL 32765 P: 407-971-8850 inwoodinc.com

From: Jessica Cruz Sent: Wednesday, September 27, 2023 10:39 AM To: francisco.azuri@lumen.com; relocations@lumen.com; matt.feeney@cityofbonitasprings.org; daryl.walk@cityofbonitasprings.com; connie.dibruno@cityofbonitasprings.org; xavier_medina@comcast.com; CENFLR-NFL_Construction@comcast.com; Michael.Martinez@fpl.com; Mcjunkin, Chris <<u>Chris.Mcjunkin@fpl.com</u>>; craig.ledbetter@flp.com; Junior.adams@Hotwirecommunication.com; Wood, Darrin <<u>DWood@leegov.com</u>>; MPadgett@leegov.com; JFencil@leegov.com; KESmith@tecoenergy.com Cc: Melonie Schwartz <<u>mschwartz@inwoodinc.com</u>> Subject: FPID: 444321-1 US 41 at Bonita Beach Rd PD&E Study - UTILITY RESPONSE REQUIRED

Good morning everyone,

This contact is being done completely electronically, but if you need anything in a hard copy format or an electronic copy of the plans, please let me know.

FP ID: 444321-1-22-01 SR: US 41 County: Lee Description: US 41 at Bonita Beach Rd Intersection Improvements Study

Inwood Consulting Engineers has been selected to represent the Florida Department of Transportation in utility coordination between the Department and your agency on the above referenced project. Please address all correspondence, verbal and written to Inwood.

In an effort to better coordinate the selection of intersection alternatives and their impact on utilities, I am providing (attached) for your review the project base maps to be used to identify your existing facilities on the project.

I am requesting you to provide/prepare a rough cost estimate for relocation of your facilities (per mile basis is acceptable), indicating the impact you anticipate with your facilities. Also, please mark up and return one (1) set of maps indicating the location, size and type, etc., of your existing and proposed facilities. The mark-up should also identify all known **EASEMENTS** or other lands of ownership rights. If your company does not have any facilities within the project limits, you may respond to this email stating this fact.

In your correspondence to my office, please make reference to the FPID, county road number, and description as listed above. This information will need to be returned by **Friday, October 6, 2023**.

Thank you for your cooperation. The Department will make sure the information, which you have furnished, will be considered prior to establishing future corridor(s). Please feel free to contact me or Mrs. Melonie Schwartz (407-242-4981 | mschwartz@inwoodinc.com) should you have any questions regarding the project or need any additional information.

Thank you.

Jessica Cruz UTILITY COORDINATOR

INWOOD CONSULTING ENGINEERS

3000 Dovera Dr., Suite 200, Oviedo, FL 32765 P: 407-971-8850 inwoodinc.com

Lee County - Traffic

From:	Fencil, James <jfencil@leegov.com></jfencil@leegov.com>
Sent:	Wednesday, September 27, 2023 11:41 AM
То:	Jessica Cruz
Cc:	LCDOTProjects
Subject:	RE: FPID: 444321-1 US 41 at Bonita Beach Rd PD&E Study - UTILITY RESPONSE
	REQUIRED
Attachments:	444321-1 US 41 at Bonita Beach Rd PDE Base Maps Lee County Traffci Green Lines
	9.27.23.pdf

Jessica, Lee County Traffic green Lines for this request.

Thank You,

James Fencil Traffic Signal Inspector Lee County DOT Traffic 5650 Enterprise Pkwy Fort Myers Fl. 33905 Cell: 239.707.4870 Jfencil@leegov.com

From: Jessica Cruz <jcruz@inwoodinc.com> Sent: Wednesday, September 27, 2023 10:39 AM To: francisco.azuri@lumen.com; relocations@lumen.com; matt.feeney@cityofbonitasprings.org; daryl.walk@cityofbonitasprings.com; connie.dibruno@cityofbonitasprings.org; xavier_medina@comcast.com; CENFLR-NFL_Construction@comcast.com; Michael.Martinez@fpl.com; Mcjunkin, Chris <Chris.Mcjunkin@fpl.com>; craig.ledbetter@flp.com; Junior.adams@Hotwirecommunication.com; Wood, Darrin <DWood@leegov.com>; Padgett, Michael <MPadgett@leegov.com>; Fencil, James <JFencil@leegov.com>; KESmith@tecoenergy.com Cc: Melonie Schwartz <mschwartz@inwoodinc.com> Subject: [EXTERNAL] FPID: 444321-1 US 41 at Bonita Beach Rd PD&E Study - UTILITY RESPONSE REQUIRED

Caution: This email originated from an external source. Be cautious of attachments and links, and do not provide login information. Report suspicious activity to the Service Desk: <u>servicedesk@leegov.com</u> or 533-HELP.

Good morning everyone,

This contact is being done completely electronically, but if you need anything in a hard copy format or an electronic copy of the plans, please let me know.

FP ID: 444321-1-22-01 SR: US 41 County: Lee Description: US 41 at Bonita Beach Rd Intersection Improvements Study Inwood Consulting Engineers has been selected to represent the Florida Department of Transportation in utility coordination between the Department and your agency on the above referenced project. Please address all correspondence, verbal and written to Inwood.

In an effort to better coordinate the selection of intersection alternatives and their impact on utilities, I am providing (attached) for your review the project base maps to be used to identify your existing facilities on the project.

I am requesting you to provide/prepare a rough cost estimate for relocation of your facilities (per mile basis is acceptable), indicating the impact you anticipate with your facilities. Also, please mark up and return one (1) set of maps indicating the location, size and type, etc., of your existing and proposed facilities. The mark-up should also identify all known **EASEMENTS** or other lands of ownership rights. If your company does not have any facilities within the project limits, you may respond to this email stating this fact.

In your correspondence to my office, please make reference to the FPID, county road number, and description as listed above. This information will need to be returned by **Friday, October 6, 2023**.

Thank you for your cooperation. The Department will make sure the information, which you have furnished, will be considered prior to establishing future corridor(s). Please feel free to contact me or Mrs. Melonie Schwartz (407-242-4981 | <u>mschwartz@inwoodinc.com</u>) should you have any questions regarding the project or need any additional information.

Thank you.

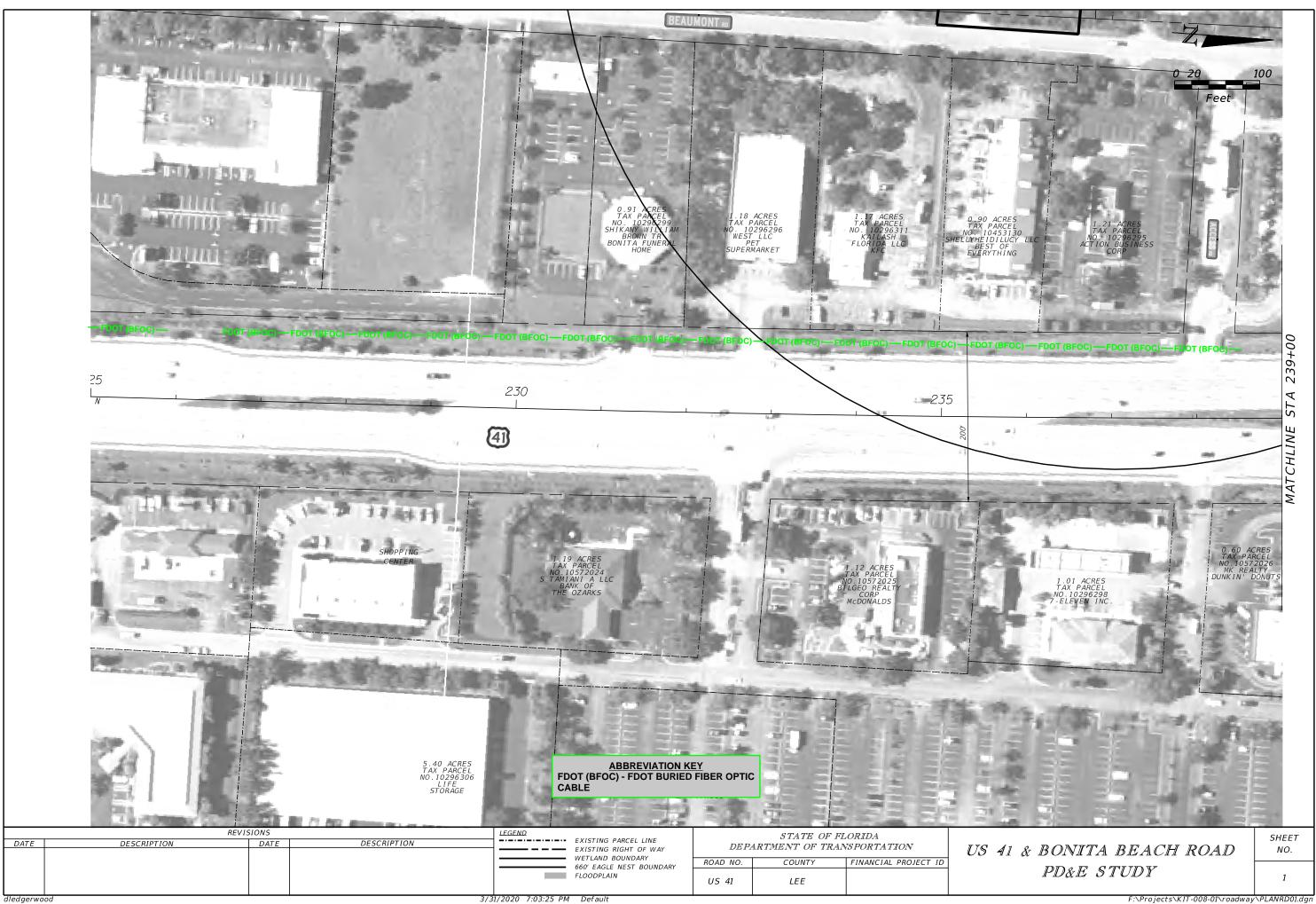
Jessica Cruz UTILITY COORDINATOR

INWOOD CONSULTING ENGINEERS 3000 Dovera Dr., Suite 200, Oviedo, FL 32765 P: 407-971-8850 inwoodinc.com

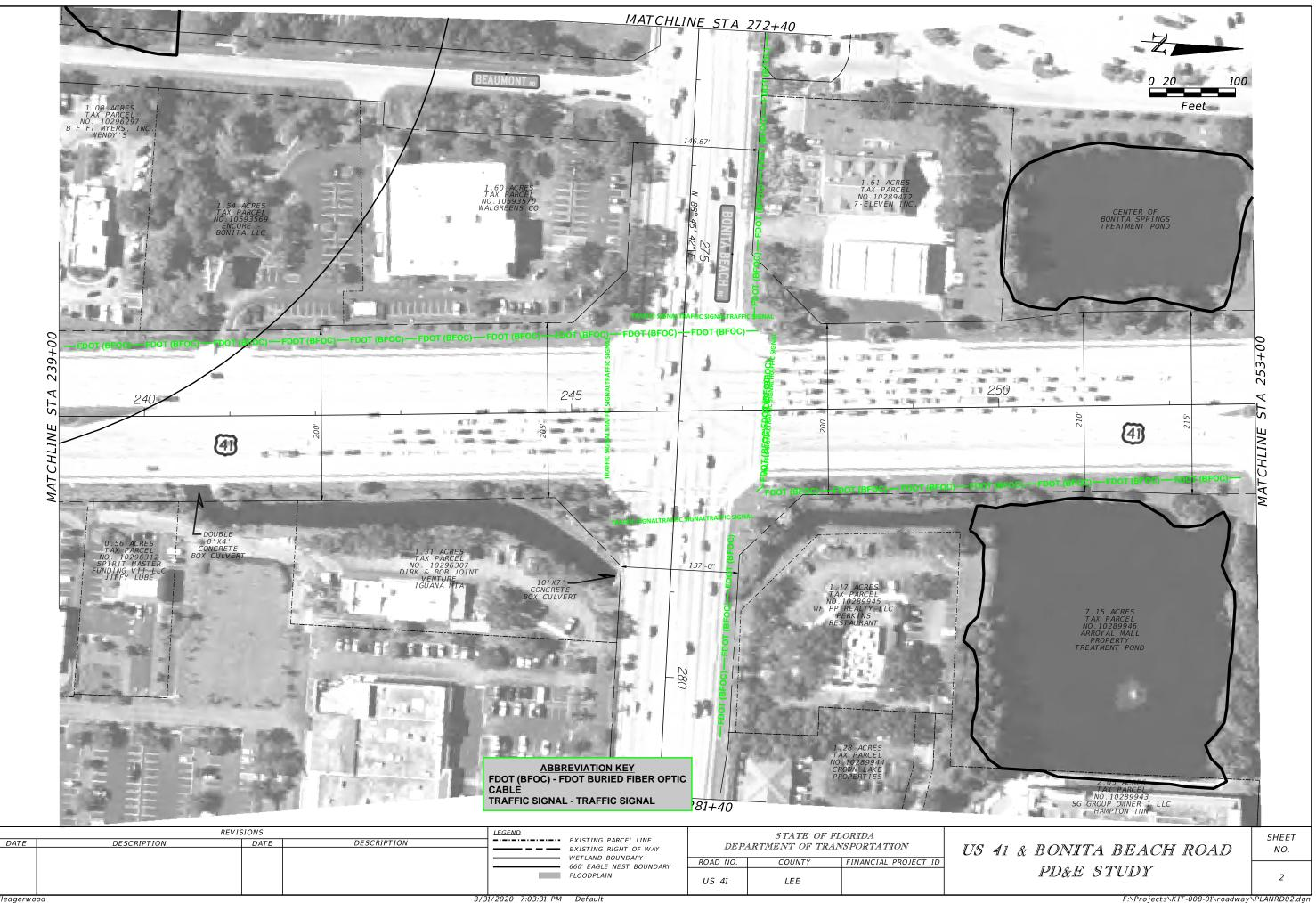
Receive updates from Lee County Government by subscribing to our newsletter

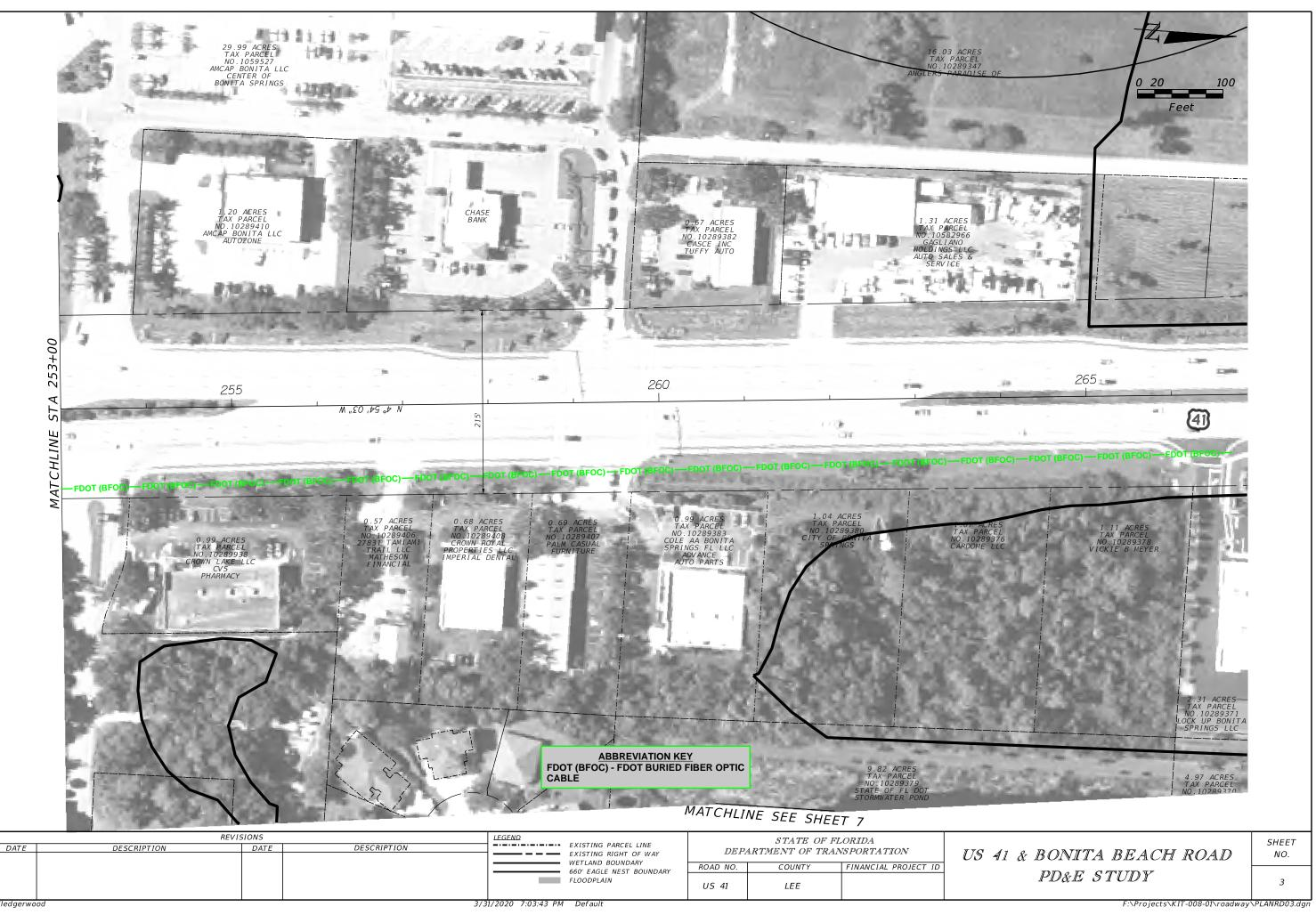
Please note: Florida has a very broad public records law. Most written communications to or from County Employees and officials regarding County business are public records available to the public and media upon request. Your email communication may be subject to public disclosure.

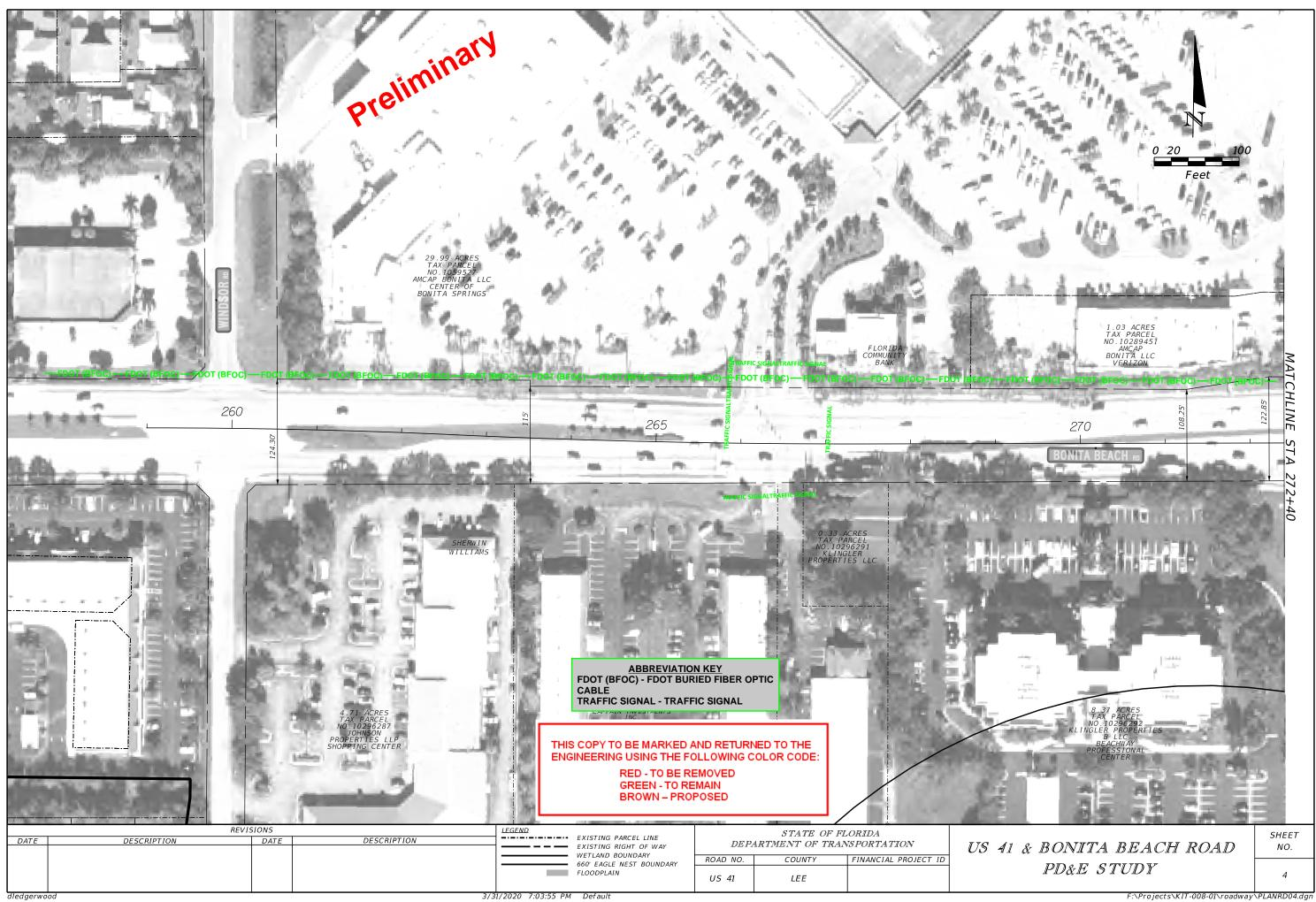
Under Florida law, email addresses are public records. If you do not want your email address released in response to a public records request, do not send electronic mail to this entity. Instead, contact this office by phone or in writing.



3/31/2020 7:03:25 PM Default









F:\Projects\KIT-008-01\roadway\PLANRD05.dgn





Lee County Utilities

Jessica Cruz

From:Wood, Darrin < DWood@leegov.com>Sent:Wednesday, September 27, 2023 12:45 PMTo:Jessica CruzSubject:RE: FPID: 444321-1 US 41 at Bonita Beach Rd PD&E Study - UTILITY RESPONSE
REQUIRED

Good afternoon Jessica,

Lee County Utilities does not have any facilities in the project area.

Thank you,



Darrin Wood / Senior CAD Tech Lee County Utilities

1500 Monroe Street, Third Floor, Fort Myers, FL 33901 office: (239) 533-8178 cell: (239) 738-5315 email: <u>dwood@leegov.com</u> web: <u>www.leegov.com</u>

Connect With Us On Social Media



From: Jessica Cruz <jcruz@inwoodinc.com>

Sent: Wednesday, September 27, 2023 10:39 AM

 To: francisco.azuri@lumen.com; relocations@lumen.com; matt.feeney@cityofbonitasprings.org;
 daryl.walk@cityofbonitasprings.com; connie.dibruno@cityofbonitasprings.org; xavier_medina@comcast.com; CENFLR-NFL_Construction@comcast.com; Michael.Martinez@fpl.com; Mcjunkin, Chris <Chris.Mcjunkin@fpl.com>;
 craig.ledbetter@flp.com; Junior.adams@Hotwirecommunication.com; Wood, Darrin <DWood@leegov.com>; Padgett, Michael <MPadgett@leegov.com>; Fencil, James <JFencil@leegov.com>; KESmith@tecoenergy.com
 Cc: Melonie Schwartz <mschwartz@inwoodinc.com>
 Subject: [EXTERNAL] FPID: 444321-1 US 41 at Bonita Beach Rd PD&E Study - UTILITY RESPONSE REQUIRED

Caution: This email originated from an external source. Be cautious of attachments and links, and do not provide login information. Report suspicious activity to the Service Desk: <u>servicedesk@leegov.com</u> or 533-HELP.

This contact is being done completely electronically, but if you need anything in a hard copy format or an electronic copy of the plans, please let me know.

FP ID: 444321-1-22-01 SR: US 41 County: Lee Description: US 41 at Bonita Beach Rd Intersection Improvements Study

Inwood Consulting Engineers has been selected to represent the Florida Department of Transportation in utility coordination between the Department and your agency on the above referenced project. Please address all correspondence, verbal and written to Inwood.

In an effort to better coordinate the selection of intersection alternatives and their impact on utilities, I am providing (attached) for your review the project base maps to be used to identify your existing facilities on the project.

I am requesting you to provide/prepare a rough cost estimate for relocation of your facilities (per mile basis is acceptable), indicating the impact you anticipate with your facilities. Also, please mark up and return one (1) set of maps indicating the location, size and type, etc., of your existing and proposed facilities. The mark-up should also identify all known **EASEMENTS** or other lands of ownership rights. If your company does not have any facilities within the project limits, you may respond to this email stating this fact.

In your correspondence to my office, please make reference to the FPID, county road number, and description as listed above. This information will need to be returned by **Friday, October 6, 2023**.

Thank you for your cooperation. The Department will make sure the information, which you have furnished, will be considered prior to establishing future corridor(s). Please feel free to contact me or Mrs. Melonie Schwartz (407-242-4981 | mschwartz@inwoodinc.com) should you have any questions regarding the project or need any additional information.

Thank you.

Jessica Cruz UTILITY COORDINATOR

INWOOD CONSULTING ENGINEERS 3000 Dovera Dr., Suite 200, Oviedo, FL 32765 P: 407-971-8850 inwoodinc.com

Receive updates from Lee County Government by subscribing to our newsletter

Please note: Florida has a very broad public records law. Most written communications to or from County Employees and officials regarding County business are public records available to the public and media upon request. Your email communication may be subject to public disclosure.

Under Florida law, email addresses are public records. If you do not want your email address released in response to a public records request, do not send electronic mail to this entity. Instead, contact this office by phone or in writing.

Summit Broadband

Kate Guevara

From:	ebecker@fiberop.com on behalf of Betsy Becker <bbecker@summit-broadband.com></bbecker@summit-broadband.com>
Sent:	Tuesday, April 21, 2020 3:42 PM
То:	David Ledgerwood
Cc:	'Rob Conger'; 'Dean Huddlestun'
Subject:	RE: 444321-1 US 41 at Bonita Beach Rd PD&E Study - Utility Submittal
Attachments:	444321-1 US 41 at Bonita Beach Rd Greenlines.pdf

David,

Attached please find your maps marked up with the location of Summits existing underground and aerial facilities in this area.

Please let us know if you need further assistance with these maps.

Thank you.

Betsy Becker OSP Permits for Summit Broadband Cell 407-468-5735 bbecker@summit-broadband.com

From: David Ledgerwood <<u>dledgerwood@inwoodinc.com</u>> Sent: Tuesday, March 31, 2020 9:14 PM To: <u>daryl.walk@cityofbonitasprings.com</u>; <u>matt.feeney@cityofbonitasprings.org</u>; <u>khoskins@bsu.us</u>; Mark Cook <<u>mark_cook@cable.comcast.com</u>>; <u>Danny.Haskett@crowncastle.com</u>; <u>Michael.Martinez@fpl.com</u>; Dean Huddlestun <<u>dhuddlestun@summit-broadband.com</u>>; <u>AFBaublitz@tecoenergy.com</u>; <u>Anthony.h.zawacky@centurylink.com</u> Subject: 444321-1 US 41 at Bonita Beach Rd PD&E Study - Utility Submittal

CAUTION: This email originated from outside of the organization. Do not click links or open attachments unless you recognize the sender and know the content is safe.

This contact is being done completely electronically, but if you need anything in a hard copy format or an electronic copy of the plans, please let me know.

FP ID: 444321-1-22-01 SR: US 41 County: Lee Description: US 41 at Bonita Beach Rd Intersection Improvements Study

Inwood Consulting Engineers has been selected to represent the Florida Department of Transportation in utility coordination between the Department and your agency on the above referenced project. Please address all correspondence, verbal and written to Inwood.

In an effort to better coordinate the selection of intersection alternatives and their impact on utilities, I am providing (attached) for your review the project base maps to be used to identify your existing facilities on the project.

I am requesting you to provide/prepare a rough cost estimate for relocation of your facilities (per mile basis is acceptable), indicating the impact you anticipate with your facilities. Also, please mark-up and return one (1) set of maps indicating the location, size and type, etc., of your existing and proposed facilities. The mark-up should also identify all known **EASEMENTS** or other lands of ownership rights. If your company does not have any facilities within the project limits, you may respond to this email stating this fact.

In your correspondence to my office, please make reference to the FPID, county road number, and description as listed above. This information will need to be returned by **Friday May 1, 2020**.

Thank you for your cooperation. The Department will make sure the information, which you have furnished, will be considered prior to establishing future corridor(s). Please feel free to contact me should you have any questions regarding the project or need any additional information.

Thank you.

David Ledgerwood, PE UTILITY COORDINATOR *INWOOD CONSULTING ENGINEERS* 3000 Dovera Dr., Suite 200, Oviedo, Fl 32765 Office: 407-971-8850 Fax: 407-971-8955 Cell: 407-625-9808 dledgerwood@inwoodinc.com

This electronic message contains information from Summit Broadband Inc. which may be confidential or privileged. The information is intended to be for the use of the individual or entity named above. If you are not the intended recipient, be aware that any disclosure, copying, distribution or use of the contents of this information is prohibited. XXII

Jessica Cruz

From:	Michelle Daniel <michelle.daniel@summitbb.com></michelle.daniel@summitbb.com>
Sent:	Thursday, January 25, 2024 2:16 PM
То:	Melonie Schwartz; James Yeakey; Jessica Cruz
Subject:	RE: 444321-1 US 41 at Bonita Beach Rd PD&E Study - Utility Submittal

Hello Jesica,

Per our conversation , Summit Broadband facilities is currently located within the right of way for this project. Hope this helps. If you have any questions please let me know.

Thank you.

Michelle Daniel Network Documentation Specialist O 407.996.1183 summit-broadband.com



From: Jessica Cruz <jcruz@inwoodinc.com>
Sent: Monday, January 22, 2024 2:49 PM
To: Michelle Daniel <michelle.daniel@summitbb.com>; James Yeakey <james.yeakey@summitbb.com>
Cc: Melonie Schwartz <mschwartz@inwoodinc.com>
Subject: FW: 444321-1 US 41 at Bonita Beach Rd PD&E Study - Utility Submittal
Importance: High

Michelle and James,

We are reviewing any utility impacts for Summit based on the proposed alternative for the PD&E study. Do you know if Summit has any utility easements within the project limits?

I've attached the greenlines you provided, as well as the proposed alternative "DSGNRD01_DLT_2024-01-09.pdf".

Please let me know as soon as possible.

Thank you,



Jessica Cruz Utility Coordinator O: 407-971-8850 3000 Dovera Drive, Suite 200, Oviedo, FL 32765 jcruz@inwoodinc.com | www.ardurra.com



From: Jessica Cruz
Sent: Wednesday, January 17, 2024 9:20 AM
To: Michelle Daniel <<u>michelle.daniel@summitbb.com</u>>; James Yeakey <<u>james.yeakey@summitbb.com</u>>; Cc: Melonie Schwartz <<u>mschwartz@inwoodinc.com</u>>
Subject: RE: 444321-1 US 41 at Bonita Beach Rd PD&E Study - Utility Submittal

Michelle and James,

We are reviewing any utility impacts for Summit based on the proposed alternative for the PD&E study. Do you know if Summit has any utility easements within the project limits? I've attached the greenlines you provided, as well as the proposed alternative "DSGNRD01_DLT_2024-01-09.pdf". Please let me know as soon as possible.

Thank you,



Jessica Cruz Utility Coordinator O: 407-971-8850 3000 Dovera Drive, Suite 200, Oviedo, FL 32765 jcruz@inwoodinc.com | www.ardurra.com



From: Michelle Daniel <<u>michelle.daniel@summitbb.com</u>>
Sent: Tuesday, November 28, 2023 11:33 AM
To: Jessica Cruz <<u>jcruz@inwoodinc.com</u>>
Cc: Melonie Schwartz <<u>mschwartz@inwoodinc.com</u>>; James Yeakey <<u>james.yeakey@summitbb.com</u>>
Subject: RE: 444321-1 US 41 at Bonita Beach Rd PD&E Study - Utility Submittal

Good day Jessica, Attached is the information requested , please review.

Thank you.

Michelle Daniel Network Documentation Specialist O 407.996.1183 summit-broadband.com



From: ebecker@fiberop.com <ebecker@fiberop.com>
Sent: Monday, November 27, 2023 4:55 PM
To: 'Jessica Cruz' <<u>icruz@inwoodinc.com</u>>
Cc: 'Melonie Schwartz' <<u>mschwartz@inwoodinc.com</u>>; Michelle Daniel <<u>michelle.daniel@summitbb.com</u>>
Subject: RE: 444321-1 US 41 at Bonita Beach Rd PD&E Study - Utility Submittal

The only other one would be Michelle Daniel, but usually for this area, James does them. I have added her to this CC.

Michelle Daniel michelle.daniel@summitbb.com

Betsy

From: Jessica Cruz <jcruz@inwoodinc.com>
Sent: Monday, November 27, 2023 4:33 PM
To: ebecker@fiberop.com
Cc: Melonie Schwartz <mschwartz@inwoodinc.com>
Subject: FW: 444321-1 US 41 at Bonita Beach Rd PD&E Study - Utility Submittal
Importance: High

Good afternoon Betsy,

We haven't gotten a response from James Yeaky yet. I sent a follow-up email today, but we need a response soon. Can you provide me with another contact for Summit Broadband that could get me the markup information this week?

Thanks,

Jessica Cruz UTILITY COORDINATOR

INWOOD CONSULTING ENGINEERS 3000 Dovera Dr., Suite 200, Oviedo, FL 32765 P: 407-971-8850 <u>inwoodinc.com</u>

From: Jessica Cruz
Sent: Monday, November 27, 2023 4:15 PM
To: james.yeakey@summitbb.com
Cc: Melonie Schwartz <<u>mschwartz@inwoodinc.com</u>>
Subject: FW: 444321-1 US 41 at Bonita Beach Rd PD&E Study - Utility Submittal

Good afternoon,

I am following up on my previous email sent on November 14th. Please refer to the emails below. A response is needed by this **Friday, December 1, 2023**.

If you have any questions please feel free to contact me.

Thanks,

Jessica Cruz UTILITY COORDINATOR

INWOOD CONSULTING ENGINEERS 3000 Dovera Dr., Suite 200, Oviedo, FL 32765 P: 407-971-8850 <u>inwoodinc.com</u> From: Jessica Cruz
Sent: Tuesday, November 14, 2023 9:54 AM
To: ebecker@fiberop.com; james.yeakey@summitbb.com
Cc: Melonie Schwartz <<u>mschwartz@inwoodinc.com</u>>; David Ledgerwood<<u>dledgerwood@inwoodinc.com</u>>;
Subject: RE: 444321-1 US 41 at Bonita Beach Rd PD&E Study - Utility Submittal

James,

Please see the email below.

Jessica Cruz UTILITY COORDINATOR

INWOOD CONSULTING ENGINEERS 3000 Dovera Dr., Suite 200, Oviedo, FL 32765 P: 407-971-8850 inwoodinc.com

From: ebecker@fiberop.com <ebecker@fiberop.com>
Sent: Tuesday, November 14, 2023 9:36 AM
To: Jessica Cruz <jcruz@inwoodinc.com>; james.yeakey@summitbb.com
Cc: Melonie Schwartz <mschwartz@inwoodinc.com>; David Ledgerwood <dledgerwood@inwoodinc.com>
Subject: RE: 444321-1 US 41 at Bonita Beach Rd PD&E Study - Utility Submittal

Jessica,

Rob and Dean no longer work for Summit. I have copied James Yeakey for this project. His contact is:

Cell: (239) 571-5910 Email: james.yeakey@summitbb.com

Thank you.

Betsy Becker Worldwide Fiber Optics, Inc. 407-468-5735-Cell 407-292-4545-Work ebecker@fiberop.com

From: Jessica Cruz <<u>jcruz@inwoodinc.com</u>>
Sent: Tuesday, November 14, 2023 8:59 AM
To: ebecker@fiberop.com; rconger@summit-broadband.com; chartsock@summit-broadband.com; com; com; chartsock@summit-broadband.com; com; com; com; summit-broadband.com; ; com; com; chartsock@summit-broadband.com; ; com; chartsock@summit-broadband.com; ; <a href="mailto:block@summit-broadband.

Good morning everyone,

We reached out to you in March 2020 regarding the US 41 / Bonita Beach Road PD&E project. We want to follow up with you to confirm that no changes have been made to Summit Broadband facilities during the past 3 years within the project limits. Please note that this project is a PD&E project and is not a design-level utility contact nor are we asking

you for relocation plans. I have attached the project Base Map PDF with the project location, as well as the markups you provided in 2020. This is a high-priority project and a response is needed <u>as soon as possible</u>. If you have any questions, please feel free to contact me.

Thanks,

Jessica Cruz UTILITY COORDINATOR

INWOOD CONSULTING ENGINEERS 3000 Dovera Dr., Suite 200, Oviedo, FL 32765 P: 407-971-8850 <u>inwoodinc.com</u>

From: <u>ebecker@fiberop.com</u> < <u>ebecker@fiberop.com</u> > On Behalf Of Betsy Becker
Sent: Tuesday, April 21, 2020 3:42 PM
To: David Ledgerwood <<u>dledgerwood@inwoodinc.com</u> >
Cc: 'Rob Conger' <<u>rconger@summit-broadband.com</u>>; 'Dean Huddlestun' <<u>dhuddlestun@summit-broadband.com</u> >; Subject: RE: 444321-1 US 41 at Bonita Beach Rd PD&E Study - Utility Submittal

David,

Attached please find your maps marked up with the location of Summits existing underground and aerial facilities in this area.

Please let us know if you need further assistance with these maps.

Thank you.

Betsy Becker OSP Permits for Summit Broadband Cell 407-468-5735 bbecker@summit-broadband.com

From: David Ledgerwood <<u>dledgerwood@inwoodinc.com</u>> Sent: Tuesday, March 31, 2020 9:14 PM

To: <u>daryl.walk@cityofbonitasprings.com</u>; <u>matt.feeney@cityofbonitasprings.org</u>; <u>khoskins@bsu.us</u>; Mark Cook <<u>mark_cook@cable.comcast.com</u>>; <u>Danny.Haskett@crowncastle.com</u>; <u>Michael.Martinez@fpl.com</u>; Dean Huddlestun <<u>dhuddlestun@summit-broadband.com</u>>; <u>AFBaublitz@tecoenergy.com</u>; <u>Anthony.h.zawacky@centurylink.com</u> Subject: 444321-1 US 41 at Bonita Beach Rd PD&E Study - Utility Submittal

CAUTION: This email originated from outside of the organization. Do not click links or open attachments unless you recognize the sender and know the content is safe.

This contact is being done completely electronically, but if you need anything in a hard copy format or an electronic copy of the plans, please let me know.

FP ID: 444321-1-22-01 SR: US 41 County: Lee Description: US 41 at Bonita Beach Rd Intersection Improvements Study Inwood Consulting Engineers has been selected to represent the Florida Department of Transportation in utility coordination between the Department and your agency on the above referenced project. Please address all correspondence, verbal and written to Inwood.

In an effort to better coordinate the selection of intersection alternatives and their impact on utilities, I am providing (attached) for your review the project base maps to be used to identify your existing facilities on the project.

I am requesting you to provide/prepare a rough cost estimate for relocation of your facilities (per mile basis is acceptable), indicating the impact you anticipate with your facilities. Also, please mark-up and return one (1) set of maps indicating the location, size and type, etc., of your existing and proposed facilities. The mark-up should also identify all known **EASEMENTS** or other lands of ownership rights. If your company does not have any facilities within the project limits, you may respond to this email stating this fact.

In your correspondence to my office, please make reference to the FPID, county road number, and description as listed above. This information will need to be returned by **Friday May 1, 2020**.

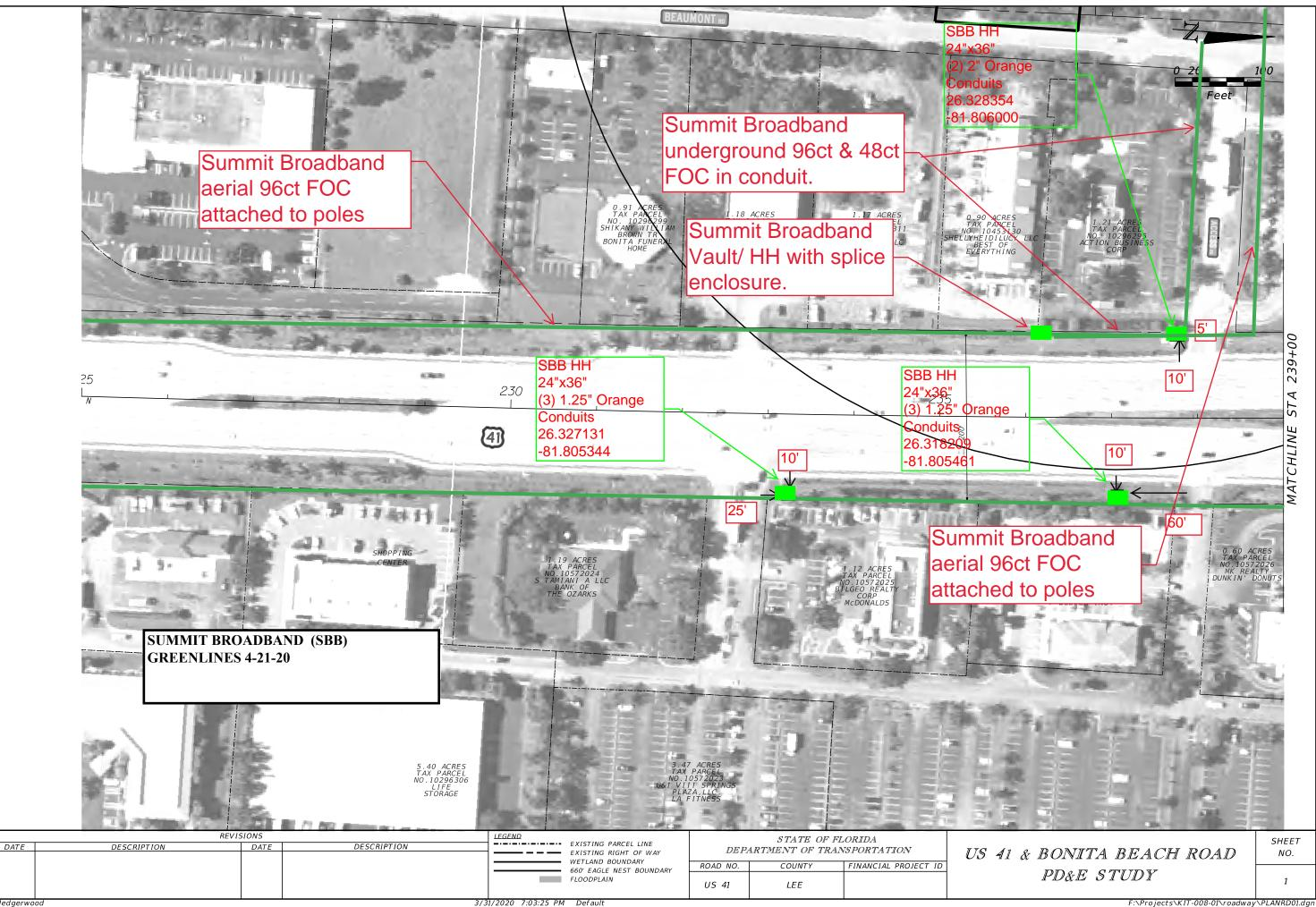
Thank you for your cooperation. The Department will make sure the information, which you have furnished, will be considered prior to establishing future corridor(s). Please feel free to contact me should you have any questions regarding the project or need any additional information.

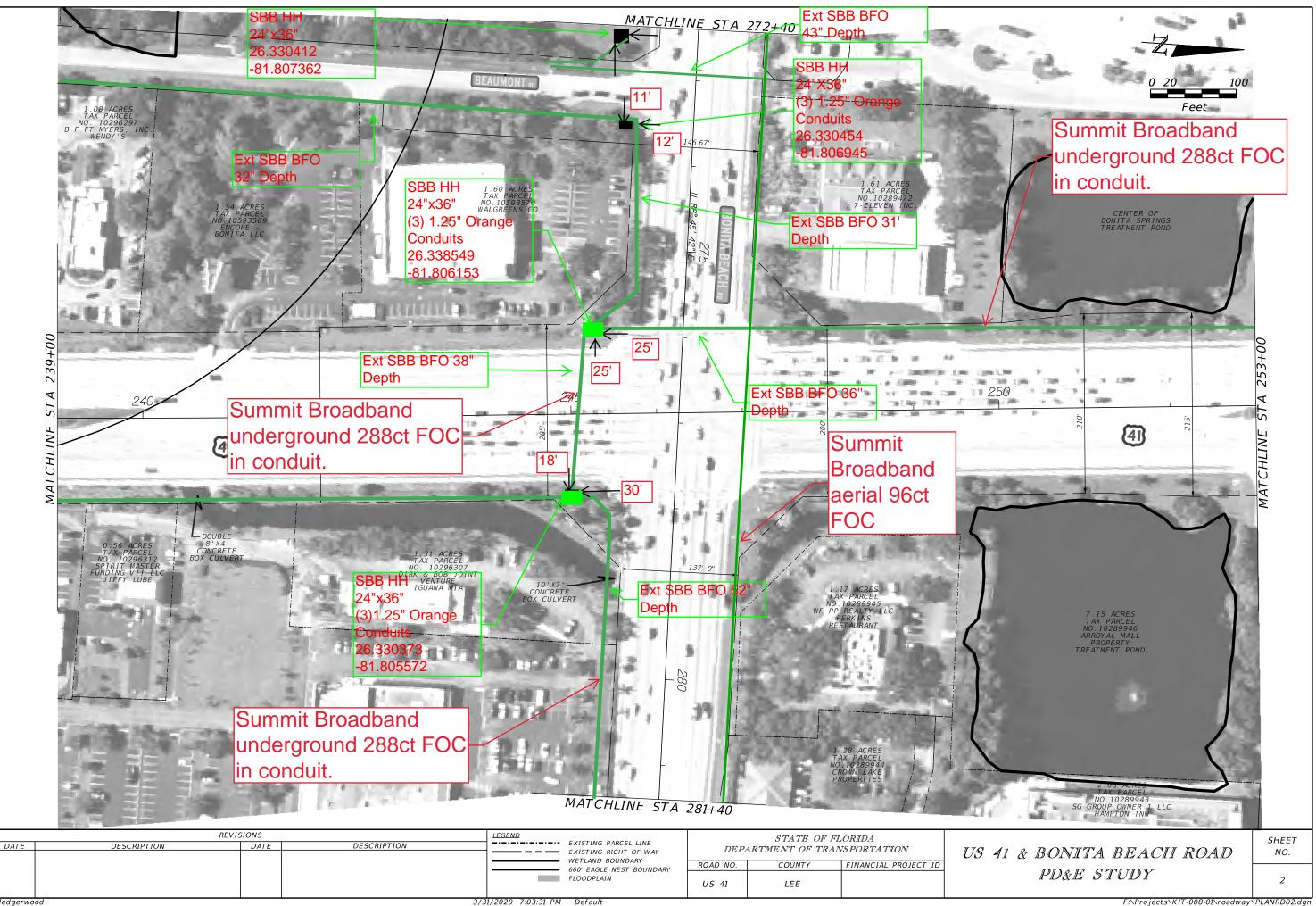
Thank you.

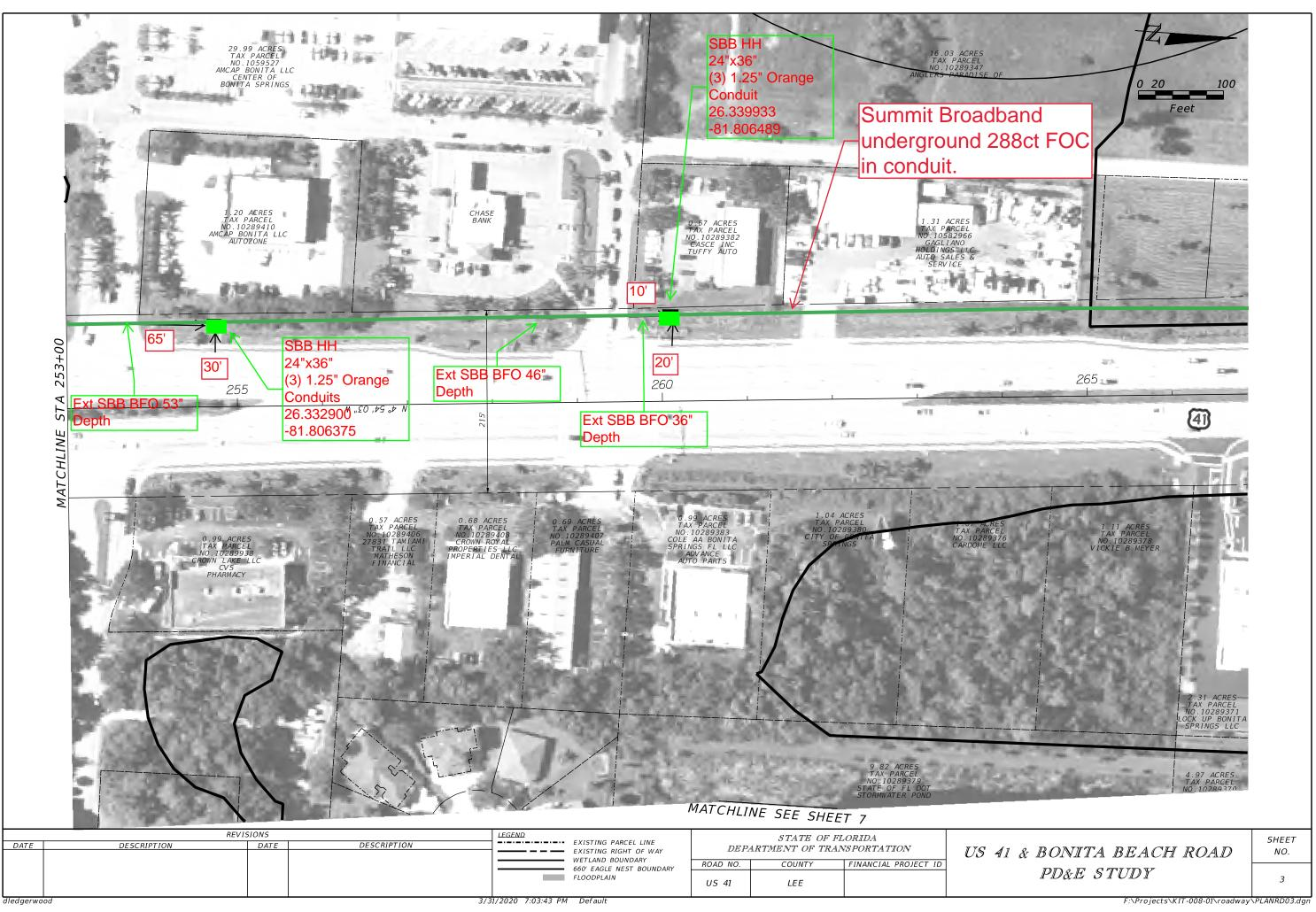
David Ledgerwood, PE UTILITY COORDINATOR INWOOD CONSULTING ENGINEERS 3000 Dovera Dr., Suite 200, Oviedo, Fl 32765 Office: 407-971-8850 Fax: 407-971-8955 Cell: 407-625-9808 dledgerwood@inwoodinc.com

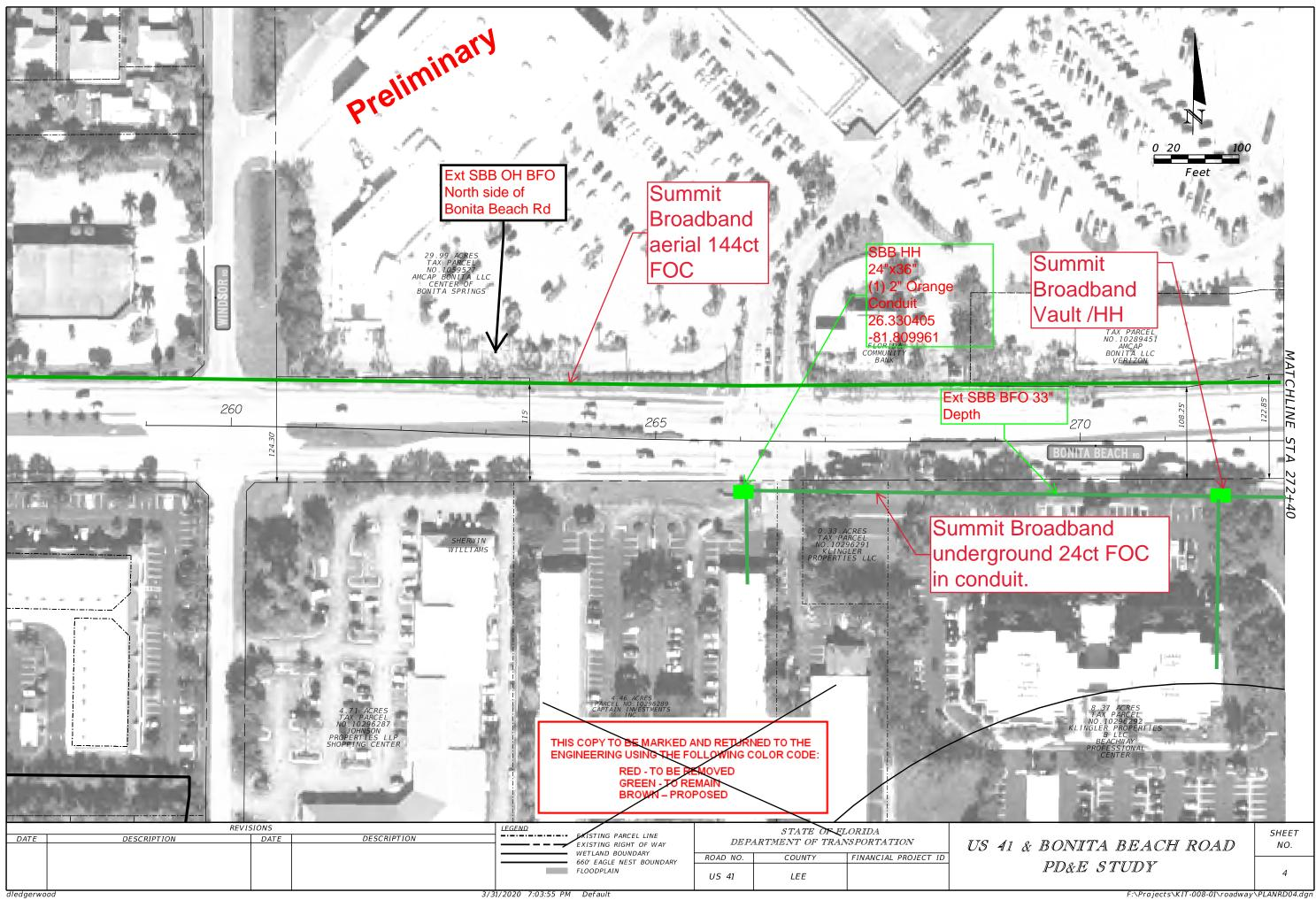
This electronic message contains information from Summit Broadband Inc. which may be confidential or privileged. The information is intended to be for the use of the individual or entity named above. If you are not the intended recipient, be aware that any disclosure, copying, distribution or use of the contents of this information is prohibited. XXII This electronic message contains information from Summit Broadband Inc. which may be confidential or privileged. The information is intended to be for the use of the individual or entity named above. If you are not the intended recipient, be aware that any disclosure, copying, distribution or use of the contents of this information is prohibited. MXI This electronic message contains information from Summit Broadband Inc. which may be confidential or privileged. The information is prohibited. MXI This electronic message contains information from Summit Broadband Inc. which may be confidential or privileged. The information is intended to be for the use of the use of the individual or entity named above. If you are not the intended recipient, be aware that any disclosure, copying, distribution or use of the contents of this information is prohibited. MXI This electronic message contains information from Summit Broadband Inc. which may be confidential or privileged. The information is intended to be for the use of the individual or entity named above. If you are not the intended recipient, be aware that any disclosure, copying, distribution or use of the contents of the individual or entity named above. If you are not the intended recipient, be aware that any disclosure, copying, distribution or use of the contents of this information is prohibited. MXI

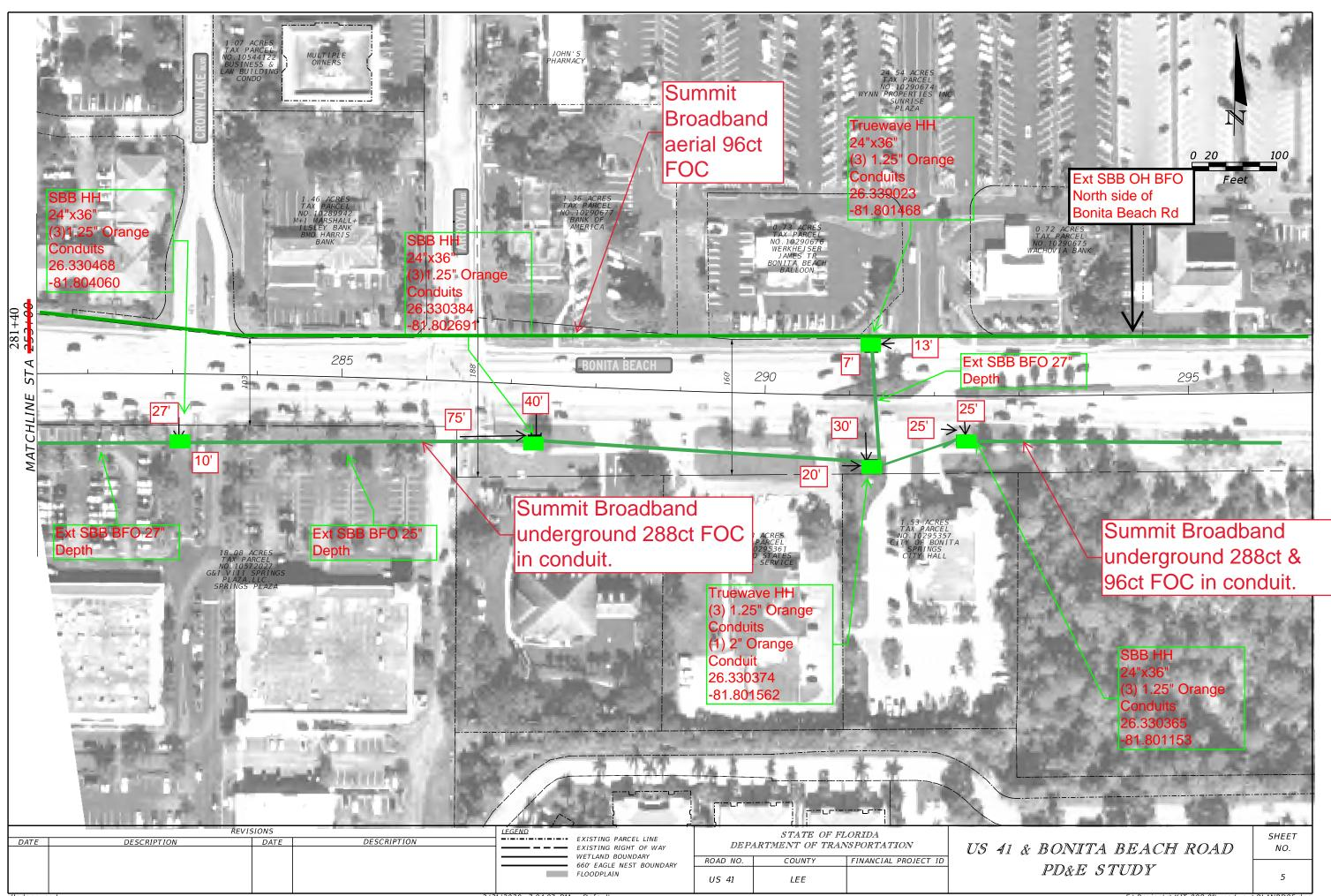
This electronic message contains information from Summit Broadband Inc. which may be confidential or privileged. The information is intended to be for the use of the individual or entity named above. If you are not the intended recipient, be aware that any disclosure, copying, distribution or use of the contents of this information is prohibited. MXI This electronic message contains information from Summit Broadband Inc. which may be confidential or privileged. The information is intended to be for the use of the use of the individual or entity named above. If you are not the contents of this information is prohibited. MXI This electronic message contains information from Summit Broadband Inc. which may be confidential or privileged. The information is intended to be for the use of the individual or entity named above. If you are not the intended recipient, be aware that any disclosure, copying, distribution or use of the contents of this information is prohibited. MXI



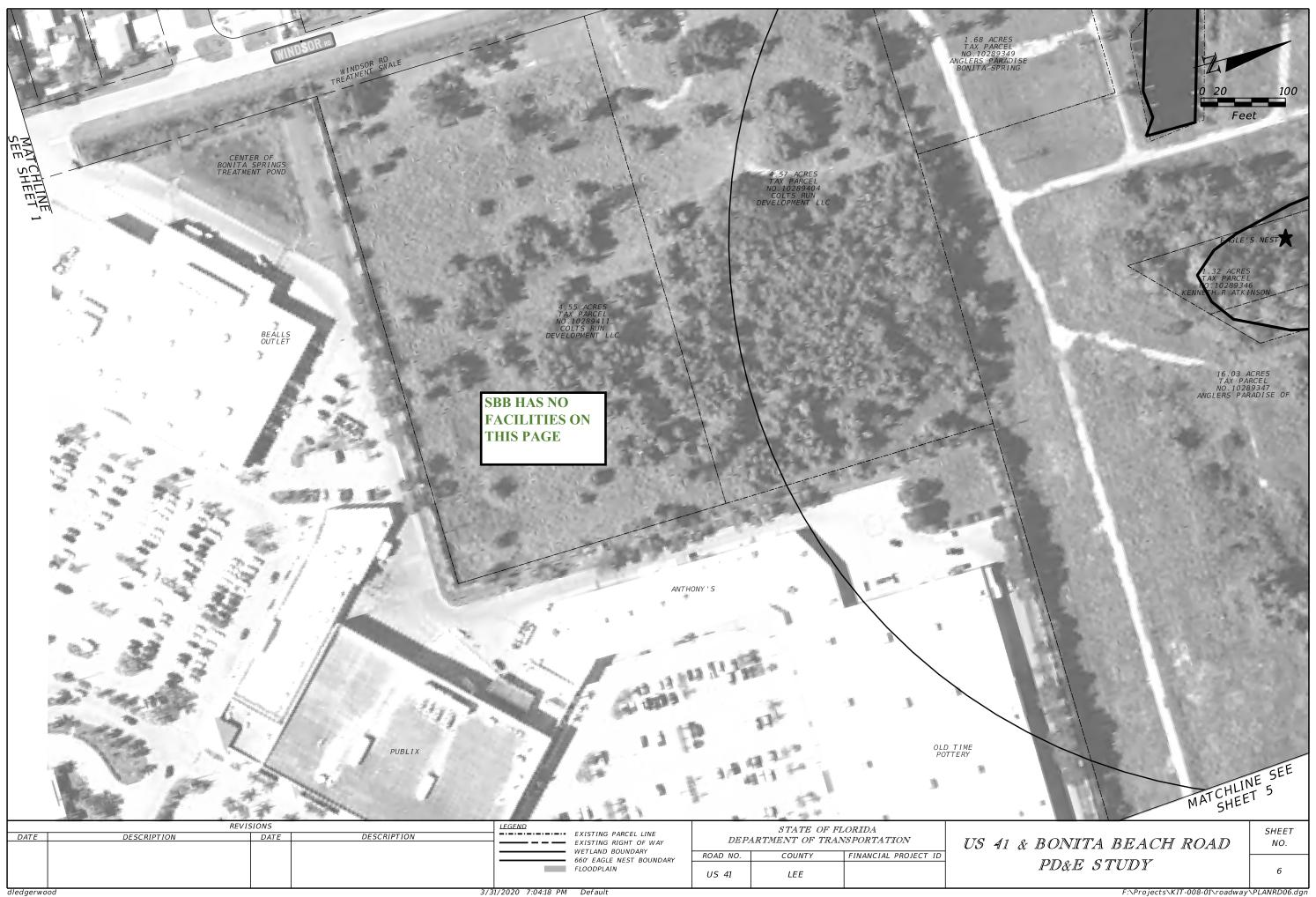








F:\Projects\KIT-008-01\roadway\PLANRD05.dgr





TECO Peoples Gas

Jessica Cruz

From:	McFarlane, Alex <amcfarlane@tecoenergy.com></amcfarlane@tecoenergy.com>
Sent:	Tuesday, October 3, 2023 1:13 PM
То:	Jessica Cruz
Subject:	RE: FPID: 444321-1 US 41 at Bonita Beach Rd PD&E Study - UTILITY RESPONSE REQUIRED
Attachments:	444321-1 US 41 at Bonita Beach Rd PDE Base Maps (002).pdf

Hey Jessica, Please see attachment. Thanks

Alex Mcfarlane Gas Design Project Manager Office: 813-275-3762 Cell: 813-557-6134



From: Smith, Ken E.
Sent: Wednesday, September 27, 2023 11:34 AM
To: McFarlane, Alex <AMcFarlane@tecoenergy.com>
Subject: FW: FPID: 444321-1 US 41 at Bonita Beach Rd PD&E Study - UTILITY RESPONSE REQUIRED

From: Jessica Cruz <<u>icruz@inwoodinc.com</u>> Sent: Wednesday, September 27, 2023 10:39 AM To: <u>francisco.azuri@lumen.com</u>; <u>relocations@lumen.com</u>; <u>matt.feeney@cityofbonitasprings.org</u>; <u>daryl.walk@cityofbonitasprings.com</u>; <u>connie.dibruno@cityofbonitasprings.org</u>; <u>xavier_medina@comcast.com</u>; <u>CENFLR-NFL_Construction@comcast.com</u>; <u>Michael.Martinez@fpl.com</u>; Mcjunkin, Chris <<u>Chris.Mcjunkin@fpl.com</u>>; <u>craig.ledbetter@flp.com</u>; <u>Junior.adams@Hotwirecommunication.com</u>; Wood, Darrin <<u>DWood@leegov.com</u>>; <u>MPadgett@leegov.com</u>; <u>JFencil@leegov.com</u>; Smith, Ken E. <<u>KESmith@tecoenergy.com</u>> **Cc**: Melonie Schwartz <<u>mschwartz@inwoodinc.com</u>> **Subject:** FPID: 444321-1 US 41 at Bonita Beach Rd PD&E Study - UTILITY RESPONSE REQUIRED

CAUTION - External Email

***** **Don't be quick to click! We're counting on you!** This email is from an external sender! Don't click links or open attachments from unknown sources. To report a suspicious email, click the Forward to Phishing button within Outlook for analysis by our cyber security team. If the button is unavailable, forward the email as an attachment to <u>phishing@tecoenergy.com</u> *****

Good morning everyone,

This contact is being done completely electronically, but if you need anything in a hard copy format or an electronic copy of the plans, please let me know.

FP ID: 444321-1-22-01 SR: US 41 County: Lee Description: US 41 at Bonita Beach Rd Intersection Improvements Study

Inwood Consulting Engineers has been selected to represent the Florida Department of Transportation in utility coordination between the Department and your agency on the above referenced project. Please address all correspondence, verbal and written to Inwood.

In an effort to better coordinate the selection of intersection alternatives and their impact on utilities, I am providing (attached) for your review the project base maps to be used to identify your existing facilities on the project.

I am requesting you to provide/prepare a rough cost estimate for relocation of your facilities (per mile basis is acceptable), indicating the impact you anticipate with your facilities. Also, please mark up and return one (1) set of maps indicating the location, size and type, etc., of your existing and proposed facilities. The mark-up should also identify all known **EASEMENTS** or other lands of ownership rights. If your company does not have any facilities within the project limits, you may respond to this email stating this fact.

In your correspondence to my office, please make reference to the FPID, county road number, and description as listed above. This information will need to be returned by **Friday, October 6, 2023**.

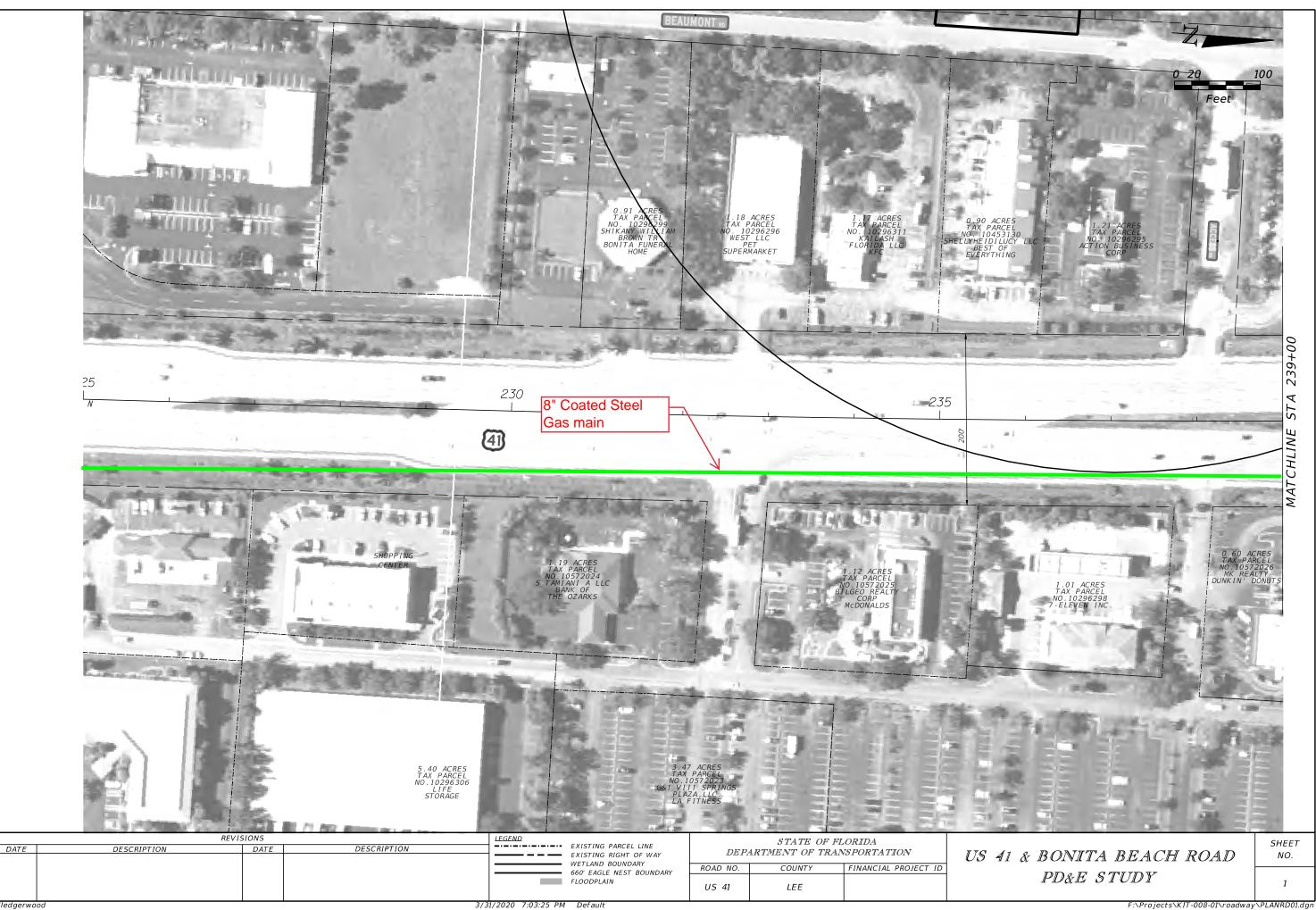
Thank you for your cooperation. The Department will make sure the information, which you have furnished, will be considered prior to establishing future corridor(s). Please feel free to contact me or Mrs. Melonie Schwartz (407-242-4981 | <u>mschwartz@inwoodinc.com</u>) should you have any questions regarding the project or need any additional information.

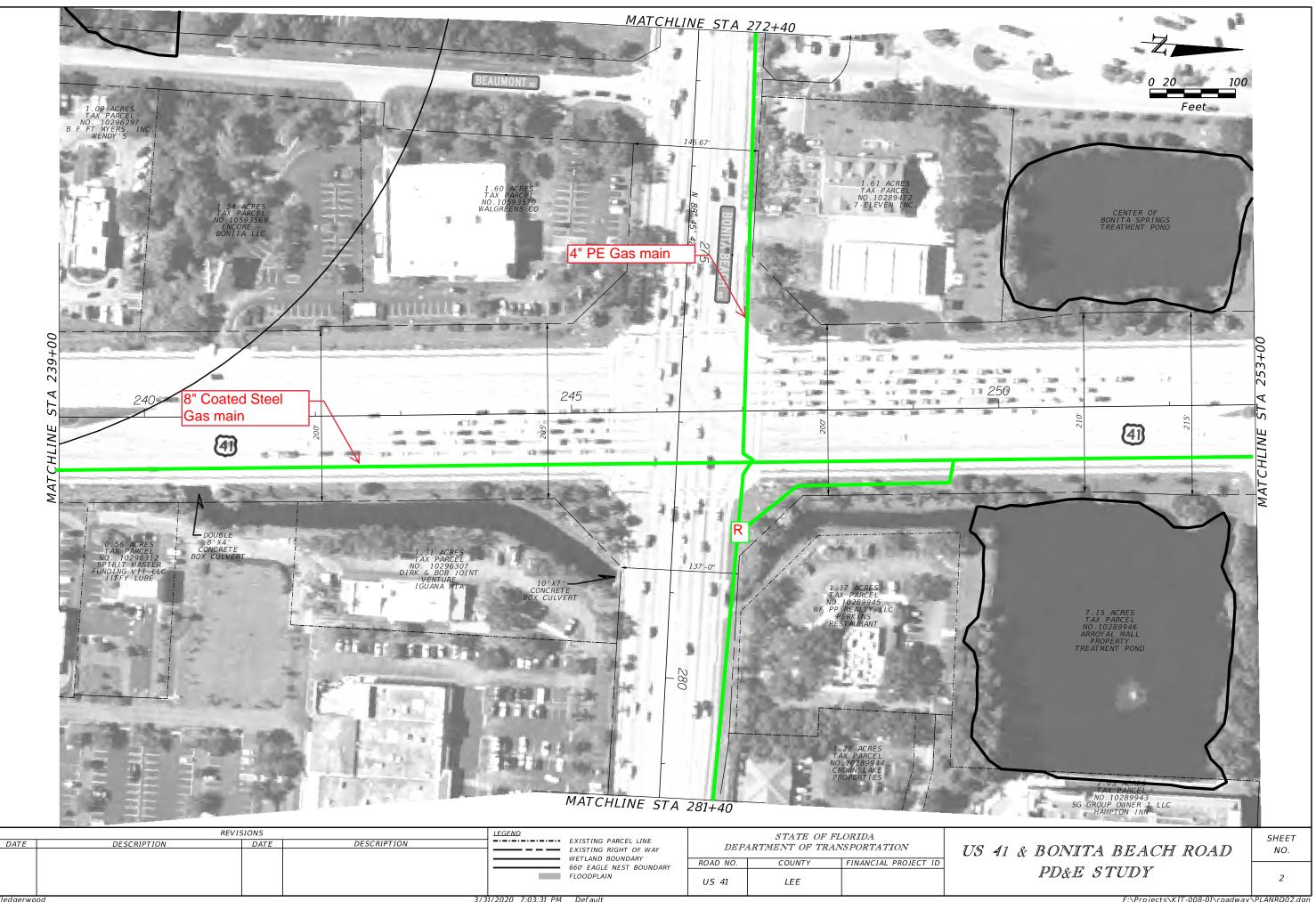
Thank you.

Jessica Cruz UTILITY COORDINATOR

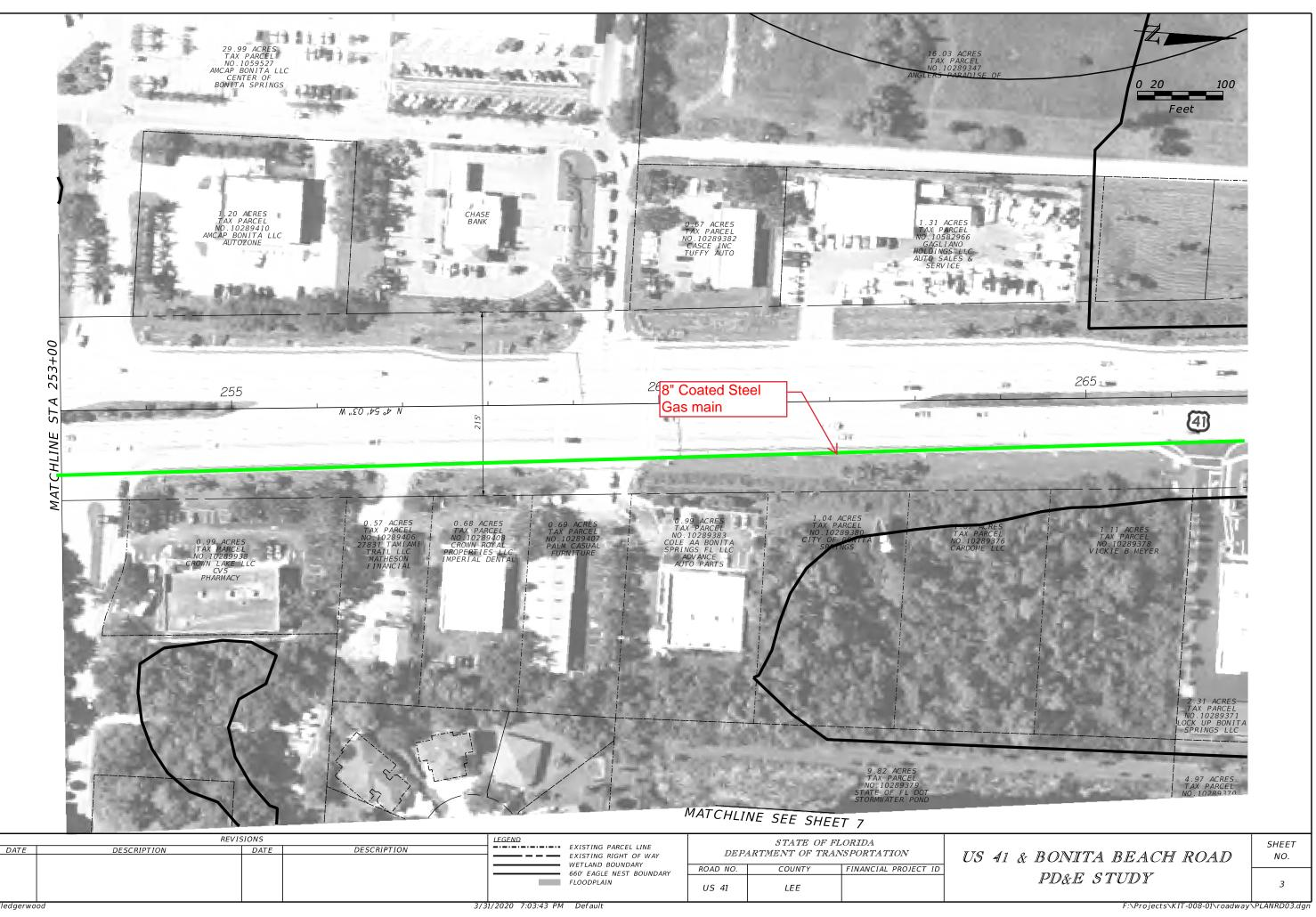
INWOOD CONSULTING ENGINEERS 3000 Dovera Dr., Suite 200, Oviedo, FL 32765 P: 407-971-8850 inwoodinc.com

NOTICE: This email is intended only for the individual(s) to whom it is addressed and may contain confidential information. If you have received this email by mistake, please notify the sender immediately, delete this email from your system and do not copy or disclose it to anyone else. Although we take precautions to protect against viruses, we advise you to take your own precautions to protect against viruses as we accept no liability for any which remain.

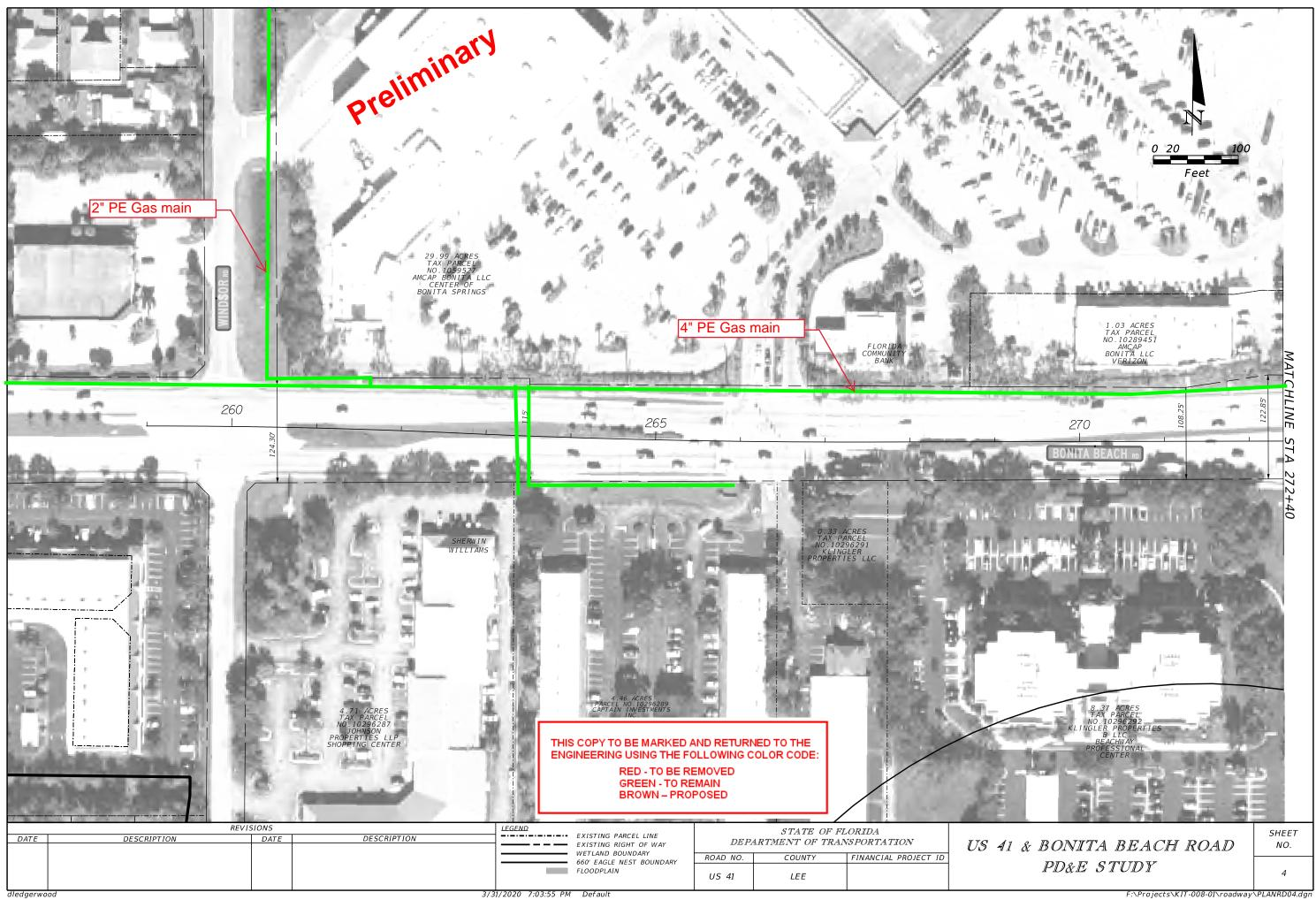




F:\Projects\KIT-008-01\roadway\PLANRD02.dgn




dledgerwood





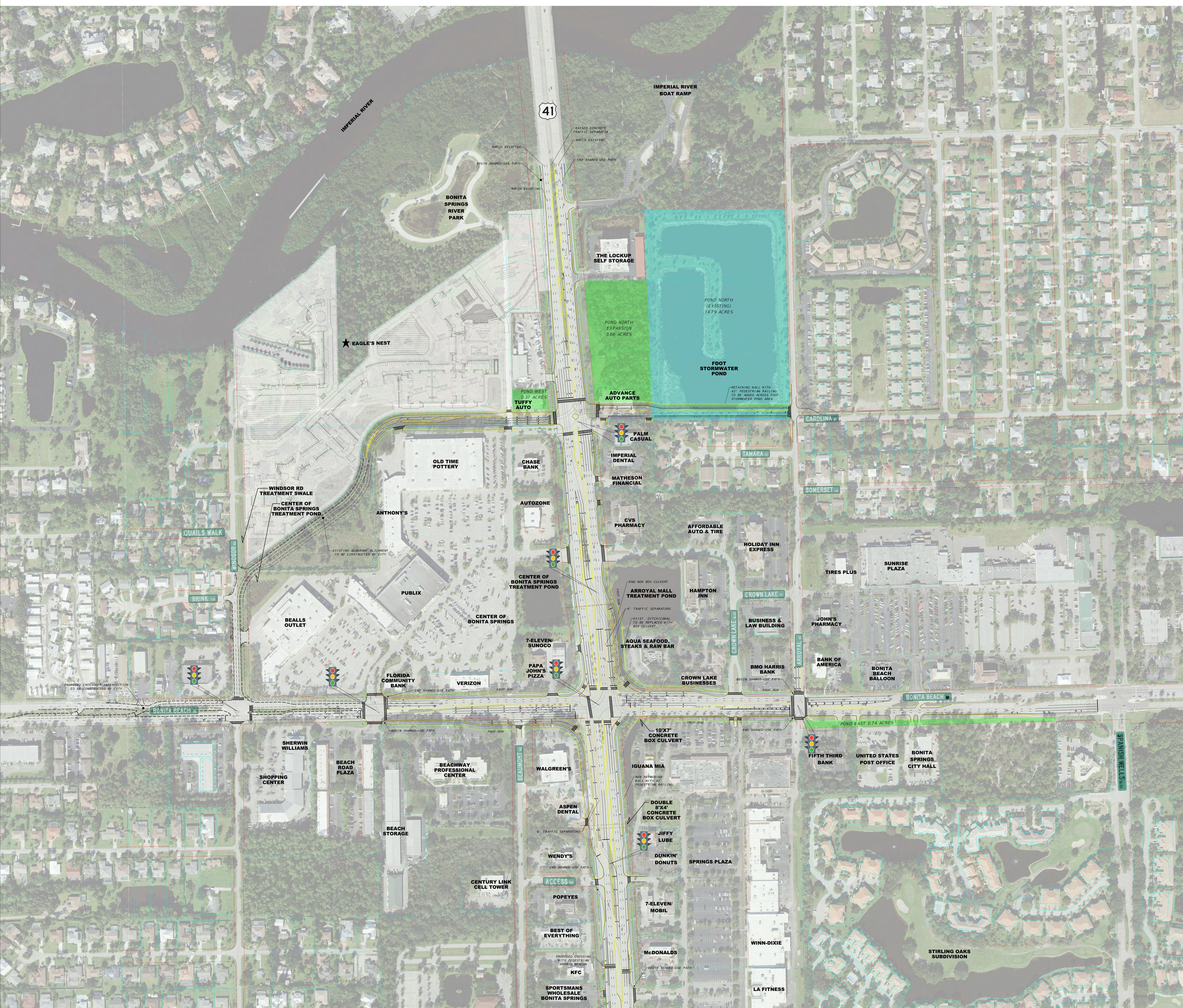
F:\Projects\KIT-008-01\roadway\PLANRD05.dgn





Appendix 3 PD&E Project Recommended Concept Plans

US 41 AT BONITA BEACH ROAD FM 444321-1-22-01 PARTIAL DISPLACED LEFT TURN ALTERNATIVE



















and the particular








41




















	LEGEND
11	

- FLOODPLAIN
- WETLAND BOUNDARY
- ——— EXISTING RIGHT OF WAY
- **EXISTING PARCEL BOUNDARY**
- **PROPOSED RIGHT OF WAY**
- **RAISED CONCRETE TRAFFIC SEPARATOR**

0 100

Feet

400

- **FRONT OF SIDEWALK**
- **BACK OF SIDEWALK**