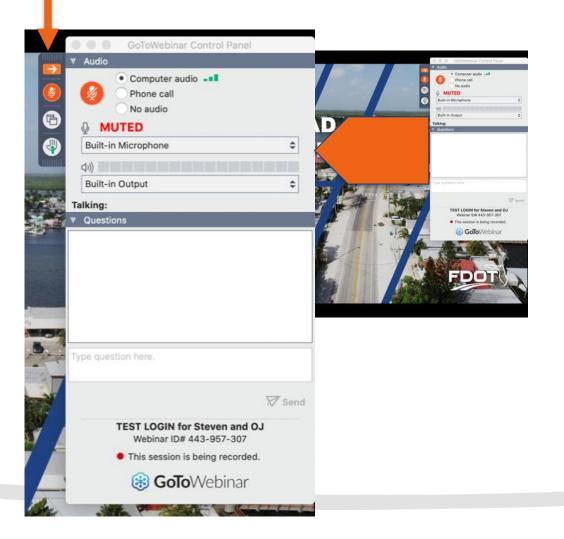



HOUSEKEEPING



Desktop control panel



Tablet control panel





PROJECT ADVISORY GROUP MEETING #1

PROJECT TEAM / INTRODUCTIONS

GOAL OF PROJECT ADVISORY GROUP (PAG)

OVERVIEW OF PROJECT

GUIDED DISCUSSION

NEXT STEPS





PROJECT TEAM



FDOT Team

- Steven Andrews, FDOT Project Manager
- Lauren Peters, FDOT Environmental Project manager
- ◆ Jennifer Marshall, District Environmental Administrator ◆ Jennifer Dorning, Public Outreach Specialist

Consultant Team

- Anthony Castellone, Consultant Project Manager
- Betsie Hiatt, Deputy Project Manager

GOAL OF PROJECT ADVISORY GROUP



PAG ROLES:

- Provide Overall Stakeholder Input into planning process, Feasibility Study
- Members have local knowledge and "pulse" on key issues
- Assist Project Team in developing project "Core Values", Project Vision
- Review and Comment on proposed, feasible concepts

PROJECT ADVISORY GROUP

- Nancy Buthman
- Carie Call
- Nancy Cote
- Matthew David
- Marta Elva Gibbons
- Michael Ilczyszyn
- Bernard Johnson
- Stephen Longest
- Leoma Lovegrove
- John Lynch
- Michael Martin

- Debbie Memoli
- Benjamin Mickluleit
- Dr. Thomas Millins
- Dan Moser
- Judd Payne
- Rob Price
- Michael Shevlin
- Michael Sweeney
- William Tidball

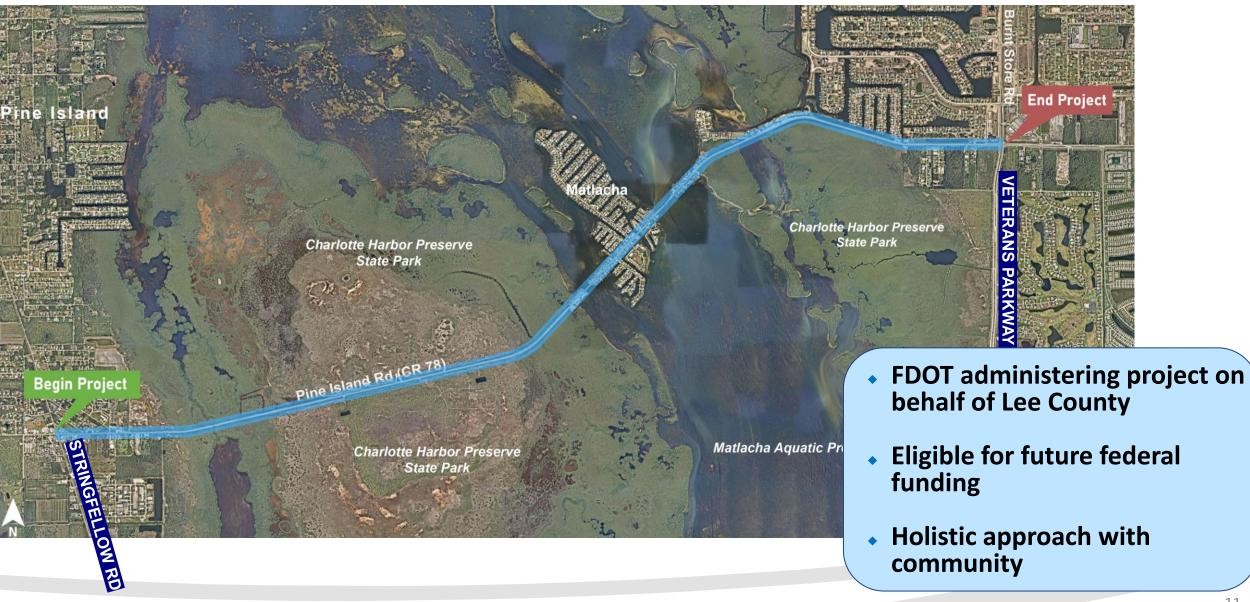
THANK YOU FOR PARTICIPATING!

POLL QUESTIONS





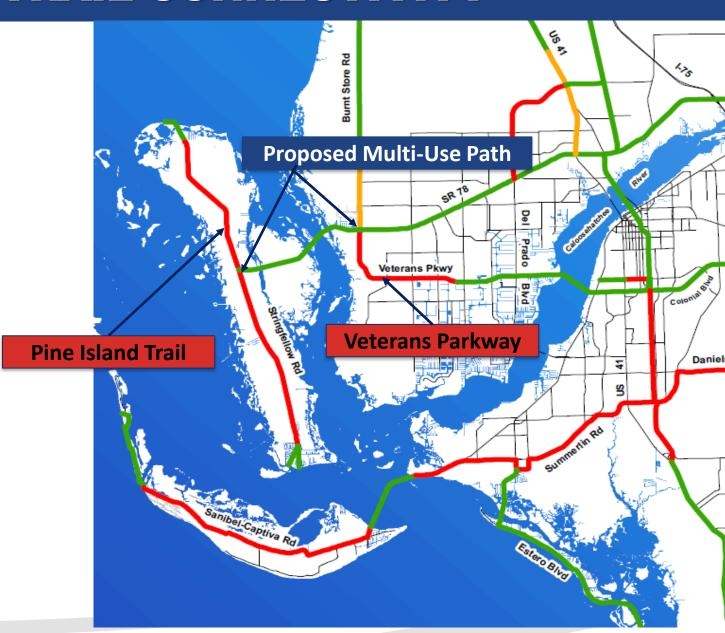
PROJECT OVERVIEW: LOCATION



PROJECT OVERVIEW: TRAIL CONNECTIVITY

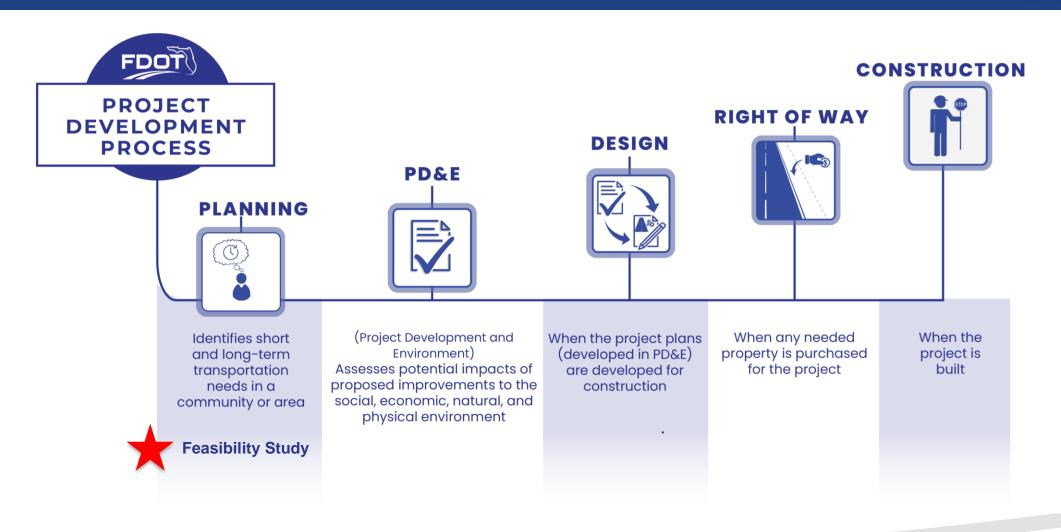
- Excerpt from Collier-Lee Bi-County Regional Transportation Network – Pathways Component
 - Adopted by Lee and Collier County MPOs March 2014
- Land Trail Opportunity 2018 FGTS
 Priority and Opportunity Land Trails

Existing Pathways
Programmed Pathways
Planned Pathways
Proposed Multi-Use Path



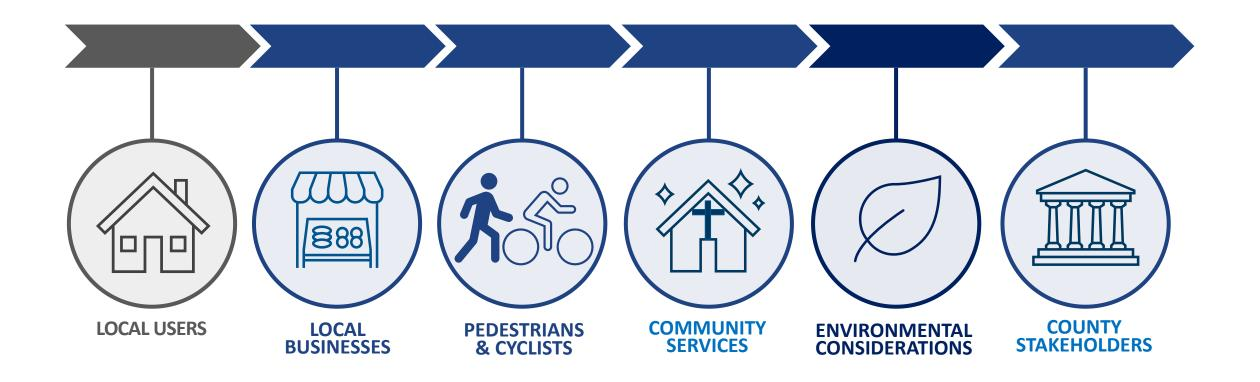
PROJECT OVERVIEW: DEVELOPMENT PROCESS





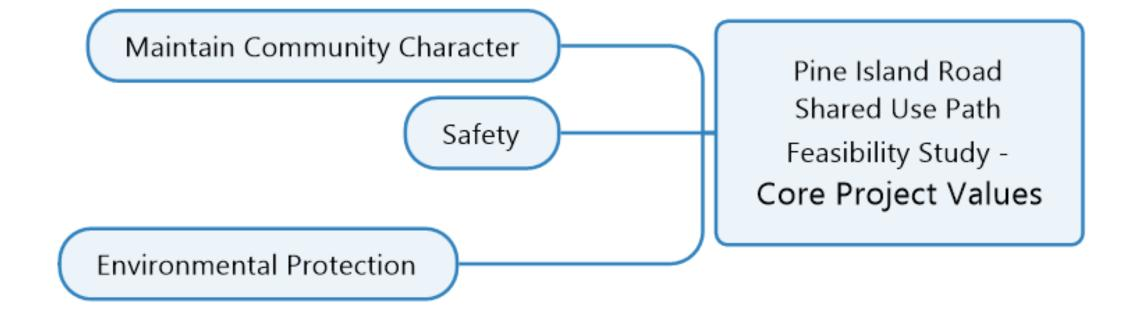


GUIDED DISCUSSION: LOCAL PERSPECTIVES



LOCAL PERSPECTIVE: RESIDENTS (EXAMPLE)







PROJECT SCHEDULE




PAG Meetings

- Meeting #1 April 26, 2021
- Meeting #2 Summer 2021
- Meeting #3 Fall 2021
- Meeting #4 TBD

Public Workshops

• Tentative late 2021



PROJECT WEBSITE





Florida Department of **TRANSPORTATION**

E-Updates | FL511 | Site Map

Search FDOT..

Home About FDOT Contact Us Maps & Data Offices Performance Projects

Pine Island Road (CR 78) Shared Use Path Feasibility Study

District Office L.K. Nandam, P.E. District One Secretary

801 N. Broadway Ave. Bartow, Florida 33830

Tel: 863-292-3368 Fax: 863-534-7265 E-Mail Us

Additional Contacts Staff Directory



Project Resources

About the Project

Documents & Publications

Email Updates

FAQs

Public Notices

Schedule

Welcome

The Florida Department of Transportation (FDOT), District One, has begun a Feasibility Study for a proposed shared use path on Pine Island Road in Lee County. This potential future path would add approximately 5 miles of pathway from Stringfellow Road, through Matlacha, to Veterans Memorial Parkway in Cape Coral. The goal of this study is to develop feasible alternatives to be evaluated in a future PD&E Phase.

The purpose of this project is to determine the feasibility of constructing a safe, viable, nonmotorized travel option for commuters and recreational users of Pine Island Road, while minimizing effects to the natural, cultural, social, and physical environment.

www.swflroads.com/pineislandroad/sharedusepath/

FDOT CONTACT INFO:

Steven Andrews

FDOT Project Manager, Environmental Management

District One

Office: 863-519-2270

Fax: 863-519-2892

steven.andrews@dot.state.fl.us

