

### Welcome



# to the... US 27 Safety Improvements Public Meeting



VISIT US AT WWW.SWFLROADS.COM/project/000004-1

Florida Department of Transportation
Polk County
April 30, 2024
5 p.m. to 7 p.m.



#### Project Need

Why are we doing this project?

FDOT held a public meeting on September 22, 2022. The concepts presented tonight are based on the areas identified and the feedback received from the public and local residents at that public meeting. The overall goal is to improve intersection safety and reduce the risk of crashes.

The project includes access changes along US 27 at:

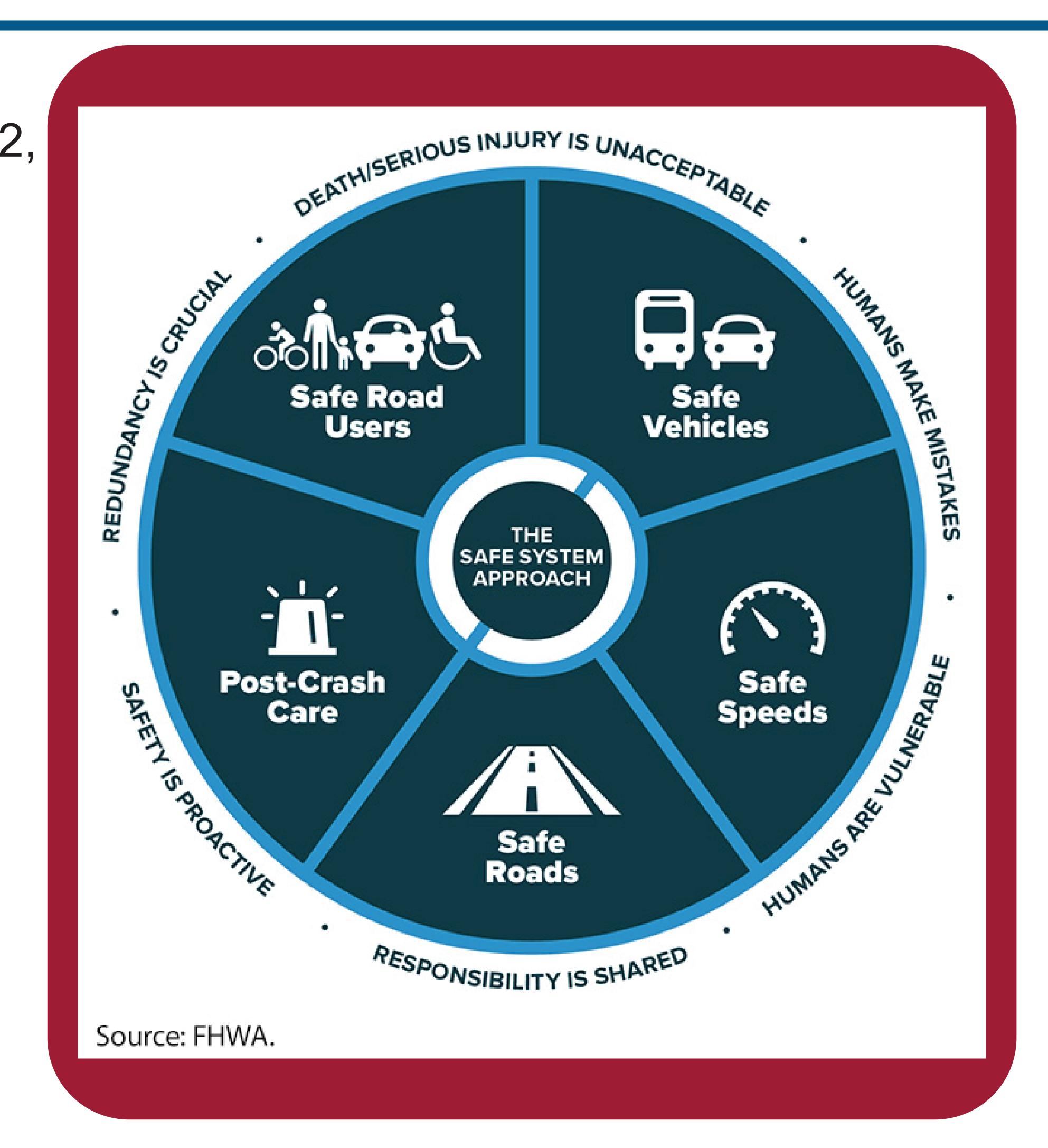
George Street

Charles Street

Sunshine Drive

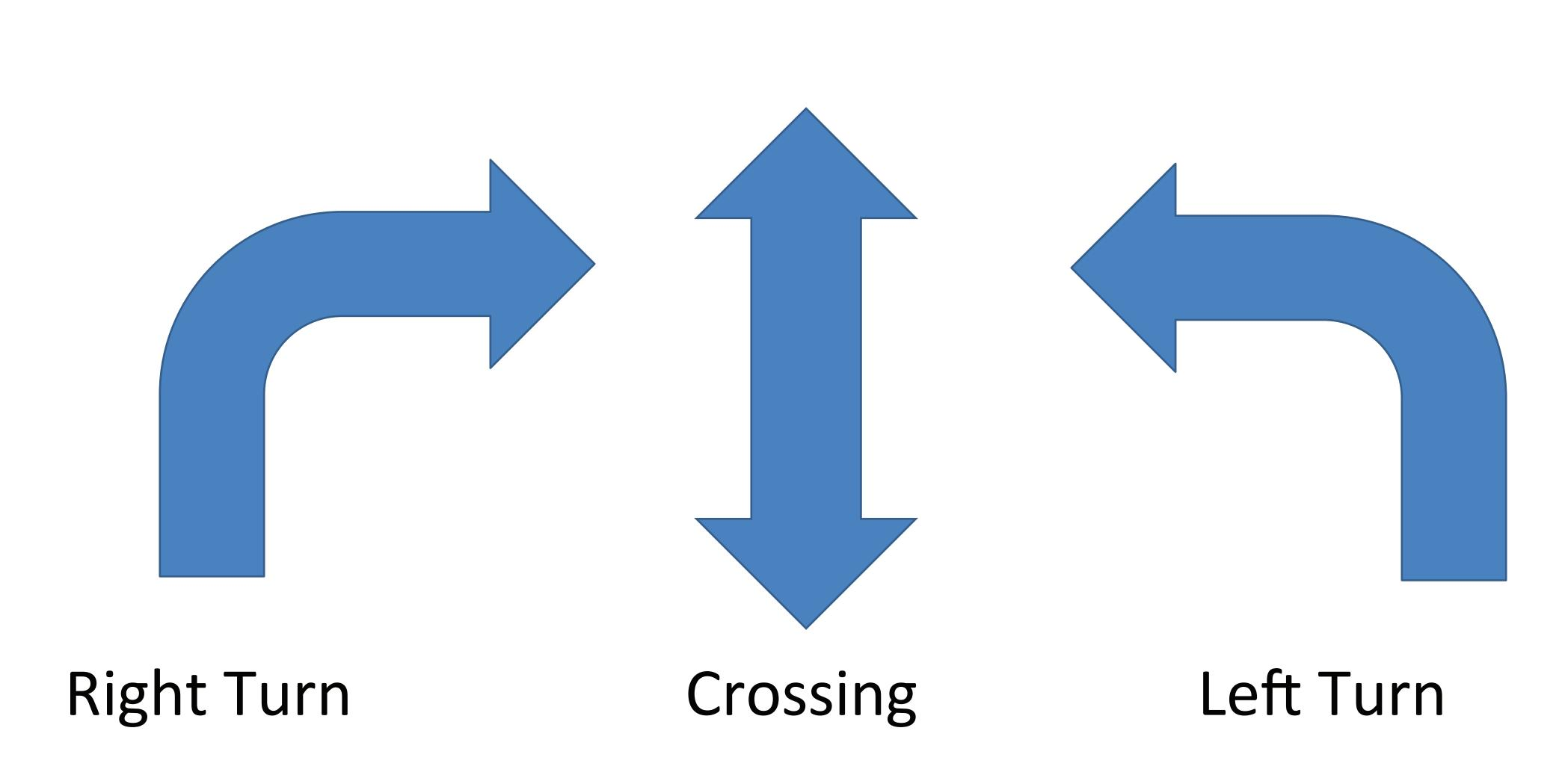
Jackson Street

1st Avenue North





#### Intersection & Median Safety Concerns



30% of all traffic fatalities occur from intersection-related crashes

Misjudgment of gap or other's speed

Distracted or Inattention

Right of Way Confusion

Increased
Traffic
Congestion

Line of Sight or Obstructed View

Illegal Maneuver

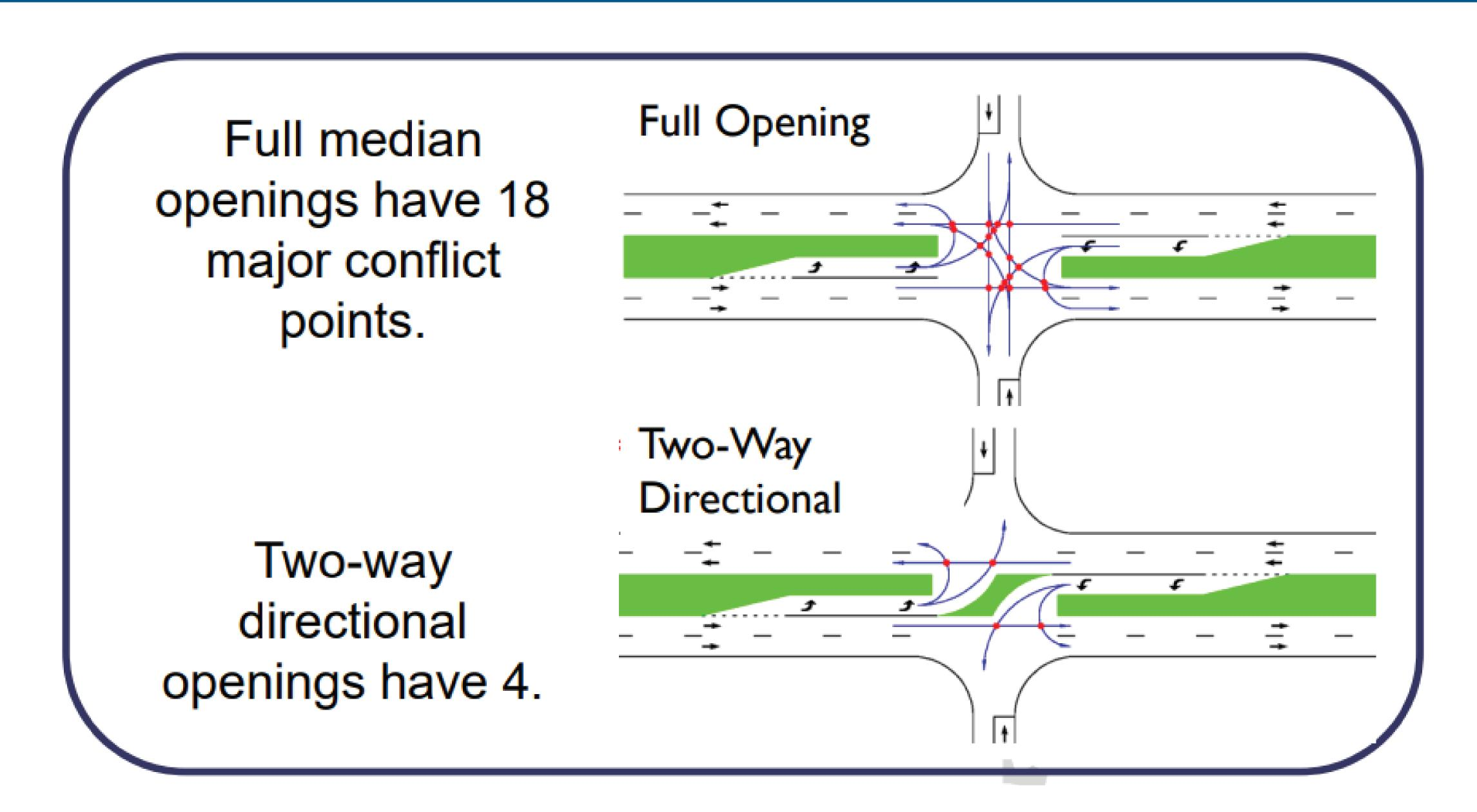


#### Median Openings & Conflict Points

Conflict Points: areas
where paths legally cross
within an intersection

Reducing the number of conflict points increases safety

Changing crash types increases safety



Restricting the number of conflict points reduces fatal and injury crashes by 54%



#### **US 27 at George Street and Charles Street**

Modify median to allow only northbound and southbound left turns





#### US 27 at Sunshine Drive

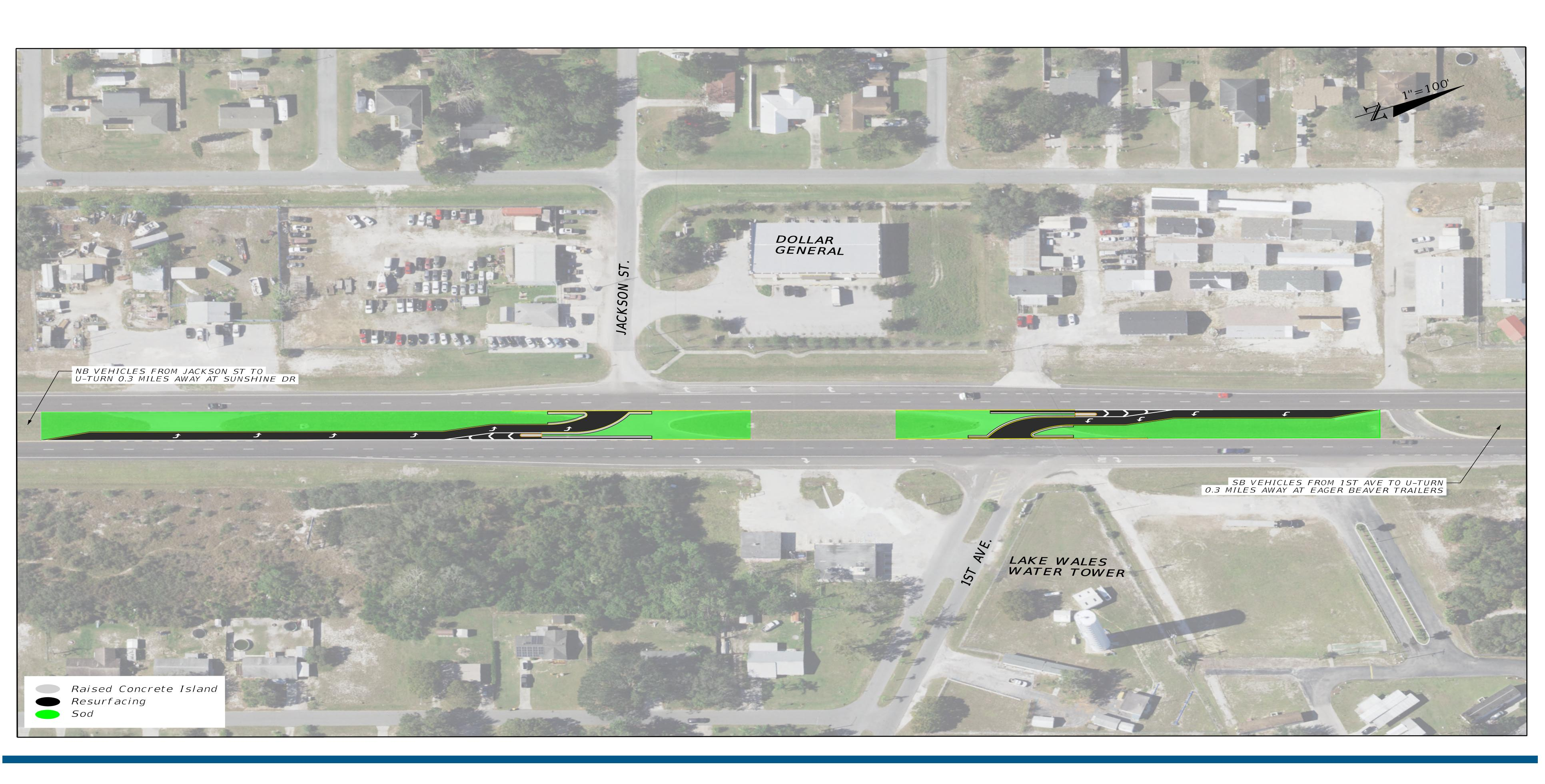
#### Modify median to allow only southbound left turns





#### US 27 at Jackson Street and 1st Avenue North


Modify median to allow only northbound and southbound left turns





### Why Not A Signal?

- Signals need to be warranted
- •All locations were studied and warrants were not met
- •A signal would increase delay on US 27
- •Signals increase crashes
  - oHigh speed rear end
  - •Red light running






#### Schedule and Cost

- Final Design: To be determined (anticipated 2027)
- Construction: To be determined (anticipated 2029)
   The estimated construction cost is \$1M

#### Notes:

- Temporary delineators may be installed during 2024 at all locations
- Crash data 2021 and beyond has yet to be location verified by FDOT Central Office





#### How to Comment

### Submit your comment by May 9, 2024:

Turning in your comment form a the in-person event **OR** 

Mailing your comment form to:

Amara DeCicco,

Florida Department of Transportation, 801 N.

Broadway Ave.,

Bartow, FL 33830

OR

Emailing your comment to Amara.DeCicco@dot.state.fl.us

OR

Through the project webpage www.swflroads.com/project/000004-1

FDOT	US 27 Access Management Safety Improvements	
	Polk Co	unty
	COMMENT FORM	
lame:		
Address:		
hone:	Email:	
Comments:		
Please return this form	m to a project team member at this hearing or you may mail or email it, to the addr below.	ess
	Florida Department of Transportation	
	District One Amara DeCicco	
	801 N. Broadway Avenue Bartow, FL 33831	
Note: All comm	ments are part of the hearing record and are available for any public records requests.	



#### Project Area Map

