

Sanibel Causeway Restoration Update

March 14, 2023



Timeline



9.28.22



10.5.22

Emergency Repairs and Design-Build commenced 10.19.22

Emergency Repairs Completed

Summer 2023

Construction Begins Late 2023

Anticipated Roadway Completion

 \mathbf{O}



Lee County Approval – February 2023

In February (last month), Lee County Board of County Commissioners approved proposed resiliency measures and recreational amenities for the Sanibel Causeway.

Recreational Amenities previously designed (Feb 2022)

- bike lane (on Causeway islands only)
- turn lanes
- designated parking
- other recreational improvements

Roadway improvements are included in these concept plans.



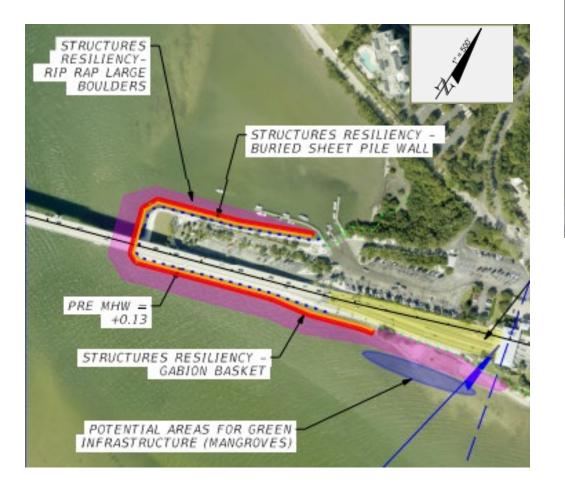


Causeway Conceptual Design

For the permanent repairs:

- 2 -foot raised roadway
- Bike lanes on causeway islands
- Structures resiliency (gabion baskets, rip/rap large boulders, sheet pile wall)
- Seagrass/encouraging mangrove growth






LEGEND

- BASE RESTORATION LIMITS (WITH 2-FT PROFILE RAISE)
- LEE COUNTY- IMPROVEMENTS (INCLUDES BIKE WAY WIDENING)
- STRUCTURES RESILIENCY- BURIED SHEET PILE WALL
- STRUCTURES RESILIENCY- RIP RAP LARGE BOULDERS
- STRUCTURES RESILIANCY- GABION BASKETS
- POTENTIAL AREAS FOR GREEN INFRASTRUCTURE (MANGROVES)
- PRE MHW (MEAN HIGH WATER)
- POST MHW (MEAN HIGH WATER)



On the Causeway, Rip Rap will reach top of sea wall for added resiliency and to visually shield sheet pile.

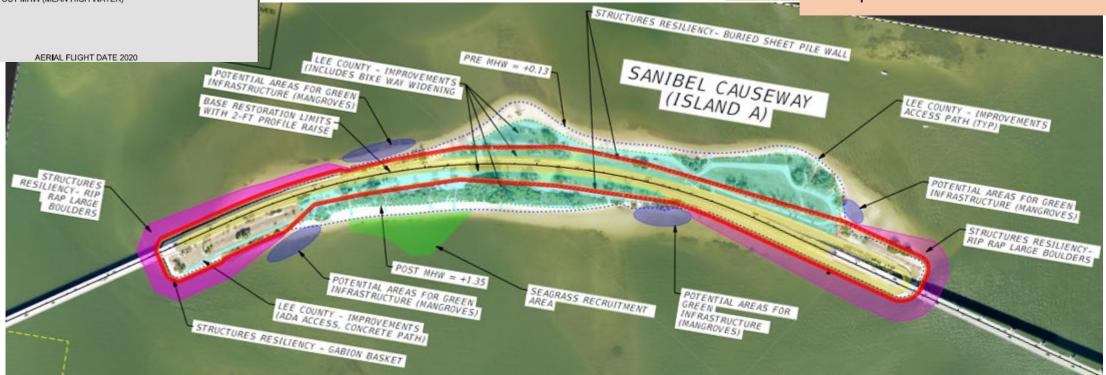
Concept Plans – Boat Ramp Area



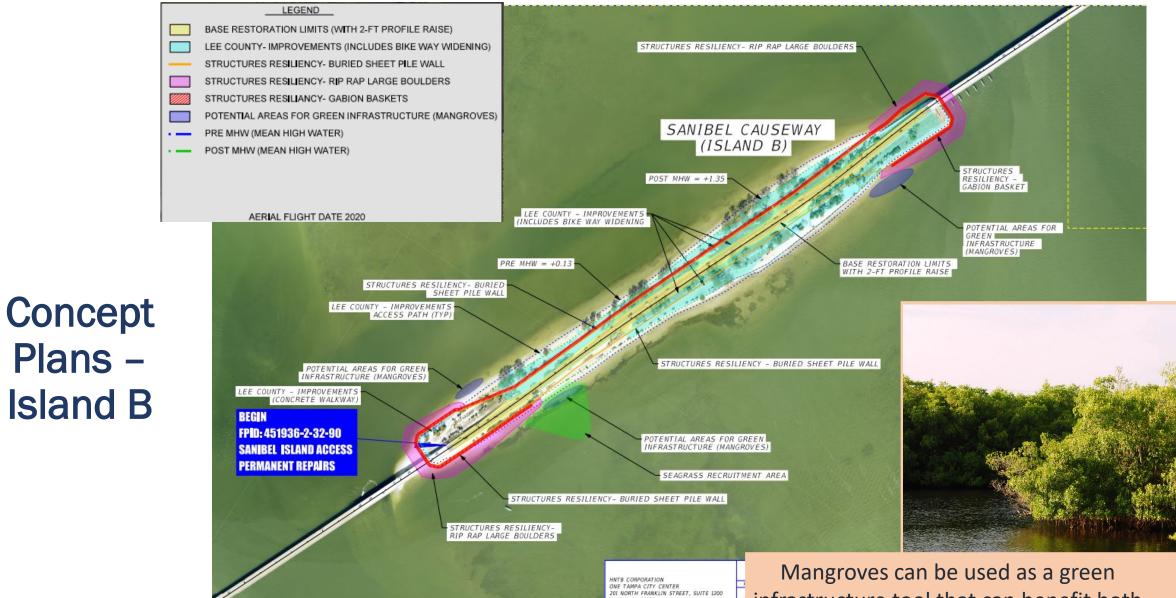
On the Causeway, baskets will have material on both sides with sand or asphalt over the top so they are visually shielded.



Example of Red Area – Gabion Baskets



Concept Plans – Island A



TAMPA, FL 33602

Plans -**Island B**

> infrastructure tool that can benefit both wall structure and the natural habitat


Current Activities

Construction – currently under emergency permit

- Crews continue work to 'armor' the bridge
- Sheet pile installation
- Armor stone installation

Design (Permanent Repairs)


- Permit plans and application submitted
- Detailed design meetings
- Coordinating with local landscape architects and coastal engineers





- \$285 M FHWA is scheduled to reimburse \$239 M
- \$46.1 by Lee County
 - \$5.6 M by Lee County for Recreational Amenities

* High-level cost estimate prepared following the assessment of all damage.






Photos

- Before vs After the Storm





Pre-Storm



Post Storm



Punta Rassa Boat Ramp





Pre-Storm

Post Storm

Island A





Pre-Storm



Post Storm

Pre-Storm

Post Storm






Sanibel Causeway

Island B



Photos


- October 19, 2022 vs. March 8, 2023



Punta Rassa/Toll Booth Area October 19, 2022

FD






Punta Rassa/Toll Booth Area March 8, 2023

Toll booth



Span A/Toll Booth Area, March 8, 2023



Punta Rassa Boat Ramp Area

 Moving rock material from boat ramp area to barges for distribution along the project





Island A October 19, 2022








Island A March 8, 2023

 Moving metal wall sheet material from trucks to barges for distribution to final placement





FDOT

 Material is being stored and distributed

Island A March 8, 2023



www.SWFLRoads.com/SanibelCauseway