

Sanibel Causeway RESTORATION


CITY OF SANIBEL JANUARY 16, 2024




THE BEGINNING

► October 2022











PROGRESS

Temporary Roadway

the Denne

Bridge Approach Slab Construction



Several New Resiliency Features

- Several layers of protective sheet pile walls
 each with a protective concrete cap
 - ▶ Island walls protect the causeway islands roadway completed
 - Sea walls protect the bridge approaches ongoing
 - Retaining walls protect the sides of the bridges ongoing
 - ▶ King pile protect the area near the approach slabs completed
- Marine mattresses absorb wave energy
- Armor stone protects bridge abutments
- ▶ Road surface 2' higher
- Drainage system adjacent to road



Island Walls – On Island Sheet Pile Installation



Cranes Placing King Pile – Provide wall structure



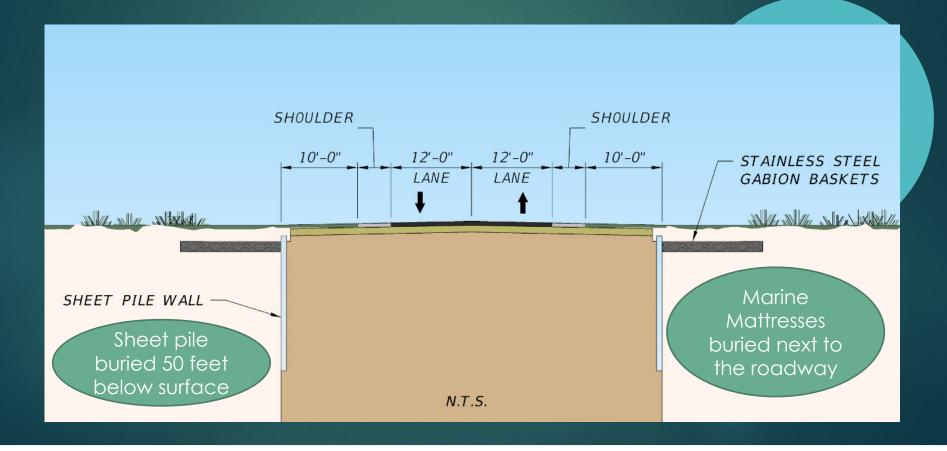


Installation of Marine Mattresses

- ► Fully buried
- ► Fastened to retaining walls
- Absorb wave energy

Permanent Repairs – Roadway

Typical location of sheet pile and marine mattresses




Substantial Roadway Completion – Dec. 22, 2023

- Two, 12-foot lanes through majority of Causeway
- ► Shoulders
- Smoother driving surface
- ► Fewer traffic shifts
- Minimal impacts to traffic



WHAT'S LEFT TO DO?



Armor Stone

- Protects the bridge abutments
- ► Will continue into 2025

Earthwork/ Grading


- Shape embankments
- Fine grade to set causeway islands back to pre-storm configuration
- Prepare for placement of marine mattresses






Placement of Sod

WHAT TO EXPECT

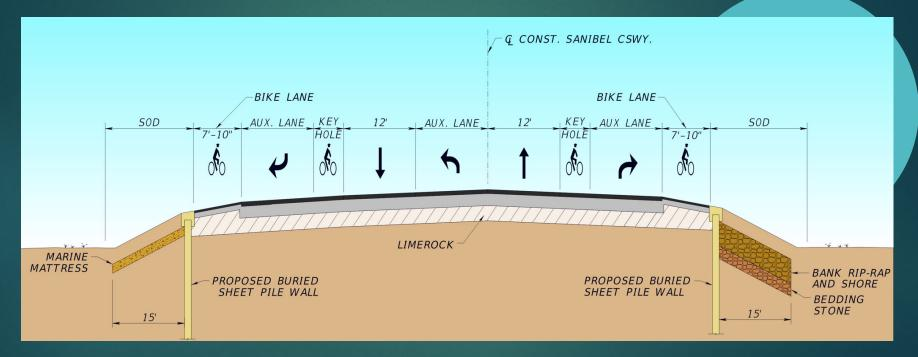




In the Work Zone

- Construction vehicles throughout life of project
- No extended stops are permitted
- No anticipated flagging during peak hours
- Crews will be utilizing area behind barrels as much as possible

Permanent Repairs – Island Roadway Design



19


Preliminary - Subject to change



On McGregor Boulevard

- Installation of marine mattresses for erosion control
- One lane continues from toll plaza until Port Comfort Road
- ► No access to shoulder

Restoration of Punta Rassa Boat Ramp






22

Restoration of Causeway Islands Park (Lee County)

Timeline

- Armoring (bridge protection) estimated completion – early 2025
- Causeway islands recreation areas restoration – estimated completion – mid 2027



QUESTIONS?



Jennifer Dorning Sanibel Causeway Community Liaison

Jennifer.Dorning@dot.state.fl.us 239-338-7723



Hurricane Ian Sanibel Island Access

from Sextant Drive to Port Comfort Road www.swflroads.com/SanibelCauseway

PUBLIC ACCESS TO THE CAUSEWAY ISLANDS IS PROHIBITED DURING CONSTRUCTION

<u>www.swflroads.com/SanibelCauseway</u>